
MARLBORO COUNTY TIERED ENVIRONMENTAL BROAD REVIEW for the HURRICANE FLORENCE SINGLE-FAMILY HOUSING



March 2021

PROGRAM

SOUTH CAROLINA DISASTER RECOVERY OFFICE a division of the OFFICE OF RESILIENCE



NEPA Compliance Document

An environmental review is the process of reviewing a project and its potential environmental impacts to determine whether it complies with the National Environmental Policy Act (NEPA) and related laws and authorities. All HUD-assisted projects are required to undergo an environmental review to evaluate environmental impacts. The analysis includes both how the project can affect the environment and how the environment can affect the project, site, and end users.

Under HUD regulation 24 CFR 58.4, the South Carolina Disaster Recovery Office (SCDRO) has assumed HUD's environmental review responsibilities. The environmental review procedures for entities assuming HUD's environmental responsibilities implementing regulations are contained in 24 CFR 58. This Tiered Environmental Broad Review contains a Broad Review, written strategy, and site-specific review which will be used to determine environmental conditions at each project site. All relevant parts of the Environmental Review Record (ERR) will be completed before committing funds to any one project site (24 CFR 58.22).

For any questions or concerns related to this project or the environmental review, please contact:

Eric Fosmire, Legal Director
South Carolina Disaster Recovery Office
632 Rosewood Drive, Columbia, SC 29201
or by email at eric.fosmire@admin.sc.gov

"one team, one mission"

Contro	enis	
NEP	A Compliance Document	ii
Cha	nge Log for Tiered Environmental Review	iv
Dele	egation of Authority	v
Tiered	Environmental Review	1
Env	ironmental Review Record Classification and Tiering Plan	1
Tier	I: EA Determinations and Compliance Findings	2
Det	ermination	47
Req	uest for Release of Funds	48
Aut	horization to Use Grant Funds:	71
Site Sp	pecific Environmental Review Strategy	73
A.	Airport Hazards	74
В.	Coastal Barrier Resources	83
C.	Floodplain Management and Flood Insurance	89
D.	Clean Air	126
E.	Coastal Zone Management	138
F.	Contamination and Toxic Substances	150
G.	Endangered Species	159
H.	Explosive and Flammable Hazards	174
I.	Farmland Protection	177
J.	Historic Preservation	187
K.	Noise Abatement and Control	264
L.	Sole Source Aquifers	265
M.	Wetlands and Surface Waters Protection	267
N.	Wild and Scenic Rivers	281
Ο.	Environmental Justice	294
Tier	II Site Specific Environmental Review Checklist	300

Change Log for Tiered Environmental Review

Date	Tier I Section	Summary
3/30/2021	Request for Release of Funds	Inserted signed RROF Certification package as
		submitted to HUD on 3/19/2021.
4/5/2021	Authorization to Use Grant Funds	Inserted signed cover letter and AUGF from HUD
		dated 4/6/2021.
4/5/2021	Tier II Site Specific Environmental Review	Inserted the template Tier II Site Specific
	Checklist	Environmental Review Checklist.
4/5/2021	Site Specific Environmental Review Strategy:	Inserted Final Floodplain Notice affidavits and text.
	Floodplain Management and Flood Insurance	
4/5/2021	Tier I: EA Determinations	Adjusted text to account for response on 3/3/2021
		from Coastal Zone consistency Section.
4/5/2021	Compliance Findings and	Adjusted text to account for response on 3/3/2021
	Site Specific Environmental Review Strategy:	from Coastal Zone Consistency Section.
	Coastal Zone Management	Added 3/3/2021 e-mail from Coastal Zone
		Consistency Section.

Delegation of Authority



HENRY McMaster GOVERNOR

To: All Interested U.S. Dept. of Housing and Urban Development (HUD) Parties:

From: Governor Henry Dargan McMaster

Re: Delegation of Environmental Certifying Officer Authority for HUD Community Development Block Grant – Disaster Recovery (CDBG-DR), HUD Community Development Block Grant - Mitigation (CDBG-MIT), and other HUD Disaster Recovery

Environmental Documents

Date: 7 January 2021

Benjamin I Duncan, II, Program Management Director of the South Carolina Disaster Recovery Office (SCDRO) of the South Carolina Office of Resilience, is designated as the Environmental Certifying Officer for South Carolina's CDBG-DR, CDBG-MIT, and any other HUD disaster recovery program. In addition, due to the volume of the environmental documents that require a signature by the Certifying Officer for the State of South Carolina's CDBG-DR, CDBG-MIT, or other HUD disaster recovery programs, I also designate Eric G. Fosmire, SCDRO Legal Director, as a second certifying officer. Director Duncan and Mr. Fosmire may sign any environmental review record associated with HUD CDBG-DR grant numbers B-16-DH-45-0001, B-19-DV-45-001, B-19-DV-45-002, and HUD CDBG-MIT grant number B-18-DP-06-0002. Director Duncan and Mr. Fosmire may also serve as Certifying Officers for environmental review records for any future HUD CDBG-DR, CDBG-MIT, or other HUD disaster recovery grants the State of South Carolina may receive. Mr. Fosmire will represent the responsible entity and will be subject to the jurisdiction of the Federal courts as specified in 24 C.F.R Part 58, Section 58.13.

Responsible Entity, Representative's Information/Certification:

Responsible Entity, representative's name, title, and organization (printed or typed):

Hon. Henry Dargan McMaster, Governor, South Carolina

Signature

Date

STATE HOUSE * 1100 GERVAIS STREET * COLUMBIA, SOUTH CAROLINA 29201 * TELEPHONE: 803-734-2100

Tiered Environmental Review

Environmental Review Record Classification and Tiering Plan

SCDRO is the Responsible Entity (RE) for the required environmental review as indicated in 24 CFR 58, "Environmental Review Procedures for Entities Assuming HUD Environmental Responsibilities," and will oversee the completion of environmental compliance reviews of each individual proposed project in accordance with HUD regulations and guidance.

In consultation with HUD, SCDRO has classified the Hurricane Florence Single-Family Housing Program's activities as requiring an Environmental Assessment (24 CFR 58.36(e)) subject to laws and authorities at 24 CFR 58.5, 24 CFR 58.6, and NEPA analysis. This Environmental Review Record (ERR) is tiered in accordance with HUD regulations at 24 CFR 58.15. The tiered approach allows environmental review and analysis to be streamlined by evaluating impacts of functionally and geographically aggregated activities for the proposed action area at a broad, or County-wide, level. In general, the Environmental Broad Review defines a Program's action area, describes the proposed activities, and helps identify potential environmental effects of these activities as defined by NEPA compliance factors, Executive Orders, HUD environmental standards, and to identify County-wide issues of concern.

In accordance with required regulatory compliance factors, this Broad Review outlines key characteristics relative to the proposed single family home repair / rehabilitation of stick-built and manufactured housing units, reconstruction of stick-built homes, replacement of manufactured homes, and strategic buyout activities proposed in the Housing Program. It also identifies and eliminates the unnecessary and repetitive evaluation of compliance factors that will not occur at the site-specific project level due to their absence County-wide, or because the program parameters include systematic general conditions that adequately address them.

Since individual project locations have not yet been identified at this level of review, all potential environmental effects at the site-specific level cannot be evaluated. Nonetheless, the broad analysis can generally describe the environmental conditions and factors that must be considered during execution of a Program. Where compliance cannot be determined, the broad-level review must define a protocol for how compliance will be achieved at the site-specific level. This protocol should not merely state that the factor will be addressed in the site-specific review; rather, the Broad Review must define a strategy including procedures to be followed to determine compliance, mitigate impacts where possible, and dismiss sites that cannot be made compliant.

When the exact location of an individual project is identified, a site-specific review will be completed prior to committing HUD CDBG-DR funds to the project. The site-specific review will concentrate on the issues that were not resolved in the broad-level review as described in the HUD Tiered Environmental Review guidance. Using the protocols established at the broad level review, the site-specific review will determine and document the project's adherence to all established protocols and remaining requirements and dismiss projects that cannot be made compliant. Site-specific reviews may also include direct field observation and coordination with resource agencies as necessary to determine compliance. If there are no impacts will be effectively mitigated through site-specific project conditions, then that project will proceed without further notice to the public.

Tier I: EA Determinations and Compliance Findings

Environmental Assessment Determinations and Compliance Findings for HUD-assisted Projects 24 CFR Part 58

Project Information

Project Name: Hurricane Florence Single-Family Housing Program

Responsible Entity: The South Carolina Office of Resilience, Disaster Recover Office (SCDRO)

Grant Recipient (if different than Responsible Entity): State of South Carolina

State/Local Identifier: B-19-DV-45-0001, B-19-DV-45-0002

Preparer: Karyn Desselle, HORNE, LLP

Certifying Officer Name and Title: Eric Fosmire, Legal Director, SCDRO

Consultant (if applicable): HORNE, LLP

Direct Comments to: Eric Fosmire, Legal Director

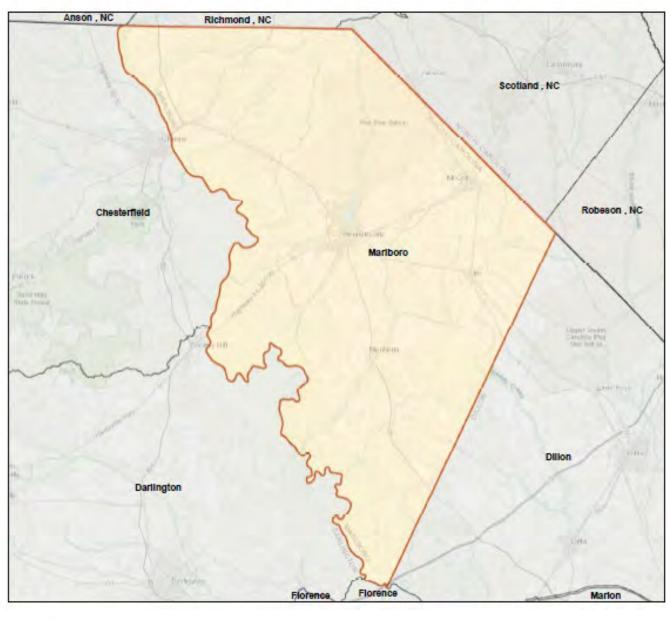
632 Rosewood Drive Columbia, SC 29201

Eric.Fosmire@admin.sc.gov

Project Location

The geographic scope for the Hurricane Florence Single-Family Housing activities described herein, is the jurisdictional area of Marlboro County, South Carolina. Located in northeastern South Carolina, Marlboro County is bordered by North Carolina to the north, Chesterfield and Darlington Counties to the west, Florence County to the south, and North Carolina and Dillon County to the east (see County Overview Map below). According to the United States Census Bureau, American Community Survey (ACS) 2013-2017, Marlboro County is home to an estimated 27,505 residents. Marlboro County has a total area of 485.46 square miles (1,257 km2), of which 479.87 square miles (1,243 km2) is land and 5.59 square miles (14.5 km2) (1.2%) is water.

County Overview - Marlboro County Hurricane Florence Single-Family Housing Program





Sources: County boundaries obtained from US Census Bureau. ESRI Imagery Basemap service.

Description of the Proposed Project [24 CFR 50.12 & 58.32; 40 CFR 1508.25]

The Program will assist owners of single-family properties in the eight (8) disaster declared counties: Chesterfield, Darlington, Dillon, Florence, Georgetown, Horry, Marlboro and Marion. While the program strives to fund as many eligible projects as funding will allow, current estimates indicate that the program will fund approximately 500 single-family repair / replacement / reconstruction projects, 15 rental repair projects and 50 homeowner buyouts across all eight (8) counties.

The State's Action Plan has outlined the following as eligible housing program activities:

- 1. Repair/Rehabilitation of existing single-family housing (stick-built or manufactured)
- 2. Replacement of damaged Manufactured Housing Units (MHUs) deemed unrepairable
- 3. Reconstruction of stick-built single-family homes deemed unrepairable
- 4. Limited Relocation Assistance (to be considered on a case-by-case basis)
- 5. Repair of stick-built single-family (1-4 unit) rental properties
- 6. Acquisition/Buyout and conversion to green space

During the execution of these activities, as needed and appropriate, identification of opportunities for mitigation enhancement measures, improvement of resilience, ancillary improvements such as elevation and access ramps, and assistance to applicants in completing program applications.

For the purposes or performing the required CDBG-DR environmental review, each single-family project (program activities) will be categorized as one of the following Proposed Actions:

Proposed Action 1: 'Rehabilitation' – Repair / rehabilitation of an existing stick-built, single-family structure (rental or owner-occupied) on a previously disturbed parcel. All activities will be limited to the existing footprint of the extant structure and associated utilities.

Proposed Action 2: 'Rehabilitation and Elevation' – Repair / rehabilitation and elevation of an existing stick-built, single-family structure on a previously disturbed parcel, as required by NFIP and program guidelines.

Proposed Action 3: 'MHU Replacement' – Replacement of an existing manufactured home on a previously disturbed parcel. MHU will be demolished/removed and a new MHU installed in the same location, within the disturbed area associated with the damaged structure.

Proposed Action 4: 'MHU Replacement and Elevation' – Replacement and elevation/structural reinforcement of an existing manufactured home on a previously disturbed parcel. MHU will be demolished/removed and a new MHU installed in the same location, within the disturbed area associated with the damaged structure. The new MHU will be elevated and/or installed with appropriate structural reinforcement, as required by NFIP and program guidelines.

Proposed Action 5: 'Stick-Built Reconstruction' – Reconstruction of an existing stick-built, single-family structure on a previously disturbed parcel. The damaged structure will be demolished, and a new

structure will be constructed in the same location, within the disturbed area of the parcel associated with the damaged structure.

Proposed Action 6: 'Stick-Built Reconstruction and Elevation' – Reconstruction and elevation of an existing stick-built, single-family structure on a previously disturbed parcel. As required by NFIP or program guidelines, the new structure may be elevated. The damaged structure will be demolished, and a new elevated structure will be constructed in the same location, within the disturbed area of the parcel associated with the damaged structure. The structure will be elevated in accordance with NFIP and program guidelines.

Proposed Action 7: 'Acquisition/Buyout' – Acquisition/Buyout of damaged single-family properties within the 100-year floodplain. Once acquired and once all utilities have been secured, damaged structure(s) will be demolished, and the site will be cleared of all debris. Properties will then be converted to green space in perpetuity. This activity will be limited to properties located in the most impacted and distressed counties: Dillon, Horry, and Marion.

South Carolina will implement construction methods that emphasize quality, durability, energy efficiency, sustainability, and mold resistance. All rehabilitation, reconstruction, and replacement will be designed to incorporate principles of sustainability, including water and energy efficiency, resilience, and mitigation against the impact of future disasters.

Where feasible, the State will follow best practices such as those provided by the U.S. Department of Energy's Guidelines for Home Energy Professionals. For all new construction or for substantially rehabilitated structures, the State will require construction to meet ENERGY STAR certification standards.

To the most practical extent feasible, the State will follow the HUD CPD Green Building Retrofit Checklist guidelines and apply them to rehabilitation work undertaken to include the use of mold resistant products when replacing surfaces such as drywall. When older or obsolete products are replaced as part of rehabilitation work, the State will use products and appliances with ENERGY STAR labels, Water Sense labels or Federal Energy Management Program (FEMP) designations.

South Carolina will also monitor construction results to ensure the safety of residents and the quality of homes assisted through the program. All single family, rental and mobile homes repaired must comply with the current HUD Housing Quality Standards (HQS). In addition, SCDRO has coordinated with DHEC to ensure applicants are aware of the risks associated with mold and take steps to limit the impact of any mold issues that may arise.

Furthermore , SCDRO will implement resilient practices to ensure the viability, durability, and accessibility of replacement mobile homes.

- Although some local building codes allow installation of Wind Zone I rated mobile homes, SCDRO will
 only utilize mobile homes with a minimum wind rating of HUD Wind Zone II or higher (able to
 withstand winds up to 100 MPH).
- SCDRO will adopt the 5'7" rule, prohibiting the installation of mobile homes elevated 5'7" above grade without appropriate structural reinforcement.

Statement of Purpose and Need for the Proposal [40 CFR 1508.9(b)]

In 2015, South Carolina incurred catastrophic flooding due to storm systems from Hurricane Joaquin. In 2016, Hurricane Matthew made landfall as a Category 1 hurricane. With it came extreme rainfall and significant flooding. In September 2018, the state was impacted by hurricane storm surge, high winds, tornados, and flash flooding from Hurricane Florence as it made landfall near Wrightsville Beach, North Carolina Sept. 14, 2018 as a Category 1 hurricane. After landfall, Florence stalled briefly and then began a slow southwestward track over South Carolina as it weakened to a tropical storm, bringing tropical storm force wind gusts and heavy rains to eastern parts of the state. Nearly half of the state of South Carolina experienced prolonged power outages, flooding and other obstacles in the days and weeks that followed Hurricane Florence; however, the storm's impacts were most acutely felt east of Interstate 95 and north of Interstate 26, where significant flooding, hurricane force winds, tornadoes and coastal storm surges claimed four lives and caused extensive damage to infrastructure, homes, and businesses; resulting in eight (8) counties being eligible for Individual Assistance under the Presidential disaster declaration FEMA DR-4394 issued September 16, 2018. The State of South Carolina received a Community Development Block Grant Disaster Recovery (CDBG-DR) allocation from Housing and Urban Development (HUD), under the 2018 and 2019 Supplemental Appropriations for Disaster Relief Acts in response to Hurricane Florence. To assist the most vulnerable populations in their recovery efforts, the State has developed a housing program to meet the housing needs as identified through the unmet needs assessment and is proposing to use CDBG-DR funds to implement the Hurricane Florence Single-Family Housing Program.

The Housing Program's goal is to provide housing that is safe, sanitary, and secure. SCDRO will accomplish this goal through the housing program, focusing on single family home repair / rehabilitation of stick-built and manufactured housing units, reconstruction of stick-built homes, replacement of manufactured homes, and strategic buyouts (further described below). SCDRO will prioritize assistance based on social vulnerability factors as outline in the South Carolina Hurricane Florence Action Plan.

Existing Conditions and Trends [24 CFR 58.40(a)]

With recovery efforts still underway from extensive flooding during both Hurricane Joaquin and Hurricane Matthew, the impacts to housing from Hurricane Florence and subsequent flooding were widespread. Single-family homeowners in stick-built homes, single family homeowners in mobile homes, and renters in various types of housing stock were affected. More than 16,000 applicants filed for FEMA (IA) Individual Assistance statewide as a result of Hurricane Florence. Of those who specified housing unit type, about 76% are homeowners, including single family homes, duplex units, mobile homes and other housing types. The remaining 24% are renters, including renters of single-family homes, mobile homes, apartment units and other housing types (Hurricane Florence Action Plan). Of the 385,402 housing units in the entire impacted area (most of which are owner-occupied units), more than 75% of all housing units and an estimated 84% of rental units, were built before 1999. With much of the housing stock in the 30-year range, key systems such as electrical, roofing, water heaters and furnaces may have already cycled through a replacement lifespan in many homes. Mobile homes also contribute significantly to the housing fabric of South Carolina. Of the FEMA IA applicants in the state-assessed areas, approximately 3,847 of them reside in mobile home units. However, wind, rain, and

flooding damage to mobile homes is often difficult to repair, due to the integrated nature of the building components. The unmet needs assessment also identified that mobile homes and damage to these vulnerable structures was concentrated in rural, non-urban areas. Mobile homes damaged in Horry, Dillon and Marion Counties combine to account for nearly 65% of the total mobile homes damaged across the state.

Furthermore, when looking at the FEMA IA applicant population, many of the applicants either reside in high vulnerability areas, as defined by High social vulnerability scores, or Medium-High social vulnerability areas. Of these residents, there are subsets of populations over the age of 65, and additionally, who are over 65 and have access and functional needs (AFN). These applicants, and those who are low-income, often have the fewest means of assistance available to them. Considering these factors, it is not surprising that many of the property owners do not have sufficient means to repair the damages caused by Hurricane Florence. Addressing the housing needs of these impacted residents is a priority to ensure housing stock is maintained and housing quality is improved. This will in turn create the foundation for livable, resilient communities.

Funding Information

Grant Number	HUD Program	Funding Amount
B-19-DV-45-0001, B-19-DV-45-0002	Community Development Block Grant – Disaster Recovery (CDBG-DR)	\$72,075,000 (across entire 8 county program area)

Estimated Total HUD Funded Amount: \$2,883,000 (Marlboro County)

Estimated Total Project Cost (HUD and non-HUD funds) [24 CFR 58.32(d)]: \$2,883,000 (Marlboro County)

Compliance with 24 CFR 50.4, 58.5, and 58.6 Laws and Authorities

Record below the compliance or conformance determinations for each statute, executive order, or regulation. Provide credible, traceable, and supportive source documentation for each authority. Where applicable, complete the necessary reviews or consultations and obtain or note applicable permits of approvals. Clearly note citations, dates/names/titles of contacts, and page references. Attach additional documentation as appropriate.

In the table below, a "Yes" response below indicates that further steps are needed at the Tier II site-specific environmental review level. A "No" response indicates that the project is in compliance at the Tier I level.

Compliance Factors: Statutes, Executive Orders, and Regulations listed at 24 CFR §58.5 and §58.6	Are formal compliance steps or mitigation required?	Compliance Determinations
STATUTES, EXECUTIV	E ORDERS, A	AND REGULATIONS LISTED AT 24 CFR 50.4 and 58.6
Airport Hazards 24 CFR Part 51 Subpart D	Yes No	Compliance achieved at the Tier I Broad Review level, as described below.
		The restrictions on construction and major rehabilitation of structures in runway protection zones (formerly called runway clear zones) apply to civil airports (24 CFR 51.303). The term Civil Airport means "an existing commercial service airport as designated in the National Plan of Integrated Airport Systems prepared by the Federal Aviation Administration in accordance with section 504 of the Airport and Airway Improvement Act of 1982." 'Commercial service airports' are publicly owned airports with at least 2,500 annual enplanements (passenger boardings) and scheduled air carrier service (§47102(7)). HUD regulations also include restrictions on construction and major rehabilitation in clear zones and accident potential zones associated with runways at military airfields (24 CFR 51.303). The FAA Southern Region Airports Division was contacted for comment regarding project compliance for activities related to Hurricane Florence in a letter dated January 26, 2021 (see Exhibit A-1). An email was received on January 26, 2021 forwarding the letter to the new Director as well as an acknowledgment of receipt (see Exhibit A-2); however, no substantive response was received.

		There are six (6) civil airports, and five (5) military airfields in South Carolina, one of which is joint use (civil and military) (see Table A-1). Additionally, there are 3 civil airports and 1 military airfield in neighboring areas of North Carolina (see Table A-2). None of the civil airports are within 2,500 feet of, nor are the military airfields within 15,000 feet of, any area of Marlboro County (see Map A-1). Therefore, projects located within Marlboro County will not require site-specific review.
Coastal Barrier Resources Coastal Barrier Resources Act, as amended by the Coastal Barrier Improvement Act of 1990 [16 USC 3501]	Yes No	Compliance achieved at the Tier I Broad Review level, as described below. The John H. Chaffee Coastal Barrier Resources System (CBRS) was established in 1982 and is administered by the U.S. Fish and Wildlife Service (USFWS). In accordance with 24 CFR 58.6(c), HUD assistance may not be used for project activities proposed in the CBRS. The Coastal Barrier Resources Act (CBRA) prohibits new federal expenditures or financial assistance within System units of the CBRS. No HUD funding will be used in a Coastal Barrier Resources Area. USFWS's Division of Habitat and Resource Conservation Coastal Barriers Coordinator was contacted for comment regarding project compliance for activities related to Hurricane Florence in a letter dated January 26, 2021 (see Exhibit B-1). No response was received. South Carolina's coastline includes twenty-three CBRS Units (16 System Units and 7 Otherwise Protected Areas) (see Table B-1); however, there are no Coastal Barrier Resource Units or Otherwise Protected Areas within Marlboro County (see Maps B-1 and B-2); therefore, projects located within Marlboro County will have no effect on any Coastal Barrier Resources.
Flood Insurance Flood Disaster Protection Act of 1973 and National Flood Insurance Reform Act of 1994 [42 USC 4001-4128 and 42 USC 5154a]	Yes No	Compliance will be achieved during the site-specific review, as described below. Within Marlboro County, approximately 63,591 acres of land (20.4% of the county's land area) are within the 100-year floodplain (see Map C-1). Although specific project sites have not yet been identified, it is anticipated that, once identified, some of the proposed project sites may be located in the 100-year floodplain.

All proposed projects located in the 100-year floodplain are required to comply with the Flood Disaster Protection Act of 1973 and National Flood Insurance Reform Act of 1994.

Applicants will be screened prior to environmental review to determine if the property previously received federal flood disaster assistance conditioned upon obtaining and maintaining insurance and will only be allowed to proceed after providing proof of having met this requirement.

Additionally, the Program require all assisted properties to obtain and maintain flood insurance in perpetuity; therefore, SCDRO will only provide assistance to properties in the 100-year floodplain, where the community is participating in the National Flood Program and in good standing. There are currently two towns in Marlboro County that are not participating in the National Flood Program. Properties in the 100-year floodplain, in both the Town of Blenheim and the Town of McColl will not be eligible to receive assistance.

The FEMA Regional Environmental Officer (federal), the South Carolina Department of Natural Resources State Floodplain Coordinator (state), and the Marlboro County Floodplain Administrator (county) were contacted for comment regarding project compliance for activities related to Hurricane Florence in a letter dated January 26, 2021 (see Exhibits C-4, C-5, and C-6 respectively). No responses were received.

STATUTES, EXECUTIVE ORDERS, AND REGULATIONS LISTED AT 24 CFR 50.4 & 58.5

Clean Air Yes No Compliance achieved at the Tier I Broad Review Level, as \boxtimes described below. Clean Air Act, as amended, particularly Section 176(c) of the Clean Air Act (CAA) requires a federal section 176(c) & (d); 40 agency that funds any activity in a nonattainment or CFR Parts 6, 51, 93 maintenance area to conform to the State Implementation Plan (SIP). There are currently two areas of the state, Cherokee County and the York County portion of the Charlotte-Gastonia-Rock Hill NC-SC nonattainment area, that are designated as 'maintenance' (see Map D-1). The proposed project area does not include Cherokee County or York County. Therefore, conformance with the SIP is not required. The Bureau of Air Quality, Air Initiatives and Mobile Sources Section was contacted on May 8, 2018 regarding project

			compliance for activities related to Hurricane Matthew (see Exhibit D-1). In a response dated May 18, 2018, the Bureau indicated there were two criteria pollutants of concern in South Carolina (Ozone and Particulate Matter 2.5) and offered suggestions for reducing emissions from diesel equipment, as a way to help the state stay in compliance with NAAQS (see Exhibit D-2). These suggestions were incorporated into the Mitigation Measures section to be applied to all project activities. On January 26, 2021, the South Carolina Department of Health and Environmental Control Bureau of Air Quality, Division of Compliance Management was contacted for comment regarding project compliance for activities related to Hurricane Florence (see Exhibits D-3). No response was received.
			EPA's federal General Conformity regulation (40 CFR Part 90) implements the CAA. The General Conformity Rule requires that the direct and indirect air emissions from an action be below the de minimis levels. Proposed project activities include rehabilitation, reconstruction, and replacement of single family (1-4 unit) properties at scattered sites throughout the project area. Emissions associated with the proposed actions are limited to the use of residential and small construction equipment and are estimated to be well below the threshold when compared to the federal General Conformity Rule de minimis thresholds, and therefore, in compliance with the Clean Air Act.
			Radon gas has been identified by the EPA as an indoor and outdoor air quality issue. The entire 8-county program area, including Marlboro County, is designated as a Zone 3, EPA's lowest potential rating, and is therefore not anticipated to pose an indoor air quality issue (see Maps D-2 and D-3).
Coastal Zone Management Coastal Zone Management Act, sections 307(c) & (d)	Yes	No 	Compliance achieved at the Tier I Broad Review Level, as described below. The South Carolina Coastal Management Program was established under the guidelines of the national Coastal Zone Management Act (1972) as a state-federal partnership to comprehensively manage coastal resources. The South Carolina Coastal Zone Management Act was authorized in 1977 under SC's Coastal Tidelands and Wetlands Act (CTWA) with the goal of achieving a balance between the appropriate use, development,

and conservation of coastal resources in the best interest of all citizens of the state. DHEC's Office of Ocean and Coastal Resource Management is the designated state coastal management agency and is responsible for the implementation of the state's Coastal Management Program. A letter was sent to the SC Department of Health and Environmental Control, Coastal Zone Consistency Section of Ocean & Coastal Resource Management on May 8, 2018 regarding housing program activities related to Hurricane Matthew (see Exhibit E-1). On June 26, 2018, the Department responded indicating that while the project activities described were not likely to affect coastal resources, a Coastal Zone Consistency Determination pursuant to 15 CFR 930, Subpart F – Consistency for Federal Assistance to State and Local Governments, would be needed for projects subject to regulation under the SC Coastal Zone Management Program (see Exhibit E-2). On January 26, 2021, the Coastal Zone Consistency Section was contacted regarding project compliance for activities related to Hurricane Florence (see Exhibit E-3) and provided a copy of the Early Floodplain Notice (see Exhibit C-2). On March 2, 2021, the resource agency was provided with the combined Final Floodplain Notice, and Finding of No Significant Impact and Intent to Request Release of Funds (Exhibit C-3). In a response received March 3, 2021, the Section Manager stated that no review by their program would be required because project activities are located outside of the coastal zone for South Carolina (see Exhibit E-4).

The South Carolina Coastal Zone is defined in Section 3(B) of the South Carolina Coastal Management Act of 1977 as: All coastal waters and submerged lands seaward to the State's jurisdictional limits and all lands and waters in the counties of the State which contain any one or more of the critical areas. These counties are Beaufort, Berkley, Charleston, Colleton, Dorchester, Horry, Jasper, and Georgetown. The critical areas are defined in Section 3(J) as: coastal waters, tide-lands, beaches and primary ocean-front sand dunes.

Marlboro County is not within the South Carolina Coastal Zone; therefore, it is not subject to the Coastal Zone Plan (see Map E-1).

Contamination and Toxic Substances	Yes No	Compliance will be achieved during the site-specific review, as described below.					
24 CFR Part 50.3(i) & 58.5(i)(2)							HUD policy requires that the proposed site and adjacent areas be free of hazardous materials, contamination, toxic chemicals and gases, and radioactive substances, where a hazard could affect the health and safety of occupants of the property or conflict with the intended utilization of the property.
		Once individual project locations are identified, a site investigation by a trained / qualified environmental professional (or professionals) using current techniques to assess for contamination is required pursuant to 24 CFR §58.5(i)(2)(iv) to assess the site for hazards and potential contamination. The EPA Envirofacts database will be queried to identify facilities near the proposed project location that have hazardous materials, contamination, toxic chemicals, gases, and radioactive substances as specified in 24 CFR 58.5(i), and all identified facilities will be reviewed for determine if the hazard poses a threat to the health or safety of the occupants or restricts property usage.					
		Asbestos, Lead-Based Paint, and Mold					
		It is HUD policy that all occupied structures proposed for inclusion in HUD-funded programs be free of hazardous materials that could affect the health of the occupants. Structures to be reconstructed or rehabilitated may include lead-based paint and materials containing asbestos. These are hazardous materials that could affect the health of residents.					
		All activities on housing constructed prior to 1982 must comply with applicable federal, state, and local laws and regulations regarding asbestos, including but not limited to:					
		 National Emission Standard for Asbestos, standard for demolition and renovation, 40 CFR 61.145 National Emission Standard for Asbestos, standard for waste disposal for manufacturing, fabricating, demolition, and spraying operations, 40 CFR 61.150 SC Regulation 61-86.1 - Standards of Performance for Asbestos Projects 					
		All rehabilitation activities on housing constructed prior to January 1, 1978, must comply with applicable federal, state, and					

local laws and regulations regarding lead-based paint, including but not limited to: EPA's Repair, Renovation, and Painting (RRP) Rule (40 CFR 745.80(e)) HUD's lead-based paint regulations in 24 CFR 35(a)(b)(h)(j)(r) • HUD's "Guidelines for the Evaluation and Control of Lead-Based Paint Hazards in Housing" Mold can also have an adverse effect on human health and is a very common problem in houses that have been flooded. Mold should not be a problem in houses that are demolished and reconstructed but could remain in rehabilitated housing if steps are not taken to mitigate and eliminate mold during the rehabilitation. All residential structures undergoing rehabilitation must be remediated for mold attributable to the disaster event in accordance with EPA requirements. The DHEC Bureau of Land and Waste Management's Division of Compliance and Enforcement was contacted for comment regarding project compliance for activities related to Hurricane Florence in a letter dated January 26, 2021 (see Exhibit F-1). No response was received. **Endangered Species** Yes No Compliance achieved at the Tier I Broad Review Level, as \boxtimes **Endangered Species Act** described below. of 1973, particularly The Endangered Species Act (ESA) and its implementing section 7: 50 CFR Part regulations provide Federal agencies with a mandate to 402 conserve State- and Federally listed, threatened and endangered (T&E) species and ensure that any action they authorize, fund, or carry out is not likely to jeopardize the continued existence of a listed species in the wild, or destroy or adversely modify its critical habitat. The Ecological Services Program of the U.S. Fish and Wildlife Service works collaboratively with other federal agencies, industries, and other stakeholders to achieve infrastructure development goals in ways that are sustainable and compatible with the conservation of fish, wildlife, and their habitats. The Service's South Carolina Ecological Services Field Office (SCESFO) developed blanket authorizations for activities that routinely have minimal or no effect upon trust resources,

including certain projects undertaken by the Department of Housing and Urban Development (HUD). The "U.S. Fish and Wildlife Service Clearance to Proceed with U.S. Department of Commerce, U.S. Department of Housing and Urban Development, and U.S. Department of Agriculture Projects" blanket authorization letter updated May 30, 2019 (see Exhibit G-1 and Map G-1), states "If the project description falls in one of the categories and the Federal agency, or their designee, determines there is no effect or impact to federally protected species or designated critical habitat, no further action is required under Section 7 of the ESA." The 'Description of DOC, HUD, and USDA Projects Covered' under the blanket authorization letter includes:

3. Construct, expand, maintain, remove, replace, or rehabilitate structures on developed or otherwise disturbed areas. Examples of developed or disturbed areas include paved, filled, graveled, routinely mowed vegetated grasses, agricultural fields, and pasturelands. Undeveloped areas are those sites where natural vegetation dominates.

The letter also provides guidance on the nationwide programmatic biological opinion (PBO) and the final 4(d) rule for the northern long-eared bat (Myotis septentrionalis, NLEB). Under the PBO and 4(d) rule, all incidental take of the NLEB is exempted from the ESA's take prohibitions under certain conditions. However, incidental take is prohibited within one quarter mile from known hibernacula and winter roost, or within 150 feet from a known maternity roost tree during the months of June and July. There are two (2) known hibernacula and one (1) known maternity roost in South Carolina (see Table G-1); however, all of them are more than 0.25 miles outside of the project area.

The proposed project activities fall under category 3 of the blanket authorization letter. Additionally, regarding NLEB considerations, the three known hibernacula and maternity roost locations are more than 0.25 miles outside of the project area (see Map G-2). Therefore, SCDRO has determined that the proposed project activities will have no effect or impact to federally protected species or designated critical habitat. As stated in the letter, these projects have been evaluated by the Service in accordance with ESA and NEPA, and no further action

		is required under section 7 of the ESA. In an e-mail correspondence dated January 25, 2021, the SCESFO noted that the Service is not aware of any new NLEB hibernicula in South Carolina (see Exhibit G-2). The SCESFO was sent a letter dated January 26, 2021 for comment regarding project compliance for activities related to Hurricane Florence (see Exhibit G-3). In a response dated January 28, 2021, the SCESFO concurred that the use of the blanket letter is appropriate for the intended program provided all requirements of the blanket letter are followed (see Exhibit G-4). Any deviation from the requirements may require additional consultation with their office.
Explosive and Flammable Hazards 24 CFR Part 51 Subpart C	Yes No	Compliance will be achieved during the site-specific review, as described below. Hud's regulations at 24 CFR Part 51 Subpart C, require "HUD-assisted projects" to be separated from these facilities by a distance that is based on the contents and volume of the aboveground storage tank, or to implement mitigation measures. The definition of "HUD-assisted project" at 24 CFR 51.201 is predicated on whether the project increases the number of people exposed to hazardous operations. Therefore, activities to reconstruct, rehabilitate, or replace housing that existed prior to the disaster, where the number of dwelling units is not increased, and the activities are limited to the general area of the pre-existing footprint, are not required to apply the acceptable separation distance (ASD) standards in 24 CFR Part 51C. An ASD analysis is required if the number of dwelling units increases and / or the building footprint changes substantially, potentially bringing the structure (and number of residents) closer to an aboveground tank containing a flammable or explosive substance. As verified by NFPA Code Finder, with the exception of a single reference by IFGC in the City of Columbia (which is not in the project area) to NFPA (2014), the entire State of South Carolina, including the project area, has adopted and is in compliance with NFPA 58 (2017) (see Map H-1). Projects involving reconstruction, rehabilitation, or replacement of housing that existed prior to the disaster, where the number

		of dwelling units is not increased and the activities are limited to the general area of the pre-existing footprint, will not require further review for above ground storage tanks. However, projects involving a relocation of an MHU to a new location on the same property or to a different previously developed property will require further review and analysis of all ASTs identified within 1 mile of the project site.
Farmland Protection Farmland Protection Policy Act of 1981, particularly sections 1504(b) and 1541; 7 CFR Part 658	Yes No	Compliance achieved at the Tier I Broad Review Level, as described below. Pursuant to 7 CFR § 658.3(c) the Farmland Protection Policy Act (FPPA) does not apply to the purchase, maintenance, renovation or replacement of existing structures and sites converted prior to application for HUD funding, including actions related to the construction of minor new ancillary structures, such as garages or sheds. Hence, the regulations to protect Farmlands do not apply to projects involving rehabilitation, reconstruction, acquisition/buyout (demolition of an existing structure), replacement of existing homes, and relocation of replacement MHUs onto previously developed lots where all existing utility connections and systems are in place, as these properties were previously converted to non-agricultural use when the initial development occurred (see Map I-1). Additionally, the SC NRCS was contacted on May 8, 2018 regarding Hurricane Matthew housing program activities (see Exhibit I-1). A response was received on June 1, 2018 stating that, "The project [] is in an area already in urban development or is in existing right-of-ways. There is no significant impact on Prime or Statewide Important Farmlands," (see Exhibit I-2). The SC NRCS was contacted for comment regarding project compliance for activities related to Hurricane Florence in a letter dated January 26, 2021 (see Exhibit I-3). In a response dated February 11, 2021, NRCS stated, "The proposed site may involve areas of Prime Farmland; however, we consider the location to be 'land committed to urban development' due to it's previous development as residential areas. Due to this reason, this project is exempt from provisions of FPPA and no further consideration from protection is required. However, the Natural Resource Conservation Service (NRCS) strongly encourages the

			use of acceptable erosion control methods during the construction of this project." (see Exhibit I-4) Erosion control measures have been incorporated into the mitigation measures applicable to all project types and no significant impacts to Prime, Unique or Statewide Important Farmlands are anticipated.
Floodplain Management Executive Order 11988, particularly section 2(a); 24 CFR Part 55	Yes	No	Compliance will be achieved during the site-specific review, as described below. Executive Order 11988: Floodplain Management requires Federal activities to avoid impacts to floodplains and to avoid direct and indirect support of floodplain development to the extent practicable. HUD's regulations in 24 CFR Part 55 outline HUD's procedures for complying with EO 11988. Part 55 applies to all HUD actions that could be harmed or cause harm if located in a floodplain, including but not limited to proposed acquisition, construction, demolition, improvement, disposition, and financing actions under any HUD program.
			In Marlboro, approximately 63,591 acres of land (20.4% of the county's land area) are within the 100-year floodplain (see Map C-1). Although specific project sites have not yet been identified, the Program will repair, reconstruct, or replace single-family housing, some of which, may be located in the 100-year floodplain. Additionally, under limited circumstances, the Program will acquire damaged single-family residential properties in the 100-year floodplain in accordance with program guidelines, which will then be demolished and converted to greenspace in perpetuity.
			For activities that occur outside of the 100-year floodplain (i.e., in Zone X or Shaded X), no further compliance with this part is required. Additionally, acquisition / buyout activities are exempt under 24 CFR §55.12(c)(3) "financial assistance restoring and preserving the natural and beneficial functions and values of floodplains and wetlands, including through acquisition of such floodplain and wetland property, but only if: (i) The property is cleared of all existing structures and related improvements; (ii) The property is dedicated for permanent use for flood control, wetland protection, park land, or open space; and (iii) A permanent covenant or comparable restriction is placed on the

property's continued use to preserve the floodplain or wetland from future development."

HUD financial assistance is prohibited in floodways unless an exception in section 55.12(c) applies or the project is a functionally dependent use (e.g. dams, marinas, and port facilities) or a floodplain function restoration activity. Therefore, proposed project sites located in Floodways are only eligible for acquisition / buyout assistance, through which the property will be converted to greenspace in perpetuity.

In accordance with 24 CFR 55.20, the 8-Step Decision Making Process for Marlboro County was completed in March 2021, in consideration of housing program activities related to Hurricanes Matthew and Florence, specifically, rehabilitation, reconstruction, replacement, relocation, and acquisition / buyout of homes located in the 100-year floodplain (see Exhibit C-1). The Early and Final Floodplain Notices were published in the Morning News on January 27, 2021 and March 3, 2021, respectively, and provided to FEMA and other interested agencies and stakeholders (see Exhibits C-2 and C-3 respectively). Once the required public comment periods have been met, all substantive comments will be responded to and documented herein prior to the request or obligation of funds for any construction activities.

Additionally, the FEMA Regional Environmental Officer (federal), the South Carolina Department of Natural Resources State Floodplain Coordinator (state), and the Marlboro County Floodplain Administrator (county) were contacted for comment regarding project compliance for activities related to Hurricane Florence in a letter dated January 26, 2021 (see Exhibits C-4, C-5, and C-6 respectively). No responses were received.

All projects located within Flood Zones A and V, will be required to comply with Federal, state, and local floodplain management regulations including elevation and mandatory flood insurance in these zones. Projects involving new construction (reconstruction or replacement), repair of substantial damage, or substantial improvement, as defined at 24 CFR 55.2(b)(10), must be elevated with the lowest floor, including the basement, at least two feet above the 1-percent annual floodplain elevation utilizing the advisory base flood elevation. All

		participants in the program whose property is in the 100-year floodplain shown on the effective Flood Insurance Rate Map (FIRM) or Preliminary FIRM as Best Available Data must carry flood insurance on the subject structure in perpetuity; and in the case of "Coastal High Hazard" areas ("V" zones on the latest (most recent) FEMA-issued maps), the applicant must adhere to construction standards, methods and techniques as required by HUD Regulation 24 CFR Part 55.1 (c)(3). When followed, these regulations will reduce the threat of flood damage to the homes located in the floodplain. The new elevation levels, which applicants are required to adhere to when considering reconstruction or rehabilitation of their substantially damaged properties, represent the best available data and are assumed to advance floodplain management efforts in the impacted counties.
Historic Preservation National Historic Preservation Act of 1966, particularly sections 106 and 110; 36 CFR Part 800	Yes No	Compliance will be achieved during the site-specific review, as described below. Section 106 of the National Historic Preservation Act of 1966 (NHPA), as amended, requires the lead federal agency with jurisdiction over a federally funded or federally licensed activity to consider impacts to historic properties before approving a project. South Carolina has more than 1,400 listings in the National Register of Historic Places, including more than 160 historic districts (see Map J-1).
		The HUD Addendum to the South Carolina Programmatic Agreement (PA) among the Federal Emergency Management Agency, The South Carolina State Historic Preservation Officer, The South Carolina Emergency Management Division, and Tribes Participating as Invited Signatories to include the South Carolina Disaster Recovery Office and Participating South Carolina Units of General Local Government, was executed on November 16, 2016. The PA guides the review and consultation process for compliance with Section 106 of the NHPA (see Exhibit J-6).
		The South Carolina Department of Archives and History was contacted for comment regarding project compliance for activities related to Hurricane Matthew in a letter dated October 11, 2016 (see Exhibit J-1). In an email dated October 18, 2016, the following clarifications and guidance was provided (see Exhibit J-2), "Rehabilitation and Reconstruction of Single-Family

		Homes: Rehabs of buildings less than 45 years old would be excluded per I.B.1 of the FEMA PA. Otherwise, other specific rehab activities can be excluded primarily under Tier Two Allowances, regardless of building age. Demolition and/or Reconstruction to buildings less than 45 years old would be excluded per II.B.11. If a building is well over 45 years old and its activities (rehab, demolition and/or reconstruction) are not excluded from review per the Allowances then standard Section 106 consultation is recommended." "Replacement of MHU's: These would also be addressed by the above citations. However, while the FEMA PA does not specifically address MHU's (i.e. mobile homes), our office has no concerns with repairs to, or demolition or replacement of any MHU, regardless of age. Consultation with our office for MHU projects is not necessary." Follow-up letters seeking additional comments regarding project compliance for activities related to Hurricane Florence were
		sent to both the South Carolina Department of Archives and History, State Historic Preservation Officer (SHPO) and the Catawba Indian Nation, Tribal Historic Preservation Officer (THPO) on January 26, 2021 (see Exhibits J-3 and J-5 respectively). The SHPO responded on February 8, 2021 concurring with the consultation approach outline in the January 26, 2021 letter (see Exhibits J-4).
		All properties will be reviewed under Section 106 of the National Historic Preservation Act on a site-specific basis. If the proposed project activities do not meet one of the above exceptions or fall within any of the first- or second-tier allowances in the PA, consultation with the SHPO will be required.
Noise Abatement and Control Noise Control Act of 1972, as amended by the Quiet Communities Act of 1978; 24 CFR Part 51 Subpart B	Yes No	Compliance achieved at the Tier I Broad Review Level, as described below. HUD's noise standards may be found in 24 CFR Part 51, Subpart B. Consideration of noise applies to the acquisition of undeveloped land and existing development as well. For proposed new construction in high noise areas, the project must incorporate noise mitigation features.

		Acquisition / buyout (Proposed Action 7) involves demolition and conversion to greenspace in perpetuity, which will not result in a noise sensitive land use. Construction activities may cause temporary noise level increases. These will be mitigated by complying with local noise ordinances. HUD has determined that noise abatement and control is not applicable to a disaster recovery program which meets the definition under 24 CFR 51.101(a)(3): "The policy does not apply toany action or emergency assistance under disaster assistance provisions or appropriations which are provided to save lives, protect property, protect public health and safety, remove debris and wreckage, or assistance that has the effect of restoring facilities substantially as they existed prior to the disaster." Rehabilitation, reconstruction, and replacement (Proposed Actions 1 – 6) fit this definition and will not require further review.
		Although a relocated replacement MHU may be in a 'new' location, per program requirements, the home must be placed on an existing residentially developed MHU lot –thus the 'new' location is actually a previously existing noise-sensitive (residential) land use, and also fits the definition above.
Sole Source Aquifers Safe Drinking Water Act of 1974, as amended, particularly section 1424(e); 40 CFR Part 149	Yes No	Compliance achieved at the Tier I Broad Review Level, as described below. Compliance is met. There are no Sole Source Aquifers or aquifer recharge zones in the State of South Carolina. The nearest aquifers are the Volusia-Floridan Aquifer in Florida and the Columbia and Yorktown-Eastover Multi-Aquifer System in the northeast (see Map L-1). Therefore, project activities will have no impact on these resources and no further review is required.
Wetlands Protection Executive Order 11990, particularly sections 2 and 5	Yes No	Compliance will be achieved during the site-specific review, as described below. Executive Order 11990: Protection of Wetlands requires Federal activities to avoid adverse impacts to wetlands where practicable. Based on a review of the National Wetlands Inventory data, there are wetlands throughout the program area, and it is assumed that at least some of the proposed project sites will intersect with NWI-mapped wetlands (see Maps M-1 and M-2). All projects that involve new construction

		(as defined in Executive Order 11990), expansion of a building's footprint, or ground disturbance will be evaluated to determine if the project site is located in or adjacent to a wetland (per NWI and verified by site reconnaissance and the presence of wetland indicators) are required to obtain any necessary permits as required by the Corps and are subject to processing under 24 CFR 55.20 (unless an exemption applies). If approved by the USACE, the project will proceed and will be required to comply with permit and mitigation requirements.
		Letters were sent to the U.S. Army Corps of Engineers Charleston District Office, the Charleston Ecological Services Field Office and the South Carolina Department of Health and Environmental Control Bureau of Water, Division of Water Quality on January 26, 2021, seeking comments regarding project compliance for activities related to Hurricanes Matthew and Florence (see Exhibits M-1, M-2 and M-3, respectively). The director of the Water Quality Division acknowledged receipt of the letter (see Exhibit M-4), forwarding it to the individual responsible for handling such requests for the agency; however, no substantive responses were received.
Wild and Scenic Rivers Wild and Scenic Rivers Act of 1968, particularly section 7(b) and (c)	Yes No	Compliance achieved at the Tier I Broad Review Level, as described below. The Wild and Scenic Rivers Act created the National Wild and Scenic Rivers System (NWSRS) in 1968 to protect selected rivers in a free-flowing condition and to recognize their importance to our cultural and natural heritage (16 USC 1271). The NWSRS includes designated Wild and Scenic Rivers, Study Rivers and the National Rivers Inventory. The Act prohibits federal support for activities such as construction of dams or other on-stream activities that could harm a designated river's free-flowing condition, water quality or outstanding resource values. Boundaries for protected rivers generally extend one-quarter mile from either bank in the lower 48 states. South Carolina has approximately 29,898 miles of river, of which 41.9 miles are designated as wild & scenic. The Chattooga River is the only river is South Carolina that is designated as wild and scenic (see Map N-1). The Nationwide Rivers Inventory (NRI) is a listing of more than 3,400 free-flowing rivers or river segments in the US that are believed to possess one or more "outstanding"

remarkable" natural or cultural value. Under a 1979 Presidential Directive, all federal agencies must seek to avoid or mitigate actions that would adversely affect one or more of the NRI segments. There are ten (10) NRI segments located within the program project area (see Map N-2).

A request for comment was submitted to the National Park Service on May 8, 2018 in regard to Hurricane Matthew housing activities (see Exhibit N-1). No response was received. A follow-up letter seeking additional comments regarding project compliance for activities related to Hurricane Florence were sent on January 26, 2021 (see Exhibit N-2). A response dated January 27, 2021 (see Exhibit N-3) was received concurring with the method of the review process detailed in the January 26, 2021 letter.

Based on the distance and the general location of the project sites within the project area, the Program will not impact a designated Wild and Scenic River or Study River. Project activities will not include any water resources projects that require Section 404 permits (dams, water diversion projects, bridges, roadway construction or reconstruction, boat ramps, etc.). Additionally, the proposed project activities are limited to reconstruction, rehabilitation, or replacement of existing housing, and any ground disturbance would be limited to the disturbed area of the previously developed lot and therefore, are not likely to have an adverse effect on the natural, cultural, and/or recreational values of an NRI segment.

ENVIRONMENTAL JUSTICE Environmental Justice Yes No Compliance will be achieved during the site-specific review, as Executive Order 12898 \boxtimes described below. Executive Order 12898, "Federal Actions to Address Environmental Justice in Minority Populations and Low-income Populations" (2/94) requires certain federal agencies, including HUD, to consider how federally assisted projects may have disproportionately high and adverse human health or environmental effects on minority and low-income populations. The proposed activities would encourage people in the areas most affected by Hurricane Matthew and Florence to continue living where they live now. In general, those areas have proven vulnerable to flooding. Other pre-existing environmental conditions would continue under the proposed program. However, the primary effects of the proposed program would be to improve the condition of the housing, making it more durable, energy-efficient, safe from mold, asbestos, lead based paint, and other health and safety impacts. The program would also enhance health and safety by making many homes less vulnerable to flooding by elevating them above base flood elevations. As required by HUD per the federal register notice, low- to moderate-income households will receive at least 70% of the proposed Program funding, many of which are also minorities (see Exhibit O-1). A letter requesting comment regarding project compliance for activities related to Hurricane Florence was sent to U.S. Environmental Protection Agency, Region IV on January 26, 2021 (see Exhibit O-2). No response was received. While the program's intent is to beneficially impact these populations, any adverse environmental impacts that may be identified during the site-specific environmental review, could result in an unintended disproportionate, adverse impact. Therefore, Environmental Justice will be analyzed at the sitespecific level once all sections of the Tier II Site-Specific Environmental Checklist are completed to determine if the project may adversely impact a low-income or minority population.

Environmental Assessment Factors [24 CFR 58.40; Ref. 40 CFR 1508.8 &1508.27]

Recorded below is the qualitative and quantitative significance of the effects of the proposal on the character, features and resources of the project area. Each factor has been evaluated and documented, as appropriate and in proportion to its relevance to the proposed action. Verifiable source documentation has been provided and described in support of each determination, as appropriate. Credible, traceable and supportive source documentation for each authority has been provided. Where applicable, the necessary reviews or consultations have been completed and applicable permits of approvals have been obtained or noted. Citations, dates/names/titles of contacts, and page references are clear. Additional documentation is attached, as appropriate. All conditions, attenuation or mitigation measures have been clearly identified.

Impact Codes: Use an impact code from the following list to make the determination of impact for each factor.

- (1) Minor beneficial impact
- (2) No impact anticipated
- (3) Minor Adverse Impact May require mitigation
- (4) Significant or potentially significant impact requiring avoidance or modification which may require an Environmental Impact Statement

Environmental Assessment Factor	Impact Code	Impact Evaluation
LAND DEVELOPMENT	Γ	
Conformance with Plans / Compatible Land Use and Zoning / Scale and Urban Design		The project would rehabilitate, reconstruct, replace, elevate existing homes (including slum or blight) to homes meeting current local plans and zoning ordinances. This will restore habitable housing to neighborhoods impacted by Hurricanes Matthew and Florence. Housing will remain in existing residential-use areas. Acquisition / buyout will be limited to properties where floodplains and floodways have resulted in repetitive flood loss, such that the land is no longer considered to be compatible with the existing residential development and the conversion to greenspace aligns with land use plans. The programs would not increase the number of homes existing from before the storm, therefore it would not have an urbanizing effect on rural zones. Contractors will obtain appropriate permits and will comply with City and County zoning ordinances as applicable. Project activities will involve existing residential structures and will conform to local zoning bylaws, ensuring compatibility in setbacks and scale with adjacent buildings. All rehabilitation and reconstruction of structures located in, or contributing to, existing or eligible historic districts, or which are deemed individually eligible, will be designed and constructed in a manner that maintains the historic integrity of the

		structure or district, including obtaining a Certificate of Appropriateness, when required.
Soil Suitability/ Slope/ Erosion/ Drainage/ Storm Water Runoff	2	Soil Suitability: Any problems involving unsuitable soils on the proposed work sites were dealt with when the homes, to be renovated or rebuilt, were originally constructed. Therefore, unsuitable soils are not expected to cause problems for the proposed project. If unsuitable soils have caused structural problems for any of the existing or previous homes on the project sites, this would generally be addressed during the local permitting process. Soils will be adequately prepared for construction activity.
		Slope: The proposed project activities are not anticipated to have significantly alter the slope of any project site. Minor adjustment to soil slope may result for properties requiring soil amendment or preparation for stilts and associated footings. However, impacts to slope within a localized area on a property would be considered negligible.
		Erosion: The proposed activities will occur in substantially within the same footprint or on previously developed lots, would not involve placement of significant amounts of fill or creation of significant expanses of bare soil, and therefore, would have little potential to cause significant erosion. For project sites located in close proximity to wetlands, best management practices will be implemented to protect the wetlands from sedimentation caused by erosion. Proximity of wetlands would be determined on a site-specific basis.
		<u>Drainage / Storm Water Runoff:</u> Reconstruction, replacement and rehabilitation of existing single-family residential structures will not significantly alter the structure's footprint and should have no significant impact on the direction or volume of storm water runoff or storm water collection systems. All sites will be evaluated for the need to comply with storm water permitting requirements, general permitting requirements, or local Municipal Separate Storm Sewer Systems (MS4) permits. If multiple adjacent sites are worked on, the sites will be aggregated for the purposes of construction storm water compliance.
Hazards and Nuisances including Site Safety and Noise	1	Construction activities may result in temporary sidewalk closures, fugitive dust and noise, which would be addressed under existing regulations governing construction activities in South Carolina, Marlboro County, and local municipalities. Each site will be assessed during the site-specific review to determine if the site is impacted by hazards, nuisances or threats to the safety of future residents of the property. If a

		site is determined to be impacted by nuisances, site safety issues or hazardous materials; these items are required to be sufficiently mitigated prior to the project being implemented in order to minimize the risks residents, construction workers and the public. Contractors will be required to comply with the applicable local/county noise ordinances. Construction noise impacts will be mitigated by restricting construction activities to daylight hours.
Energy Consumption	1	Energy consumption would occur via the use of construction equipment and the shipment of materials required for the proposed projects. Current municipal and county energy networks are sufficient to accommodate the demand, which is intended to restore residential levels to those existing prior to the disaster. However, the program would not expand the housing stock relative to conditions prior to Hurricanes Matthew & Florence, potentially resulting in an increase in long-term energy consumption, and may even reduce long-term energy consumption as rehabilitated and reconstructed homes would be more energy efficient as a result of the program due to incorporation of energy efficient building materials and practices.
SOCIOECONOMIC		
Employment and Income Patterns	1	The proposed project would support positive employment and income patterns. In the short term, program construction activities will add temporary construction jobs to the local economy. In the long-term employment and income patterns are expected to return to pre-disaster levels as residents that are currently displaced, are able to return to their communities, restoring their ability to work at their previous employment.
Demographic Character Changes, Displacement	2	The proposed project activities will not alter the demographic character of the area. The occupants of disaster damaged properties will be the same occupants that resided in the area prior to disaster. While relocation of replacement MHUs to new locations has the potential to alter demographics, the impacts are anticipated to be negligible as relocations would occur within the same community. No significant impacts would occur to the demographic character of the affected counties.

COMMUNITY FACILIT	ΓIES AN	D SERVICES
Educational and Cultural Facilities	2	The proposed project activities would not result in adverse effects on the public schools or cultural facilities in South Carolina. In many cases, the families displaced by Hurricanes Matthew and Florence, would be able to return to their homes and also to their local school and cultural facilities, as a result of program activities, resulting in a return to predisaster norms.
Commercial Facilities	1	The proposed project activities would not result in a significant direct impact on existing commercial establishments; however, returning residents would frequent commercial establishments in the neighborhood. This would be an economic benefit to all local businesses that experienced a loss in revenue since the disaster event.
Health Care and Social Services	2	The proposed project activities would not result in a significant increase in demands on social services or the health care system. The health care system load will be similar to pre-storm conditions as new residences are not being added, only existing structures are being repaired. No additional demand for health care or social services will be created by restoring housing that was previously existing in the community.
Solid Waste Disposal / Recycling	3	In the short term, project activities will generate increased quantities of solid waste from residential demolition, construction, and repair. Program contractors will be required to properly segregate and remove hazardous materials (e.g., lead-based paint and asbestos containing materials) from the property, to have dumpsters on site, and to dispose of all waste material in permitted landfill facilities, in accordance with all city, county, state and federal codes.
Wastewater / Sanitary Sewers	2	Wastewater should not be generated as a result of project activities. The reconstruction, replacement or rehabilitation of single-family residential properties would not result in increased demand on wastewater disposal/treatment services. No significant impact would occur as a result of reconstructing the residences, as the housing stock would not be increased beyond pre disaster conditions.
Water Supply	1	The proposed project will not expand the housing stock from that existing before Hurricanes Matthew and Florence. Therefore, there will not be an increased demand on potable drinking water supplies in the served communities. In rural environments individual applicants may have the option to connect to a municipal water source or to a private well on their property, but SCDRO anticipates that most program

		applicants will utilize the same water supply available to them before the storm. Reconstructed and rehabilitated homes may be fitted with water conserving fixtures and will likely consume less water than they consumed prior to the disaster.
Public Safety - Police, Fire and Emergency Medical	1	The proposed activities will help displaced residents return to their neighborhoods, stabilizing those neighborhoods and helping restore public safety. The proposed projects will serve to will rehabilitate, replace and mitigate damaged homes. Unrepaired and abandoned buildings pose increased safety and fire risk and the program would assist in removing these potential hazards. The program would not expand the housing stock relative to conditions prior to Hurricanes Matthew and Florence and therefore would not increase demand for public safety services. Upon returning home, residents living at these properties will be within the same effective distance from emergency response as they were before the disaster.
Parks, Open Space and Recreation	2	Proposed project activities will repair, reconstruct or replace storm damaged residential structures that existed prior to the disaster, allowing displaced residents to return home and continue accessing existing open community spaces, parks and recreational facilities, potentially returning the use of these facilities to pre-storm levels. The project will not create an increased demand on these resources.
Transportation and Accessibility	2	The proposed project activities will not significantly impact traffic patterns or place a significant demand on transportation systems in the area. Population density is not expected to increase from pre-disaster levels, since proposed activities will not expand the housing stock that existing before Hurricanes Matthew and Florence and traffic volume and patterns are expected to revert to pre-storm levels. There will be a short-term increase in traffic activity due to construction-related activities, but these will be scattered throughout affected communities and are not expected to be significant. Accessibility at individual homes will be achieved through site and building improvements to comply with documented resident needs per the Americans with Disabilities Act.
NATURAL FEATURES		
Unique Natural Features, Water Resources	2	HUD defines unique natural features as "primarily geological features which are unique in the sense that their occurrence is infrequent, or they are of special social, cultural, economic, educational, aesthetic or scientific value. Development on or near those features may render them inaccessible to investigators or visitors, or otherwise limit potential

		future use and appreciation of these resources. Examples of unique natural features include sand dunes, waterfalls, unique rock outcroppings, caves, canyons, and petrified forests." The proposed project activities involve restoring privately owned, single-family housing of similar size and setback as the pre-disaster buildings; therefore, no negative impacts to unique natural features is expected. The project activities involve the rehabilitation, elevation or replacement of residential buildings and pose very low risk to ground water or other water resources. Through site-specific reviews, each project's potential to affect water resources will be identified, assessed and mitigated where warranted. Grant conditions will require the applicant and the contractors to meet all identified mitigation actions and applicable regulations for Clean Water Act, Wetlands Protection, Coastal Zone Management, and Floodplain Management. BMPs will be implemented at construction sites to control runoff and erosion and prevent potential ground or surface water pollution. Grant conditions will also require the applicant and the contractors to meet all City, state and federal construction regulations to control possible pollution runoff and erosion.
Vegetation, Wildlife	1	Most proposed project activities will involve rehabilitation, replacement, or reconstruction in the same location as the previous storm-damaged residence; therefore, no effect to vegetation or wildlife from these projects is anticipated. Where appropriate, the program may also acquire and convert storm-damaged properties in the 100-year floodplain, to greenspace in perpetuity. The return of the properties to natural space would have beneficial impacts to vegetation and wildlife, in addition to providing increased floodplain capacity.
Other Factors	N/A	None.

Additional Studies Performed: No additional studies were performed as part of this Tier I Re-evaluation of the Findings of Environmental Impacts.

Field Inspection (Date and completed by): Field inspections will be conducted at the site-specific level as individual project locations are identified and documented within the Tier II Site-Specific Environmental Review.

List of Sources, Agencies and Persons Consulted [40 CFR 1508.9(b)]:

Data Sources

- Hurricane Florence Action Plan: https://admin.sc.gov/sites/default/files/DRO/South%20Carolina%20Hurricane%20Florence%20Action %20Plan.pdf
- 2. Marlboro County South Carolina Tax Assessor: https://www.qpublic.net/sc/marlboro/
- 3. United States Department of Housing and Urban Development Community Development Block Grant Program (CDBG): https://www.hud.gov/program offices/comm planning/communitydevelopment
- 4. United States Department of Housing and Urban Development Environmental Review Guide for CDBG Programs: https://www.hud.gov/sites/dfiles/CPD/documents/461 EnvironmentalReviewGuide.pdf
- 5. United States Department of Housing and Urban Development's (HUD's) Office of Environment and Energy Environmental Review: https://www.hudexchange.info/programs/environmental-review/
- State of South Carolina Documentation Sources for HUD Environmental Reviews:
 https://www.cdbgsc.com/wp-content/uploads/2018/11/SC-Environmental-Assessment-Documentation-September-2018.pdf
- 7. United States Census Bureau Data: https://www.census.gov/quickfacts/marlborocountysouthcarolina
- 8. South Carolina Press Association Newspapers: https://scpress.org/newspapers/
- 9. Federal Aviation Administration. National Plan of Integrated Airport Systems, Airport Categories: https://www.faa.gov/airports/planning_capacity/categories/
- Federal Aviation Administration. National Plan of Integrated Airport Systems Data on Airports (2021-2025): https://www.faa.gov/airports/planning_capacity/npias/current/; https://www.faa.gov/airports/planning_capacity/npias/current/media/NPIAS-2021-2025-Appendix-A.pdf
- 11. Federal Aviation Administration Passenger & All-Cargo Statistics: https://www.faa.gov/airports/planning_capacity/passenger_allcargo_stats/
- 12. South Carolina Department of Health and Environmental Control Air Quality: https://scdhec.gov/environment/air-quality
- 13. South Carolina Department of Health and Environmental Control; State Implementation Plan (SIP): https://scdhec.gov/environment/your-air/most-common-air-pollutants/about-ozone/state-implementation-plan-sip
- 14. United States Environmental Protection Agency Nonattainment Areas for NAAQS Criteria Pollutants (Green Book): https://www.epa.gov/green-book

- 15. Programmatic Agreement Among the Federal Emergency Management Agency, South Carolina State Historic Preservation Officer, South Carolina Emergency Management Division, and Tribes Participating as Invited Signatories: https://www.hudexchange.info/sites/onecpd/assets/File/SC-FEMA-2015-PA-Section-106.pdf
- 16. Addendum to the Programmatic Agreement to include the South Carolina Disaster Recovery Office and Participating South Carolina Units of General Local Government: https://www.hudexchange.info/sites/onecpd/assets/File/SC-State-HUD-Addendum-Section-106.pdf
- 17. South Carolina Department of Archives and History, National Register Listings: https://scdah.sc.gov/historic-preservation/programs/national-register
- 18. Catawba Indian Nation: https://www.catawbaindian.net/the-nation/cultural-center.php
- 19. Environmental Protection Agency Envirofacts: https://enviro.epa.gov/index.html
- 20. South Carolina Department of Health and Environmental Control Asbestos Regulations: https://scdhec.gov/environment/your-home/asbestos-information-homeowners/asbestos-regulations
- 21. Lead Paint Regulations State Resource Locator: https://www.envcap.org/srl/srl.php?srl=9&state=SC
- 22. National Fire Protection Association Code 58, in the 2017 edition (NFPA 58 (2017)): https://codefinder.nfpa.org/
- 23. HUD's Acceptable Separation Distance (ASD) Electronic Assessment Tool: https://www.hudexchange.info/environmental-review/asd-calculator/
- 24. United States Fish and Wildlife Service Coastal Barrier Resource System Mapper: https://www.fws.gov/cbra/maps/index.html; https://www.fws.gov/cbra/maps/mapper.html
- 25. South Carolina Department of Health and Environmental Control Coastal Zone Plan: https://live-sc-dhec.pantheonsite.io/sites/default/files/media/document/R.30-1.pdf
- 26. United States Environmental Protection Agency Designations for Sole Source Aquifers Region 4: https://archive.epa.gov/pesticides/region4/water/groundwater/web/html/r4ssa.html
- 27. United States Environmental Protection Agency Designations for Sole Source Aquifers Mapper: https://epa.maps.arcgis.com/apps/webappviewer/index.html?id=9ebb047ba3ec41ada1877155fe31356b
- 28. FEMA National Flood Hazard Layers (Preliminary, Pending, and Effective):

 https://fema.maps.arcgis.com/apps/webappviewer/index.html?id=e7a7dc3ebd7f4ad39bb8e485bb64c
 e44
- 29. South Carolina Flood Maps, Preliminary Flood Map Availability: https://floodfind.com/south-carolina-flood-maps/
- 30. South Carolina Department of Natural Resources Flood Mitigation Program: https://www.dnr.sc.gov/water/flood/

31. FEMA National Flood Insurance Program (NFIP) Community Status Book: https://www.fema.gov/cis/SC.html

32. United States Fish and Wildlife Service. National Wetlands Inventory Mapper: https://www.fws.gov/wetlands/data/mapper.html

33. South Carolina Department of Natural Resources Managed Wetlands: https://www.dnr.sc.gov/wildlife/wetlands/index.html

34. State Wetland Protection: Status, Trends, & Model Approaches (2008), State Profiles: https://www.eli.org/sites/default/files/docs/core_states/South_Carolina.pdf

35. United States Fish and Wildlife Service Active Critical Habitat Report: https://ecos.fws.gov/ecp/report/table/critical-habitat.html

36. United States Fish and Wildlife Service Ecological Service Program, Southeast: https://www.fws.gov/southeast/charleston/project-planning/#section-7-consultation-section

37. South Carolina List of At-Risk, Candidate, Endangered, and Threatened Species: https://www.fws.gov/southeast/pdf/fact-sheet/south-carolina-species-list-by-county.pdf

- 38. South Carolina Ecological Services Field Office Department of the Interior (USFWS) Including Under Review Species: https://www.fws.gov/charleston/EndangeredSpecies County.html
- 39. South Carolina Ecological Services Field Office (SCESFO) Department of Commerce, HUD, and USDA Rural Development Projects Clearance Letter: https://www.fws.gov/southeast/pdf/letter/south-carolina-clearance-to-proceeed-with-us-dept-of-commerce-us-dept-of-housing-and-urban-development-and-us-dept-of-agriculture-projects.pdf
- 40. Programmatic Biological Opinion on Final 4(d) Rule for Northern Long-Eared Bat and Activities Exempted from Take Prohibitions: https://www.fws.gov/midwest/endangered/mammals/nleb/pdf/BOnlebFinal4d.pdf
- 41. South Carolina Department of Natural Resources, Natural Heritage Program: https://schtportal.dnr.sc.gov/portal/apps/sites/#/natural-heritage-program
- 42. United States Department of Agriculture Natural Resources Conservation Service Web Soil Survey: http://websoilsurvey.sc.egov.usda.gov/App/WebSoilSurvey.aspx
- 43. Bureau of Transportation Statistics: https://www.bts.gov/maps
- 44. United States Department of Housing and Urban Development Noise Guidebook: https://www.hudexchange.info/resource/313/hud-noise-guidebook/
- 45. EPA's Environmental Justice Screening and Mapping Tool (Version 2020): https://ejscreen.epa.gov/mapper/index.html

Agencies / Persons Consulted

The following agencies received a coordination letter with the Early Floodplain Notices as published on January 27, 2021.

RESOURCE TOPIC	CONTACT INFO
AIR QUALITY	Michael Shroup, Director Division of Compliance Management Bureau of Air Quality, DHEC 2600 Bull Street Columbia, SC 29201 shroupmd@dhec.sc.gov
AIRPORT HAZARDS	Steven Hicks, Division Manager FAA Southern Region, Airports Division – Suite 540 1701 Columbia Avenue College Park, GA 30337 steven.hicks@faa.gov
COASTAL BARRIERS	Katie Niemi, Coastal Barriers Coordinator U.S. Fish and Wildlife Service Division of Habitat and Resource Conservation 4401 N. Fairfax Drive, Room 860 Arlington, VA 22203 katie_niemi@fws.gov
COASTAL ZONE	Chris Stout, Manager Coastal Zone Consistency Section Ocean & Coastal Resource Management, DHEC 1362 McMillan Avenue, Suite 400 Charleston, SC 29405 stoutcm@dhec.sc.gov
ENDANGERED SPECIES	Mark A. Caldwell, Deputy Field Supervisor U.S. Fish and Wildlife Service South Carolina Ecological Services Field Office Department of the Interior - U.S. Fish and Wildlife Service 176 Croghan Spur Road, Suite 200 Charleston, SC 29407 charleston regulatory@fws.gov; mark_caldwell@fws.gov
ENVIRONMENTAL JUSTICE	Tami Thomas-Burton U.S. Environmental Protection Agency, Region IV 61 Forsyth Street Atlanta, GA 30303 thomas-burton.tami@epa.gov

FARMLAND Ann English, State Conservationist United States Department of Agriculture Strom Thurmond Federal Building 1835 Assembly Street, Room 950 Columbia, SC 29201 ann.english@sc.usda.gov FLOODPLAIN MANAGEMENT Maria Cox, State Floodplain Coordinator & INSURANCE **SC Department of Natural Resources** (STATE) 1000 Assembly Street Columbia, SC 29201 CoxM@dnr.sc.gov FLOODPLAIN MANAGEMENT Stephanie Everfield, Regional Environmental Officer & INSURANCE Department of Homeland Security (FEDERAL) FEMA Regional Environmental Office 3003 Chamblee Tucker Road - Hollins Building Atlanta, GA 30341-4112 stephanie.everfield@dhs.gov **FLOODPLAIN MANAGEMENT** Donald Hamilton, Floodplain Administrator & INSURANCE Marlboro County Building Code/Permit Department (MARLBORO CO) P.O. Box 419 Bennettsville, SC 29512 dhamilton@marlborocounty.sc.gov **FLOODPLAIN MANAGEMENT** Derrick Outen, Director/ Floodplain Administrator & INSURANCE Chesterfield County Administration Building 178 Mill Street (CHESTERFIELD CO) Chesterfield, SC 29709 inspouten@chesterfieldcountysc.com FLOODPLAIN MANAGEMENT Julie Ritz, Floodplain Administrator & INSURANCE **Darlington County Planning Department** (DARLINGTON CO) 1 Public Square, Room 303 Darlington, South Carolina 29532 planning@darcosc.net HISTORIC PRESERVATION Dr. W. Eric Emerson, Ph.D., State Historic Preservation Officer South Carolina Department of Archives and History 8301 Parklane Road Columbia, South Carolina 29233 EEmerson@scdah.sc.gov JSylvest@scdah.sc.gov Dr. Wenonah G. Haire, Ph.D., Tribal Historic Preservation Officer Catawba Indian Nation 1536 Tom Steven Road Rock Hill, SC 29730 wenonah.haire@catawba.com bill.harris@catawbaindian.net

HAZARDOUS FACILITIES, CONTAMINATED SITES, UST	Van Keisler, P.G., Director Division of Compliance & Enforcement Bureau of Land and Waste Management, DHEC 2600 Bull Street Columbia, SC 29201 keislecv@dhec.sc.gov
WATER QUALITY	Heather Preston, Director Fwd: Kristy Ellenberg, Public Participation Coordinator Division of Water Quality Bureau of Water, DHEC 2600 Bull Street Columbia, SC 29201 prestohs@dhec.sc.gov
WETLANDS	CHARLESTON DISTRICT OFFICE U.S. Army Corps of Engineers 69 Haloed Avenue Charleston, SC 29403 Cesac-rd-mail@usace.army.mil
HUD FIELD OFFICE	Bradley S. Evatt, Director Community Planning and Development Disaster Recovery and Special Issues Division Strom Thurmond Federal Building 1835 Assembly Street – 13th Floor Columbia, SC 29201-2480 Via Aaron.B.Gagne@hud.gov
WETLANDS	Tom McCoy, Field Supervisor Charleston Ecological Services Field Office 176 Croghan Spur Road, Suite 200 Charleston, SC 29407 thomas_mccoy@fws.gov; Cesac-rd-mail@usace.army.mil
WILD AND SCENIC RIVERS	Jeffery R. Duncan, Ph.D., Southeast Regional Fishery Ecologist Wild and Scenic Rivers Coordinator National Park Service 535 Chestnut Street, Suite 207 Chattanooga, TN 37402 Jeff Duncan@nps.gov

Record of Comments and Responses

The following comments were received in response to the agency coordination letters sent on January 26, 2021, and the Early Floodplain Notice published on January 27, 2021.

COMMENTOR	DATE / TIME	COMMENT	RESPONSE
WINSOME A. LENFERT OFFICE OF AIRPORTS FEDERAL AVIATION ADMINISTRATION	1/26/2021 7:27 PM	"Hello Fosmire I have changed positions. All coordination on matters with South Carolina should be directed to Steve Hicks, Director Airports Division Southern Region. Thank you"	Acknowledged request, provided notification letter to Mr. Hicks on 1/26/2021 7:38 PM and updated contact to Steven Hicks for future correspondence.
STEVEN E. HICKS DIRECTOR OFFICE OF AIRPORTS SOUTHERN REGION	1/26/2021 7:57 PM	"Thanks for the email. I'll take a look at it and let you know if I have any comments."	Acknowledged.
TOM MCCOY, FIELD SUPERVISOR CHARLESTON ECOLOGICAL SERVICES, FWS	1/28/2021 11:45 AM	"Hello. Attached is the Service's letter for the above project. If you have any questions, please let us know." Attachment: 20210201_ltr_SCFO_SCDRO_Housing_Program_Various.pdf	Acknowledged and incorporated concurrence letter into broad review.
JOHN D. SYLVEST PROJECT REVIEW COORDINATOR STATE HISTORIC PRESERVATION OFFICE (SHPO)	2/8/2021 9:18 AM	"Good morning, Thank you for providing your review notification for the Hurricane Florence Single-Family Housing Program. Our office concurs with the consultation approach outlined in your January 26, 2021 letter. We look forward to the continuance of our positive consultation together. Regards,"	Acknowledged.
HEATHER PRESTON WATER QUALITY DIVISION DIRECTOR S.C. DEPT. OF HEALTH & ENVIRONMENTAL CONTROL	1/27/2021 7:50 AM	"Good Morning! I have forwarded you request to Kristy Ellenberg who is copied on this response. She currently handles these requests for the agency. Thanks!"	Acknowledged and updated contact to Kristy Ellenberg for future correspondence.

JEFFREY R. DUNCAN, 1/27/2021 "I concur with the statements of Acknowledged.

PHD. 7:34 AM your attached letter. Please feel free to contact me if you need additional assistance. Thank you for Consulting with the National Park SERVICE Service."

List of Permits Obtained:

All necessary permits will be obtained at the site-specific level.

Public Outreach [24 CFR 50.23 & 58.43]:

Agency Correspondence Letters, sent January 26, 2021

Early Notice and Public Review of a Proposed Activity in a 100-Year Floodplain, published on January 27, 2021 Final Notice and Public Explanation of a Proposed Activity in a 100-year Floodplain, published on March 3, 2021.

Notice of Finding of No Significant Impact and Notice of Intent to Request Release of Funds, published on March 3, 2021.

Cumulative Impact Analysis [24 CFR 58.32]:

The federal Council on Environmental Quality's (CEQ) regulations implementing the procedural provisions of the National Environmental Policy Act (NEPA), set forth at 40 CFR Part 1508.7, require federal agencies to consider the environmental consequences of their actions, including not only direct and indirect effects, but also cumulative effects. Cumulative impacts result from the incremental consequences of an action (the Proposed Action) when added to other past, present, and reasonably foreseeable future actions (40 CFR 1508.7).

The cumulative effects of an action may be undetectable when viewed in the individual context of direct and even indirect impacts, but nevertheless can eventually lead to a measurable environmental change. Based upon the completion of this re-evaluation of the previous environmental assessment, environmental review of the proposed project confirms that there will be no significant changes to the existing environmental conditions across the resource categories reviewed by. The proposed project is to repair/replace homes on existing residential lots. The proposed project would have no impacts on air quality, endangered species, community noise levels, coastal barriers, sole source aquifers, wild & scenic rivers, slope, soil suitability, energy consumption, community facilities and services, transportation, and unique natural features.

The project would result in beneficial impacts to Conformance with Plans / Compatible Land Use and Zoning / Scale and Urban Design; Hazards and Nuisances including Site Safety and Noise; Energy Consumption; Employment and Income Patterns; Commercial Facilities; Water Supply; Public Safety - Police, Fire and Emergency Medical; Vegetation, Wildlife.

Alternatives [24 CFR 58.40(e); 40 CFR 1508.9]

The following practicable alternatives to the proposed project, were identified and evaluated by SCDRO:

I. Not implementing the proposed action in the 100-year floodplain.

Not implementing the proposed action within the 100-year floodplain would significantly inhibit the program's rehabilitation and reconstruction activities given that structures in the 100-year floodplain are significantly more likely to experience flood damage, in addition to preventing the program from addressing the housing needs of the most vulnerable and disproportionally impacted residents of South Carolina, particularly low - to moderate - income households still suffering from hurricane - related losses. Most of these residents would continue to live in the SFHA, in damaged, unsafe, and unsanitary housing. These residents would be at greater risk during future flood events, particularly if the homes do not meet current elevation requirements. Not implementing the proposed action would also prevent the program from expanding natural floodplain areas and reducing flood risks to these communities through the acquisition of damaged properties for the purpose of converting them to greenspace in perpetuity.

II. Commissioning infrastructure projects to achieve community-wide flood protection

The SCDRO also considered the alternative of commissioning flood control infrastructure projects to achieve community-wide flood protection. While these types of projects are still being considered, the SCDRO recognizes that it may take many years to study, design and implementation such projects which does not accomplish the Program's goal, and federal register directive, to primarily consider and meet the unmet housing recovery needs of these communities. Additionally, infrastructure projects can be cost-prohibitive, and typically offer only limited flood protection to a finite area and number of structures, making this an ineffective approach to flood protection given the number of projects and locations on scattered sites across an eight-county area.

III. Exclusively implement acquisition of damaged structures in the 100-year floodplain for demolition and conversion to greenspace.

In circumstances such as repetitive flood properties and structures in the floodway, acquiring damaged structures in the 100-year floodplain for the purpose of demolishing and converting the property to greenspace in perpetuity, is a highly desirable outcome from a perspective of flood risk reduction, by moving people and structures out of harm's way. Additionally, when multiple contiguous properties are converted to green space, there are several beneficial impacts including: restoring the natural value and storage capacity of the floodplain. However, to only acquire properties for greenspace conversion to the exclusion of repair, reconstruction and replacement would further reduce the availability and affordability of housing stock for the most vulnerable populations within the community. Additionally, most of these residents would continue to live in the SFHA, in damaged, unsafe, and unsanitary housing. These residents would be at greater risk during future flood events, particularly if the homes do not meet current elevation requirements. The program has opted to include this alternative within its project activities, as a means of offering assistance for properties that might otherwise not be eligible for assistance while simultaneously reducing future flood risk.

IV. Relocating all projects outside of the 100-year floodplain.

Relocating projects outside of the 100-year floodplain is another highly desirable outcome from a perspective of flood risk reduction, by moving people and structures out of harm's way. However, acquiring land for the purpose of development and relocating housing outside of the 100-year floodplain, is exorbitantly expensive and would vastly increase the cost of each individual housing project, thereby drastically reducing the number of projects the program could potentially fund. Additionally, SCDRO has implemented multiple disaster recovery housing programs in recent years, and repeatedly witnessed the preference of most residents to repair or rebuild their home in its current location. For these residents, relocating outside of the floodplain would negatively affect their proximity to their current employment and social network, including schools, churches, local services, neighbors, and family/relatives. SCDRO does acknowledge however, that less commonly, due to circumstances beyond the applicant's control, an applicant may be unable to receive a replacement manufactured home in the same location as their damage home. Therefore, SCDRO has opted to allow the implementation of this alternative in very limited circumstances, to be considered on a case-by-case basis.

V. Implementing the proposed action in the 100-year floodplain with hazard mitigation requirements.

The SCDRO Single-Family Housing Program is proposing to repair, reconstruct, or replace single-family housing, some of which may be located in the 100-year floodplain. Under limited circumstances, the Program will acquire damaged single-family residential properties in the 100-year floodplain in accordance with program guidelines, which will then be demolished and converted to greenspace in perpetuity or allow replacement manufactured homes to be replaced outside of the 100-year floodplain. In addition to requiring all rehabilitation projects to comply with the current HUD Housing Quality Standards (HQS), South Carolina will implement construction methods that emphasize quality, durability, energy efficiency, sustainability, and mold resistance. All rehabilitation, reconstruction, and new construction will be designed to incorporate principles of sustainability, including water and energy efficiency, resilience, and mitigation against the impact of future disasters. The following hazard mitigation measures will be incorporated to all projects, as applicable:

- South Carolina will implement resilient home construction standards. South Carolina will follow HUD guidance to ensure all structures, defined at 44 CFR 59.1, designed principally for residential use and located in the 1-percent annual (or 100-year) floodplain that receive assistance for new construction, repair of substantial damage, or substantial improvement, as defined at 24 CFR 55.2(b)(10), must be elevated with the lowest floor, including the basement, at least two feet above the 1-percent annual floodplain elevation. Residential structures with no dwelling units and no residents below two feet above the 1-percent annual floodplain, must be elevated or flood proofed, in accordance with FEMA flood proofing standards at 44 CFR 60.3(c)(3)(ii) or successor standard, up to at least two feet above the 1-percent annual floodplain.
- The owners of all properties in the 100-year floodplain, will be required to obtain and maintain flood insurance and informed of the requirement to notify prospective future owners of the requirement to maintain flood insurance regardless of the transfer of ownership. This requirement is mandated to protect safety of residents and their property and the investment of federal dollars.

Additionally, SCDRO will implement resilient practices to ensure the viability, durability and accessibility of replacement mobile homes.

- Although some local building codes allow installation of Wind Zone I rated mobile homes, SCDRO will
 only utilize mobile homes with a minimum wind rating of HUD Wind Zone II or higher (able to
 withstand winds up to 100 MPH).
- SCDRO will adopt the 5'7" rule, prohibiting the installation of mobile homes elevated 5'7" above grade without appropriate structural reinforcement.

No Action Alternative [24 CFR 58.40(e)]:

Not implementing the proposed action within the 100-year floodplain would significantly inhibit the program's rehabilitation and reconstruction activities given that structures in the 100-year floodplain are significantly more likely to experience flood damage, in addition to preventing the program from addressing the housing needs of the most vulnerable and disproportionally impacted residents of South Carolina, particularly low- to moderate-income households still suffering from hurricane-related losses. Most of these residents would continue to live in the SFHA, in damaged, unsafe, and unsanitary housing. These residents would be at greater risk during future flood events, particularly if the homes do not meet current elevation requirements. Not implementing the proposed action would also prevent the program from expanding natural floodplain areas and reducing flood risks to these communities through the acquisition of damaged properties for the purpose of converting them to greenspace in perpetuity.

Summary of Findings and Conclusions:

Under this re-evaluation of the environmental assessment of the SCDRO Single-Family Housing Program, no significant changes to existing environmental conditions will result in relation to the following impact categories implemented by HUD in response to the National Environmental Policy Act (NEPA) of 1969:

- Airports Hazards
- Coastal Barrier Resources
- Clean Air
- Coastal Zone Management
- Endangered Species
- Farmlands Protection
- Noise Abatement and Control
- Sole Source Aquifers
- Wild and Scenic Rivers

The following subject areas require Site-Specific analysis before the environmental review can be concluded as causing no significant impacts to the environment:

Flood Insurance

- Contamination and Toxic Substances
- Explosive and Flammable Hazards
- Floodplain Management
- Historic Preservation
- Wetlands Protection
- Environmental Justice

The Tier 2 Site-Specific Review Checklist must be completed prior to any construction activities occurring on a particular site.

Mitigation Measures and Conditions [40 CFR 1505.2(c)]

Summarize below all mitigation measures adopted by the Responsible Entity to reduce, avoid, or eliminate adverse environmental impacts and to avoid non-compliance or non-conformance with the above-listed authorities and factors. These measures/conditions must be incorporated into project contracts, development agreements, and other relevant documents. The staff responsible for implementing and monitoring mitigation measures should be clearly identified in the mitigation plan.

GENERAL ENVIRONMENTAL GRANT CONDITIONS

All changes to the scope of work of a proposed activity, must be revised and resubmitted for reevaluation under NEPA (24 CFR 58.47).

Acquire all required federal, state and local permits prior to commencement of construction and comply with all permit conditions.

HISTORIC PRESERVATION

Ensure that the work does not diminish the historic integrity of any local historic district or historic property.

Contractor must stop work and contact SCDRO if any archaeological materials are discovered during construction.

FLOODPLAIN MANAGEMENT AND FLOOD INSURANCE

All proposed reconstruction, manufactured housing replacement, substantial improvements, and elevation activities in the 100-year floodplain must adhere to the minimum standard of Base Flood Elevation plus 2 feet or the local floodplain requirements, whichever is more restrictive.

All residences in, or partially in, the 100-year floodplain shown on the current effective FEMA Flood Insurance Rate Map must be covered by flood insurance and the flood insurance must be maintained per program guidelines.

Applications approved to build within the "Coastal High Hazard" areas ("V" or "VE" Zones shown on the current effective FEMA Flood Insurance Rate Map) must adhere to construction standards, methods, and techniques requiring a registered professional engineer to either develop, review, or approve, per the associated location, specific Applicant elevation plans that demonstrate the design meets the current standards for V zones in FEMA regulation 44 CFR 60.3(e) as required by HUD Regulation 24 CFR 55.1(c)(3).

WETLANDS / WATER QUALITY

Implement and maintain erosion and sedimentation control measures sufficient to prevent deposition of sediment and eroded soil in onsite and offsite wetlands and waters. This includes buffering and filtering runoff water and using BMPs to control nonpoint source runoff.

Soil compaction will be minimized by controlling project activities in vegetated areas, including lawns.

Protect existing drain inlets from debris, soil and sedimentation.

Protect stream, wetlands, woods and other natural areas from any unnecessary construction activities or disturbance.

NOISE

Outfit all heavy equipment with operating mufflers.

Comply with the applicable local noise ordinance.

AIR QUALITY

Utilize alternatively fueled equipment when possible.

Utilize emission controls applicable to the equipment.

Reduce idling time on construction equipment.

Minimize dust emissions through good operating practices.

Retrofit, repower, or replace older and more polluting diesel construction equipment in order to satisfy clean air construction requirements, as necessary.

Use of energy-efficient doors, water heaters and HVAC units, as well as the incorporation of weatherization measures to the extent practicable.

Require an asbestos survey and project license as may be required prior to any demolition activities such as deconstruction of a building or removal of structures in the right-of-way of a road project.

HAZARDOUS MATERIALS

Except where exempted, all activities must comply with applicable federal, state, and local laws and regulations regarding asbestos, including but not limited to the following:

- Regulation 61-86.1, Standards of Performance for Asbestos Projects,
- Occupational Safety and Health Administration (OSHA) Asbestos Standard,
- 1926.1101 and National Emissions Standards for Hazardous Air Pollutants (NESHAPs) Asbestos.
- Applicant must comply with all laws and regulations concerning the proper handling, removal and disposal of hazardous materials (e.g. asbestos, lead - based paint) or household waste (e.g., construction and demolition debris, pesticides/herbicides, white goods).

All activities must comply with applicable federal, state, and local laws and regulations regarding lead-based paint, including but not limited to:

- EPA's Repair, Renovation, and Painting (RRP) Rule (40 CFR 745.80(e));
- HUD's lead-based paint regulations in 24 CFR 35(a)(b)(h)(j)(r);
- HUD's "Guidelines for the Evaluation and Control of Lead-Based Paint Hazards in Housing".
- Lead-based paint contractors must have certified personnel to supervise the proper handling of lead-based paint and proper protective equipment (respirator masks or other ventilation system) for the workers working directly with the lead-based paint.
- Post-renovation lead-specific cleaning and clearance testing are required.

Project rehabilitation and new construction shall apply appropriate materials and construction techniques to prevent radon gas contamination (https://www.epa.gov/radon/radon-resources-builders-and-contractors).

Upon completion all rehabilitated residential dwellings must be free of mold attributable to the disaster event.

Comply with all laws, regulations, and industry standards applicable to aboveground and underground storage tanks.

Storage tanks installed below the base flood elevation must be watertight and must be anchored to resist floatation and lateral movement during a storm surge or other flood.

COASTAL ZONE

Septic tank repair or replacement in a coastal zone will be situated as safe distance from the shoreline to ensure proper drainage and filtering of tank effluents before they reach the water's edge with special attention given in identified erosion areas.

If major rehabilitation, replacement, or reconstruction, a permit or formal written approval must be obtained from SCDHEC OCRM prior to the state of project activities.

NATIONAL WILD AND SCENIC RIVERS

Contractors are required to "take care to avoid or mitigate adverse effects on the rivers identified in the Nationwide Inventory" when present in the vicinity of construction activities.

Dete	rmination	
\boxtimes	Finding of No Significant Impact [24 CFR 58.40(g)(1); 40 CFR 1508.2	7]
	The project will not result in a significant impact on the quality of the	e human environment.
	Finding of Significant Impact [24 CFR 58.40(g)(2); 40 CFR 1508.27]	
	The project may significantly affect the quality of the human enviror	nment.
<u>Enviro</u>	onmental Review Preparer:	
Prepa	rer Signature: Xaup Desselle	Date: _3/1/2021
	Desselle, Environmental Manager, HORNE LLP	
Respo	nsible Entity's Certifying Officer:	
Certif	ying Officer Signature: English Tosume	Date: 03/02/202\
	osmire, Legal Director, South Carolina Office of Resilience, Disaster I	

This original, signed document and related supporting material must be retained on file by the Responsible Entity in an Environmental Review Record (ERR) for the activity/project (ref: 24 CFR Part 58.38) and in accordance with recordkeeping requirements for the HUD program(s).

Request for Release of Funds

Karyn Desselle

From: Fosmire, Eric < Eric.Fosmire@scor.sc.gov>

Sent: Friday, March 19, 2021 3:40 PM

To: Brad Evatt (bradley.s.evatt@hud.gov); Gagne, Aaron B

Cc: Karyn Desselle

Subject: South Carolina CDBG-DR, B-19-DV-45-0001/B-19-DV-45-0002, Hurricane Florence,

RROFs Chesterfield and Marlboro counties

Attachments: HF2018.RROF.Chesterfield Marlboro.19Mar2021.signed.pdf

Brad and Aaron,

Attached please find the RROF certifications for Chesterfield and Marion counties in the above referenced grants. The comment period has expired. We had one comment that was acknowledged and requires no further action. Please advise should you have any questions.

Best Regards, Eric

Eric G. Fosmire
Legal Director | Disaster Recovery Office
The South Carolina Office of Resilience
632 Rosewood Drive, Columbia, SC 29201
803-822-9580



South Carolina Disaster Recovery Office
Office of Resilience
Benjamin I. Duncan II, Program Director
632 Rosewood Drive
Columbia, South Carolina 29201
803.896.4068
803.771.2887 Fax

Date: March 19, 2021

To: Mr. Bradley S. Evatt, Director

Community Planning and Development Disaster Recovery and Special Issues Division

Strom Thurmond Federal Building 1835 Assembly Street – 13th Floor Columbia, SC 29201-2480

Re: Request for Release of Funds to the South Carolina Office of Resilience, Disaster Recovery

Office (SCDRO) for Chesterfield and Marlboro Counties under HUD CDBG-DR Grants B-19-

DV-45-0001 / B-19-DV-45-0002

Dear Mr. Evatt:

Enclosed please find the Requests for Release of Funds (RROF) for Chesterfield and Marlboro Counties in support of Hurricane Florence Single-Family Housing Program activities to be funded under HUD CDBG-DR Grants B-19-DV-45-0001 / B-19-DV-45-0002. I believe that you will find the supporting documentation to be in order. Please let me know if you have any questions or require additional information. With best regards,

Sincerely,

Eric Fosmire

Legal Director, South Carolina Disaster Recovery Office

The South Carolina Office of Resilience 632 Rosewood Drive, Columbia, SC 29201

CC: Benjamin I. Duncan II, SCDRO

Enclosure:

Chesterfield County RROF Certification Package Marlboro County RROF Certification Package

Marlboro County

RROF form 7015.15

Delegation of Environmental Certifying Officer Authority
FONSI, NOI/RROF Notice Legal Affidavit (English & Spanish)
FONSI, NOI/RROF Notice Text (English)
FONSI, NOI/RROF Notice Text (Spanish)
Agency Distribution List & Record of Comments

Request for Release of Funds and Certification

U.S. Department of Housing and Urban Development Office of Community Planning and Development OMB No. 2506-0087 (exp. 08/31/2023)

This form is to be used by Responsible Entities and Recipients (as defined in 24 CFR 58.2) when requesting the release of funds, and requesting the authority to use such funds, for HUD programs identified by statutes that provide for the assumption of the environmental review responsibility by units of general local government and States. Public reporting burden for this collection of information is estimated to average 36 minutes per response, including the time for reviewing instructions, searching existing data sources, gathering and maintaining the data needed, and completing and reviewing the collection of information. This agency may not conduct or sponsor, and a person is not required to respond to, a collection of information unless that collection displays a valid OMB control number.

1. Program Title(s)	2. HUD/State Identification Number B-19-DV-45-0001 / B-19-DV-45-0002 3. Recipient Identification (optional)	
Community Development Block Grant-Disaster Recovery		
4. OMB Catalog Number(s)	5. Name and address of responsible entity	
14.228		
6. For information about this request, contact (name & phone number)	Eric Fosmire, Legal Director, SCDRO 632 Rosswood Drive, Columbia, SC 29201 Eric Fosmire@admin.sc gov. (803)922-9580	
Eric Fosmire (803)822-9580		
8. HUD or State Agency and office unit to receive request	7. Name and address of recipient (if o	lifferent than responsible entity)
Bradley S Evalt, Director Community Planning and Development Disaster Recovery and Special Issues Division Strom Thurmond Federal Building 1835 Assembly Street - 13th Floor Columbia, SC 29201-2480		
The recipient(s) of assistance under the program(s) listed above grant conditions governing the use of the assistance for the follo		removal of environmental
Program Activity(ies)/Project Name(s)	10. Location (Street address, city, county, State)	
Hurricane Florence Single-Family Housing Program, Marlboro County	Scattered Locations throughout Marlboro County, South Carolina	
Hurricane Florence resulted in substantial damages throughout Mariboro County. Soul Block Grant-Disaster Recovery (CDBG-DR) to implement the Hurricane Florence Sin single-family repair/rehabilitation, replacement, reconstruction, MHU relocation & acquan existing stick-built, single-family structure (rental or owner-occupied) on a previousl the existing footprint of an extant structure and associated utilities, as well as elevation demolishing/removing an existing MHU and placing a new MHU in the same location, elevated and/or installed with appropriate structural reinforcement, as required by NFI existing stick-built, single-family structure in the same location, within the disturbed are and as required by NFIP and program guidelines. Acquisition/Buyout will involve dama have been secured, the damaged structure(s) will be demolished, and the site will be constrictive covenant will be placed on the property. SCDRO, as the Responsible Entity, has performed an Environmental Assessment and 24 CFR Part 58.15, as project locations are not known at this time. A site-specific envi particular site. Based on the Tier I Environmental Assessment, SCDRO has determine conditions across the impact categories implemented by HUD in response to the Natic safe and sanitary housing to residents impacted by Hurricane Florence, a Presidential	gle-Family Housing Program in Marlboro Count isition/buyout on scattered sites throughout the y disturbed parcel, to HOS and current code ar if and as required by NFIP and program guide within the disturbed area associated with the dr P and program guidelines. Reconstruction will i as of the parcel associated with the damaged is laged single-family properties within the 100-yea cleared of all debris. Properties will then be con it is implementing a tiered review approach in a ronmental review will be completed prior to the dr that the project will not result in significant ch on a Environmental Policy Act of 1969. The pro poclared Disaster. Therefore, as in accordar poclared Disaster. Therefore, as in accordar and accordar and accordar and as a secondar and accordar and accordar and accordar and as a secondar and accordar and accordar and and accordar and and and and and and and and	y. Proposed project activities include county. Rehabilitation will involve repairing county. Rehabilitation will involve repairing it standards. All activities will be limited to litnes. Replacement will involve amaged structure. The new MHU will be involve demolition and reconstruction of an tructure. The new structure will be elevated in floodplain. Once acquired and all utilities werted to greenspace in perpetuity. A coordance with HUD Tiering regulations at start of construction activities occurring on anges to the existing environmental lossed project will provide urgently needed see with 24 CFR 69.43(a). SCDRO publish
a combined Final Floodplain Notice, Notice of Finding of No Significant Impact (FONS March 3, 2021. The comment period ended on March 18, 2021. The comments receiv change on this project, a re-evaluation of environmental findings will be completed per The estimated CDBG-DR funding for the proposed project in Mariboro County is \$2,88	ed have been fully incorporated into the enviror 24 CFR 58.47. The publication affidavits and a	nmental review. Should the scope of work
The esumated CDEG-DK funding for the proposed project in Mariboro County is \$2,88	33,000.	

Previous editions are obsolete

form HUD-7015.15 (1/99)

_			
Pa	art 2. Environmental Certification (to be completed by re	responsible entity)	
		t(s), I, the undersigned officer of the responsible entity, certify that:	
		ilities for environmental review, decision-making and action pertaining	
2.	2. The responsible entity has assumed responsibility for and complied with and will continue to comply with, the National Environmental Policy Act of 1969, as amended, and the environmental procedures, permit requirements and statutory obligation of the laws cited in 24 CFR 58.5; and also agrees to comply with the authorities in 24 CFR 58.6 and applicable State and low laws.		
3.	The responsible entity has assumed responsibility for an Historic Preservation Act, and its implementing regulation Officer, Indian tribes and Native Hawaiian organizations	d complied with and will continue to comply with Section 106 of the Nationa ons 36 CFR 800, including consultation with the State Historic Preservation s, and the public.	
4.	After considering the type and degree of environmental e	effects identified by the environmental review completed for the proposed	
	project described in Part 1 of this request, I have found to dissemination of an environmental impact statement.	hat the proposal did did not 📝 require the preparation and	
5.	The responsible entity has disseminated and/or published in accordance with 24 CFR 58.70 and as evidenced by the	I in the manner prescribed by 24 CFR 58.43 and 58.55 a notice to the public he attached copy (copies) or evidence of posting and mailing procedure.	
6.	The dates for all statutory and regulatory time periods for review, comment or other action are in compliance with procedures a requirements of 24 CFR Part 58.		
7.	In accordance with 24 CFR 58.71(b), the responsible ent any special environmental conditions that must be adher	tity will advise the recipient (if different from the responsible entity) of red to in carrying out the project.	
A	s the duly designated certifying official of the responsible	entity, I also certify that:	
	I am authorized to and do consent to assume the status o and each provision of law designated in the 24 CFR 58.5	of Federal official under the National Environmental Policy Act of 1969 5 list of NEPA-related authorities insofar as the provisions of these laws iew, decision-making and action that have been assumed by the responsible	
9.	I am authorized to and do accept, on behalf of the recipie of all these responsibilities, in my capacity as certifying of	ent personally, the jurisdiction of the Federal courts for the enforcement officer of the responsible entity.	
Si	gnature of Certifying Officer of the Responsible Entity	Title of Certifying Officer	
		Eric Fosmire, Legal Director, South Carolina Disaster Recovery Office	
	9 Stranne	Date signed	
X	Caro 3 / 12	03/19/2021	
Ac	ddress of Certifying Officer		
	Eric Fosmire, Legal Director, SCDRO 632 Re Eric.Fosmire@admin.sc.gov (803)822-9580		
	art 3. To be completed when the Recipient is not the Re		
TI	ne recipient requests the release of funds for the programs	and activities identified in Part 1 and agrees to abide by the special tal review and to advise the responsible entity of any proposed change in	
_	gnature of Authorized Officer of the Recipient	Title of Authorized Officer	

Warning: HUD will prosecute false claims and statements. Conviction may result in criminal and/or civil penalties. (18 U.S.C. 1001, 1010, 1012; 31 U.S.C. 3729, 3802)

Date signed

Previous editions are obsolete

form HUD-7015.15 (1/99)

Marlboro County: Delegation of Environmental Certifying Officer Authority



HENRY MCMASTER

To: All Interested U.S. Dept. of Housing and Urban Development (HUD) Parties:

From: Governor Henry Dargan McMaster

Re: Delegation of Environmental Certifying Officer Authority for HUD Community
Development Block Grant - Disaster Recovery (CDBG-DR), HUD Community
Development Block Grant - Mitigation (CDBG-MIT), and other HUD Disaster Recovery
Environmental Documents

Date: 7 January 2021

Benjamin I Duncan, II, Program Management Director of the South Carolina Disaster Recovery Office (SCDRO) of the South Carolina Office of Resilience, is designated as the Environmental Certifying Officer for South Carolina's CDBG-DR, CDBG-MIT, and any other HUD disaster recovery program. In addition, due to the volume of the environmental documents that require a signature by the Certifying Officer for the State of South Carolina's CDBG-DR, CDBG-MIT, or other HUD disaster recovery programs, I also designate Eric G. Fosmire, SCDRO Legal Director, as a second certifying officer. Director Duncan and Mr. Fosmire may sign any environmental review record associated with HUD CDBG-DR grant numbers B-16-DH-45-0001, B-19-DV-45-001, B-19-DV-45-002, and HUD CDBG-MIT grant number B-18-DP-06-0002. Director Duncan and Mr. Fosmire may also serve as Certifying Officers for environmental review records for any future HUD CDBG-DR, CDBG-MIT, or other HUD disaster recovery grants the State of South Carolina may receive. Mr. Fosmire will represent the responsible entity and will be subject to the jurisdiction of the Federal courts as specified in 24 C.F.R Part 58, Section 58.13.

Responsible Entity, Representative's Information/Certification:

Responsible Entity, representative's name, title, and organization (printed or typed):

Hon. Henry Dargan McMaster, Governor, South Carolina

Signature

STATE HOUSE • 1100 GERVAIS STREET • COLUMBIA, SOUTH CAROLINA 29201 • TELEPHONE: 803-734-2100

Account Number

2274150

Carolina Publishing

Advertising Affidavit

310 South Dargan Street Florence, SC 29506 (843) 317-6397

Date

March 03, 2021

HORNE LLP 10000 PERKINS ROWE, SUITE 610 BLDG G BATON ROUGE, LA 70810

_Legal Notices	Combined Final Notice and Public Explana	3 x 133 L	1,747.17
	Dublishee	of the	
	Worning I	News	
	This is to certify that the attached Combine published in the Morning News in the Country South Carolina on the following dates:	ned Final Notice and wa city of Florence, state	of
	03/03/2021		
	The First insertion being given 03/03/	2021	
	Newspaper reference: 0001225057		
	Sworn to and subscribed before me this		
	Januse Mary Notary Public	Carri	Lynch
	Notary Public-St	ise of South Carolines	
	_Legal Notices	Publisher Morning This is to certify that the attached Combin published in the Morning News in the Computation on the following dates: 03/03/2021 The First insertion being given 03/03/2021 Newspaper reference: 0001225057 Sworn to and subscribed before me this 3 3 3 3 3 Notary Public VANES My Commendate of South Carolina	Publisher of the Morning News This is to certify that the attached Combined Final Notice and was published in the Morning News in the City of Florence, state South Carolina on the following dates: 03/03/2021 The First insertion being given 03/03/2021 Newspaper reference: 0001225057 Sworn to and subscribed before me this 3 3 3 2 1 VANESSA MUNN Notary Public State of South Carolina My Commission Expires March 12, 2029 State of South Carolina

THIS IS NOT A BILL. PLEASE PAY FROM INVOICE. THANK YOU

Combined Final Netice and Public Explanation of a Proposed Activity in a 100-Year Floodpialn and Finding of No Significant Impact and Notice of Intents to Request Biologue of Funda Mailtone County

South Carolins Office of Reallience, Disaster Recovery Office (SCDRO) 027 Rosewood Drive Columbia, South Carolina 29203

REQUEST FOR RELEASE OF FUNDS

DEQUEST FOR RELEASE OF LOADS

On an about March 18, 2021, the SCNIO will younit a request to the Department of foouring and Monit Development 16/UP for the reliancy of Community Development Block Great Diseaser (CDBG-09) funds under Title for the Housing and Community Development Block Great Diseaser (SDBG-09) funds under Title for the Housing and Community Development Act of 1874 (215.C. 50) of escal, as amounted, and appropriated by the Supplemental Appropriations for Diseaser Bellef Act, 270 May 1874 (215.C. 50) of the Supplemental Appropriations for Diseaser Bellef Act, 270 May 1874 (215.C. 50) of the purpose of repair for the Part of the CDBG-09 May 1874 (215.C. 50) of the Part of May 1874 (215.C. 50

INAL NOTICE AND PUBLIC EXPLANATION OF A PROPOSED ACTIVITY IN A LIQUYEAR PLUCOPLAIN

This is to give notice that the SCDBO has conducted an evaluation as required by Executive Green 1968, in accordance with 1600 registrions at 74 GFR SCAD subpart G Procedures for Making Determinations on Thoughtain Management. The activity is function under the harmone Brownice Single-Ramily Neurising Program under HUD grants 8-19-DV 45-6001 and 8-19-DV-45-0002. The proposed project (a) are located at scattered sites single-Ramily Neurising Program under HUD grants 8-19-DV-45-6001 and 8-19-DV-45-0002. The proposed project (a) are located at scattered sites that have not yet been identified in Maribonic County. The project vill assist the mast value/pable families in their receiving spirits. Symmetria, their hardware is the program of the scattered sites of the program of the

Although developed residential properties in the 100-year floodplain typically do not contribute significantly for the function and value of Partical Bhooglain, the or to the exhauste development of Bhooglains, the ordinary of not contribute significantly for the function and value of Partical Bhooglains, the ordinary of the properties of the exhauste development of Bhooglains, the ordinary of the properties of natural floodplains to be in close provintly of even adjacent to, developed areas. Natural floodplains provide flood risk reduction benefits by Joving runoff and staring and convexing flood water, they also provide the other benefits to considerable exponencies, social and environmental value out-is of this and wildline habilitate or occurrence, total and ervolance country, surface water quality maintenance, groundwater discharge or recharge, pipioglosi productivity, and higher the province of the province

CDRO has considered the following atternatives and midigation measures to be taken to minimize adverse impacts and to re-store and onescrive storal and beneficial values:

SCDBD has considered the following atternatives and midgation measures to be taken to minimize adverse mousts and in eventual and beneficial values:

and beneficial values:

In additional property of the pr

atternative in very limited originatances, to se considered on a case-op-case wask which an applicant may be unable it reserve a replacement.

The most practicable alternative for mist applicants is to implement the proposed action treadir, reconstruct, or replace visigle family.

The most practicable alternative for mist applicants is to implements. This will be in compliance with state and local floodysian protection proceedures. All renabilitation projects will comply with the current HUB floodysian ghavity standards 04055. Construction methods that originates required and interpretation of the proposed of the p

CODO has recollected the allegrations to multiling in the indefalar and has determined that while afternative five is the ment or not to allege the control of the control

Days between 8:00 A.M. Rnd 8:08 P.M.
There are first purposes for this final floodplain notice. First, people who may be affected by activities in floodplains: and floodeplains are flower into the natural environment should be given an opportunity to express their concerns and provide information about these exess, Second, an adequate public notice program can be an important public reluvablened tools. The dissentiables of information about these exess, Second, an adequate public notice program can be an important public reluvablened tools. The dissentiables of information about these exess, Second, an adequate public notice program can be an important public reluvablened tools. The dissentiables of information about these exests, and the public public areas. Third, as a matter of fairness, when the Federal powerment determines it will participate actions taking place in floodplains, it must inform those who may be out at greater or continued risk.

The SCDRO has determined that the project will have no significant impact on the immin or natural environments. Therefore, an Environmental impact Statement under the National Environmental Policy Act of 1980 (NEPA) is not required. Additional project information is constanted in the Environmental Review Record Edition of the Scott Carolina States recovery Office, located at 6.27 between Office Controllar, XC 2021 online at https://admin.sc.gov/SCDRO/HUDdocs_and may be examined or copied weekdays between N.O. A.M. and ScOT A.M.

UBLIC COMMENTS

The proposed project will provide urgently needed sate and sanitary hosping to readenth impacted by Humiliane Humano, a three facilities Declared Disaster. Therefore, as provided by rederal regulations at 3 c (FR Se, 11(b), SCORG is publishing the comment a moting is No. 10 minorat and Motion of the first of the facilities of the faci

NVIRONMENTAL CERTIFICATION

DIVECTIONS TO RELEASE OF FUNDS

erblying Officer: Eric Fointife, Engal Director, South Carolina Office of Revidence, Create in Recovery Office

Carolina Publishing

Advertising Affidavit

310 South Dargan Street Florence, SC 29506 (843) 317-6397 Account Number

2274150

Date

March 03, 2021

HORNE LLP 10000 PERKINS ROWE, SUITE 610 BLDG G BATON ROUGE, LA 70810

Date	Category	Description	Ad Size	Total Cost
03/09/2021	_Legal Notices	Aviso Final Combinado y Explicación Públ	3 x 152 L	1,991.98
		Publisher	of the	
		Morning	News	
		This is to certify that the attached Aviso published in the Morning News in the South Carolina on the following dates:	Final Combinado y E was City of Florence, state	of
		03/03/2021		
		The First insertion being given 03/03	/2021	
		Newspaper reference: 0001225058		
		Sworn to and subscribed before me this		
		3 3 =	31	
		Notary Pub	NESSA MUNN Supervi	Zyn
		State of South Carolina My Commission expires	Marcon	

THIS IS NOT A BILL. PLEASE PAY FROM INVOICE. THANK YOU

Aviso Final Combinado y Explicación Pública de Actividades Propuestas para. Proyectos Ubicades en Zonas de Inundación de 100 Añoa Junto con el Hallazpo de Hingán Impacto Significativo y Ariso de Intención de Solicitar la Liberación de Condados de Marboro.

ocia de Carolina del Sur, Oficina de recupetación ante dusabres Naturales (SCURCI)

Officina de resiliencia de Carolina d 532 Rosserood Drive Dolumbia, Carolina del Sur, 19201

ESUS, avieza deles in zatisfacer live requisites de prociedimientos reparados pero infactionados para las octividades que realizará la Ultura de La comparado de Cavolum del Suy, Oficina de recuperación unte desastres natisfaces (CERNO), Las extividades previontas aprutarán a los estidades de cumitado de Maliscon selectados que el Homanon Herces, un disabative destandos presidentalelemente.

In allerdedor de Marzo 15, 2011, el SCOBO enviará una solicitud al Decentimento da Vivienda, e Demirrio Intraso Intito, por sus solicitud en pudad para la liberación de fodos de la Subreviolla de Desarrollo Comenhaño para la recuperación en casión de solicit y CDISGOR, por sus significantes de la liberación de fodos de la Subreviolla de Desarrollo Comunidade de 1974 (21 US 2011 el 1942), apoin nomendada para para por la porte de la cercita de la liberación de l

IVISO FINAL Y EXPLICACION PUBLICA DE UNA ACTIVIDAD PROPUESTA EN TONAS DE INUNDACION DE LOS ANOS

AVISO TIMAL Y EXPLICACION PUBLICA DE LUMA ACTIVIDAD PROPUESTA EN ZOUMA DE NORMACION DE LOS AGOS

Esto es parta notificar que la SCORO ha realizado du au mutuacion se por la requirer le la funda questire à 1986 de paradró cen has repitalismen de
HUBO en CRES 250 sobbante e Direccimiento parta lebrar determinacion si de la mostina de la modelada. La exilidade un estimate
por el Programa de Viviernos de propositos de la modelada de la modelada de la exilidade de la modelada de la exilidade de la modelada de la exilidade de la composito de la modelada de la exilidade de la composito de la modelada de la composito de la

y 50 adquistciones de propietarios de viviendas en ocha (IX) condados área, incluído el condado el Maribron.

Aurquie las propiedados residenciales que han sido desarrollodas y están ublicadas en la zona de inundación de 1(6) años generalmente no contribuyo os giofinicalivamente a la función y el valor de las conas de inundación naturales, enlas a electron desarrollo de las conaciones de contribuyo el con

el área de peligra de impandados expredent (STRA). Las excitación de 100 para entre comercia comina productiva de peligra de impandados expredent (STRA). Las extradisdados del proprete progrados de intuitada a rivaria entre entre el contrado en sille entre e

reemplazo.

SCRRO ha reevaluado las alternativos a la construcción en las zonas de inundación y ha determinado que si bién la alternativa cinco es la alternativa más practicable, cuanzo a sua facilities, ce ofrecerán las alternativas 2 y 4. Los archives ambientales en elementar el cumplimento alternativa más practicable, cuanzo a sua facilitie, se entre de caracteristica en la construcción de la paso a la de cinci actual de la paso a la del paso de la paso a la del paso de la paso a la paso de l

HUDdocs y puede ser examinado o copiado entre semana entre las 160 a.m.y 500 PM.

Hay tres prepósitos principales para este evivo final. En primer lugar, las 260 a.m.y 500 PM.

Hay tres prepósitos principales para este evivo final. En primer lugar, las este a ser presenta que puedan verse a fectadas por las catividades en las 200 a.m.y 500 PM.

Hay tres prepósitos principales para este evivo final. En primer lugar, las esperanas que puedan verse a fectadas por las 200 pm.

Los propositos principales para para en la protección del medio ambiento natural tendra la approva por la composito de proventa de la consecución de la consecución de proventa de la consecución de la consec

La SCRRO ha determinado que el proyecto no tendrá un impacto significativo a el medio ambiente harmano o natural. Por lo hanto, ho se reculuires una Declaración de Impacto Ambiental Bolo la Ley de Política Ambiental Nacional de 1980 (MEZNA Información adicional del proyecto se una Declaración de Impacto Ambiental Bolo la Ley de Política Ambiental (RER, por sus signas en inglés) archivado en la Ontaña de Resuperación por Desastre de Carallina encuentra en el Registro de Remisira Ambiental (ERR, por sus signas en inglés) archivado en la Ontaña de Resuperación por Desastre de Carallina del Sur, ubicada en 512 Mose (Proyec Calumbia, SC 2020) o en linea en hittos//admin.sc.gov/SCRO/HUDdos y punde ser examinado o copado entre semana certre las 5:00 a.m. y 5:00 P.M.

El proyecto propuesto proporcionará viviendas seguras e higiénicas que se necesitan con urgencia, a los residentes afectados por el huracian.

El proyecto propuesto propuesto propuesto propuesto per la regulaciones federales en NA CER \$8.33 (b), El SCORO.

Filorence, un descará dichardo e presidencialmente, Por lo lando, asigin in dispuesto por las regulaciones federales en NA CER \$8.33 (b), El SCORO.

Filorence, un descará dichardo de impacto de la companio de la companio de societa de Solicitar Liberación de Fondas (RROV), por sus guardo en la presentación con la presentación cel RROV (acutal en la regulación para o expensión ante descarires staturales (Carolina del Sur, Oficia de recuperación ante descarires staturales (Carolina del sur, Oficia de recuperación ante descarires staturales (Carolina del sur, Oficia de recuperación ante descarires staturales (Carolina del sur, Oficia de recuperación ante descarires staturales (Carolina del sur companio de la companio de la companio de la companio del sur companio del sur companio del sur companio del carolina del carolina del companio del carolina del sur companio del carolina del c

La Oficina de Resilhencia de Carolina del Sur, Dicina de recuperación ante desastres haturales (SCORO) certifica, a trició que tric Formire, en su la Oficina de Director Legal de SCORO, compriente en aceptor la jurisdicción de los Tribunales Federales si si misica lan acción para hace cample as reconostalizados en como compresente en aceptor la jurisdicción de los Tribunales Federales si si misica lan acción para hace cample as reconostalizados en el Da statisface de proceso de revisión ambiental y que de hayan communicación en calcular de participación en el participación de la sur exponsibilidades según a la sustantidades relacionadas y permite que la Oficina de Participación del Carolina del Sur, Oficina de recuperación ante desastras haturales (SCORO) utiliza los fondos del Frograma.

BJECIONES A LA LIBERACIÓN DE FONDOS

BECIONES à LA LIEBRACION DE FONOS

Il projecto proprietto proportrolare in viviencia segurar e higiericas que se poceritan con urgencia a los fractación por el Rusación
Torrecto, un desastro declarado prodefencialmente. Por fix tanto, segura fo dispuesto por las regulacionas hiberatines en 1 a CTF 8-31 EN el Coção
Torrecto, un desastro declarado prodefencialmente. Por fix tanto, segura for dispuesto por las regulacionas hiberatines en 1 a CTF 8-31 EN el Coção
Torrecto, un desastro declarado prodefencialmente. Por fix tanto, segura for desastro de prodefencialmente desastro de la Reforma de la CORRO per sus personal base de prodefencialmente des Reformas de Reforma de la CORRO per sus personal de aproxima de la confidencia de Reforma de Proposicion de la CTF de Reforma de La CTF de La C

maja sia piaralina dai hier. Oficina da resuperazioni ante dimantinja Majoralini

Combined Final Notice and Public Explanation of a Proposed Activity in a 100-Year Floodplain and Finding of No Significant Impact and Notice of Intent to Request Release of Funds Marlboro County

March 3, 2021

South Carolina Office of Resilience, Disaster Recovery Office (SCDRO) 632 Rosewood Drive Columbia, South Carolina 29201

These notices shall satisfy three separate but related procedural requirements for activities to be undertaken by the South Carolina Office of Resilience, Disaster Recovery Office (SCDRO). The proposed activities will assist Marlboro County residents affected by Hurricane Florence, a Presidentially Declared Disaster.

REQUEST FOR RELEASE OF FUNDS

On or about March 19, 2021, the SCDRO will submit a request to the Department of Housing and Urban Development (HUD) for the release of Community Development Block Grant Disaster Recovery (CDBG-DR) funds under Title I of the Housing and Community Development Act of 1974 (42 U.S.C. 5301 et seq.), as amended, and appropriated by the Supplemental Appropriations for Disaster Relief Act, 2018 (Pub. L. 115–254) and the Additional Supplemental Appropriations for Disaster Relief Act, 2019 (Pub. L. 116–20), to undertake a project known as Hurricane Florence Single-Family Housing Program (HUD CDBG-DR Grants B-19-DV-45-0001 / B-19-DV-45-0002) for the purpose of repair / rehabilitation, reconstruction, replacement and acquisition/buyout of single-family housing. SCDRO has allocated an estimated \$72,075,000 in funding for the Hurricane Florence Single-Family Housing Program across an eight (8) county area. In accordance with the requirement to expend 80% (\$57,660,000) of funds within the most impacted and distressed counties (Marion, Horry and Dillon), SCDRO estimates \$2,883,000 in CDBG-DR funding will be expended on program activities in Marlboro County.

FINAL NOTICE AND PUBLIC EXPLANATION OF A PROPOSED ACTIVITY IN A 100-YEAR FLOODPLAIN

This is to give notice that the SCDRO has conducted an evaluation as required by Executive Order 11988, in accordance with HUD regulations at 24 CFR 55.20 Subpart C Procedures for Making Determinations on Floodplain Management. The activity is funded under the Hurricane Florence Single-Family Housing Program under HUD grants B-19-DV-45-0001 and B-19-DV-45-0002. The proposed project(s) are located at scattered sites that have not yet been identified in Marlboro County. The project will assist the most vulnerable families in their recovery efforts, by meeting their housing needs through the repair / rehabilitation of existing single-family (1-4 unit) housing; replacement of damaged Manufactured Housing Units (MHUs); reconstruction of disaster-damaged stick-built single-family (1-4 unit) homes; limited relocation assistance on a case-by-case basis; single-family (1-4 unit) rental repair; and acquisition / buyout. While the program strives to fund as many eligible projects as funding will allow, current estimates indicate that the program will fund approximately 500 single-family repair / replacement / reconstruction projects, 15 rental repair projects and 50 homeowner buyouts across an eight (8) county area, including Marlboro County.

Although developed residential properties in the 100-year floodplain typically do not contribute significantly to the function and value of natural floodplains, due to the extensive development of floodplains, it is not uncommon for areas of natural floodplains to be in close proximity, or even adjacent to, developed areas. Natural

floodplains provide flood risk reduction benefits by slowing runoff and storing and conveying flood water. They also provide other benefits of considerable economic, social, and environmental value such as fish and wildlife habitat protection, natural flood and erosion control, surface water quality maintenance, groundwater discharge or recharge, biological productivity, and higher quality recreational opportunities (fishing, bird watching, boating, etc.). According to the FEMA National Flood Hazard data, approximately 63,591 acres (20.4%) of land in Marlboro County, South Carolina lies within the 100-Year Floodplain also known as the Special Flood Hazard Area (SFHA). The proposed project activities will be limited to the previously disturbed area of the property and will occur on previously developed, scattered residential sites throughout Marlboro County, South Carolina.

SCDRO has considered the following alternatives and mitigation measures to be taken to minimize adverse impacts and to restore and preserve natural and beneficial values:

- 1. Not implementing the proposed action in the 100-year floodplain. Doing so would significantly inhibit the program's rehabilitation and reconstruction activities given that structures in the 100-year floodplain are significantly more likely to experience flood damage, in addition to preventing the program from addressing the housing needs of the most vulnerable and disproportionally impacted residents of South Carolina.
- 2. Commissioning infrastructure projects to achieve community-wide flood protection. It may take many years to study, design and implement such projects which does not accomplish the Program's goal to primarily consider and meet the unmet housing recovery needs of these communities. Such projects can be cost-prohibitive and typically offer only limited flood protection to a finite area and number of structures.
- 3. Exclusively implement acquisition of damaged structures in the 100-year floodplain for demolition and conversion to green space to the exclusion of repair, reconstruction and replacement. This would further reduce the availability and affordability of housing stock for the most vulnerable populations within the community. Most of these residents would continue to live in the SFHA, in damaged, unsafe, and unsanitary housing. The program has opted to include this alternative within its project activities, as a means of offering assistance for properties that might otherwise not be eligible for assistance while simultaneously reducing future flood risk.
- 4. Relocating all projects outside of the 100-year floodplain. This is exorbitantly expensive and would vastly increase the cost of each individual housing project, thereby drastically reducing the number of projects the program could potentially fund. SCDRO has opted to allow this alternative in very limited circumstances, to be considered on a case-by-case basis when an applicant may be unable to receive a replacement MHU.
- 5. The most practicable alternative for most applicants is to implement the proposed action (repair, reconstruct, or replace single-family housing) in the 100-year floodplain with hazard mitigation requirements. This will be in compliance with state and local floodplain protection procedures. All rehabilitation projects will comply with the current HUD Housing Quality Standards (HQS). Construction methods that emphasize quality, durability, energy efficiency, sustainability, and mold resistance will be implemented. All rehabilitation, reconstruction, and new construction will be designed to incorporate principles of sustainability, including water and energy efficiency, resilience, and mitigation against the impact of future disasters, with the implementation of home construction standards. All residential structures located in the 100-year floodplain that receive assistance for new construction, repair of substantial damage, or substantial improvement, must be elevated with the lowest floor, including the basement, at least two feet above the 1-percent annual floodplain. Residential structures with no dwelling units and no residents below two feet above the 1-percent annual floodplain. The owners of all properties in the 100-year floodplain, will be required to obtain and maintain flood insurance and are

required to notify prospective future owners of the requirement to maintain flood insurance regardless of the transfer of ownership. Additionally, SCDRO will implement resilient practices to ensure the viability, durability and accessibility of replacement mobile homes.

SCDRO has reevaluated the alternatives to building in the floodplain and has determined that while alternative five is the most practicable alternative, when feasible, alternatives 3 and 4 will be offered. Environmental files that document compliance with steps 3 through 6 of Executive Order 11988, are available for public inspection, review and copying upon request at the South Carolina Disaster Recovery Office, located at 632 Rosewood Drive, Columbia, SC 29201 or online at https://admin.sc.gov/SCDRO/HUDdocs and may be examined or copied weekdays between 9:00 A.M. and 5:00 P.M.

There are three primary purposes for this final floodplain notice. First, people who may be affected by activities in floodplains and those who have an interest in the protection of the natural environment should be given an opportunity to express their concerns and provide information about these areas. Second, an adequate public notice program can be an important public educational tool. The dissemination of information and request for public comment about floodplains can facilitate and enhance Federal efforts to reduce the risks and impacts associated with the occupancy and modification of these special areas. Third, as a matter of fairness, when the Federal government determines it will participate in actions taking place in floodplains, it must inform those who may be put at greater or continued risk.

FINDING OF NO SIGNIFICANT IMPACT

The SCDRO has determined that the project will have no significant impact on the human or natural environment. Therefore, an Environmental Impact Statement under the National Environmental Policy Act of 1969 (NEPA) is not required. Additional project information is contained in the Environmental Review Record (ERR) on file at the South Carolina Disaster Recovery Office, located at 632 Rosewood Drive, Columbia, SC 29201 or online at https://admin.sc.gov/SCDRO/HUDdocs and may be examined or copied weekdays between 9:00 A.M. and 5:00 P.M.

PUBLIC COMMENTS

The proposed project will provide urgently needed safe and sanitary housing to residents impacted by Hurricane Florence, a Presidentially Declared Disaster. Therefore, as provided by federal regulations at 24 CFR 58.33(b), SCDRO is publishing the combined Finding of No Significant Impact and Notice of Intent to Request Release of Funds prior to the submission of the RROF to HUD. Any individual, group, or agency may submit written comments on these notices or the ERR to the South Carolina Office of Resilience, Disaster Recovery Office (SCDRO). Comments may be submitted to the attention of Eric Fosmire, Legal Director at SCDRO, 632 Rosewood Drive, Columbia, SC 29201, or by email at eric.fosmire@admin.sc.gov. All comments received by March 18, 2021 will be considered by the SCDRO prior to authorizing submission of a request for release of funds. Comments should specify which Notice they are addressing.

ENVIRONMENTAL CERTIFICATION

The South Carolina Office of Resilience, Disaster Recovery Office (SCDRO) certifies to HUD that Eric Fosmire, in his capacity as Legal Director at SCDRO, consents to accept the jurisdiction of the Federal Courts if an action is brought to enforce responsibilities in relation to the environmental review process and that these responsibilities have been satisfied. HUD's approval of the certification satisfies its responsibilities under NEPA and related laws

and authorities and allows the South Carolina Office of Resilience, Disaster Recovery Office (SCDRO) to use Program funds.

OBJECTIONS TO RELEASE OF FUNDS

The proposed project will provide urgently needed safe and sanitary housing to residents impacted by Hurricane Florence, a Presidentially Declared Disaster. Therefore, as provided by federal regulations at 24 CFR 58.33(b), SCDRO is publishing the combined Finding of No Significant Impact and Notice of Intent to Request Release of Funds prior to the submission of the RROF to HUD. HUD will accept objections to its release of funds and the SCDRO's certification for a period of fifteen days following the anticipated submission date or its actual receipt of the request (whichever is later) only if they are on one of the following bases: (a) the certification was not executed by the Certifying Officer of the SCDRO; (b) the SCDRO has omitted a step or failed to make a decision or finding required by HUD regulations at 24 CFR part 58; (c) the grant recipient or other participants in the development process have committed funds, incurred costs or undertaken activities not authorized by 24 CFR Part 58 before approval of a release of funds by HUD; or (d) another Federal agency acting pursuant to 40 CFR Part 1504 has submitted a written finding that the project is unsatisfactory from the standpoint of environmental quality. Objections must be prepared and submitted in accordance with the required procedures (24 CFR Part 58, Sec. 58.76) and shall be addressed to Aaron B. Gagné, Disaster Recovery and Special Issues Division, CPD, HUD; 1835 Assembly Street, 13th Floor, Columbia, SC 29201-2460 or via email to Aaron.B.Gagne@hud.gov. Potential objectiors should contact HUD to verify the actual last day of the objection period.

Certifying Officer: Eric Fosmire, Legal Director, South Carolina Office of Resilience, Disaster Recovery Office

Aviso Final Combinado y Explicación Pública de Actividades Propuestas para Proyectos Ubicados en Zonas de Inundación de 100 Años Junto con el Hallazgo de Ningún Impacto Significativo y Aviso de Intención de Solicitar la Liberación de Fondos Condado de Marlboro

Marzo 3, 2021

Oficina de resiliencia de Carolina del Sur, Oficina de recuperación ante desastres Naturales (SCDRO) 632 Rosewood Drive Columbia, Carolina del Sur, 29201

Estos avisos deberán satisfacer tres requisitos de procedimientos separados pero relacionados para las actividades que realizará la Oficina de resiliencia de Carolina del Sur, Oficina de recuperación ante desastres naturales (SCDRO). Las actividades propuestas ayudarán a los residentes del condado de Marlboro afectados por el Huracán Florence, un desastre declarado presidencialmente.

SOLICITUD DE LIBERACIÓN DE FONDOS

En o alrededor de Marzo 19, 2021, el SCDRO enviará una solicitud al Departamento de Vivienda y Desarrollo Urbano (HUD, por sus siglas en inglés) para la liberación de fondos de la Subvención de Desarrollo Comunitario para la recuperación en casos de desastre (CDBG-DR, por sus siglas en inglés) bajo el Título I de la Ley de Vivienda y Desarrollo Comunitario de 1974 (42 USC 5301 et seq.), Según enmendada y aprobada por la Ley de Apropiaciones Suplementarias para Alivio de Desastres, 2018 (Pub. L. 115-254) y la Ley de Apropiaciones Adicionales para Alivio de Desastres, 2019 (Pub. L. 116-20), para emprender un proyecto conocido como Programa de Vivienda Unifamiliar del Huracán Florence (Subvenciones HUD CDBG-DR B-19-DV-45-0001 / B-19-DV-45-0002) con el propósito de reparación / rehabilitación, reconstrucción, reemplazo y adquisición / compra de vivienda unifamiliar. SCDRO ha asignado un estimado de \$72,075,000 en fondos para el Programa de Vivienda Unifamiliar del Huracán Florence en un área de ocho (8) condados. De acuerdo con el requisito de gastar el 80% (\$57.660.000) de los fondos en los condados más afectados y en dificultades (Marion, Horry y Dillon), SCDRO estima que se gastarán \$2,883,000 en fondos CDBG-DR en actividades del programa en el condado de Marlboro.

AVISO FINAL Y EXPLICACIÓN PÚBLICA DE UNA ACTIVIDAD PROPUESTA EN ZONAS DE INUNDACIÓN DE 100 AÑOS

Esto es para notificar que la SCDRO ha realizado una evaluación según lo requiere la orden ejecutiva 11988, de acuerdo con las regulaciones de HUD en CFR 55.20 Subparte C Procedimientos para tomar determinaciones sobre el manejo de zonas de inundación. La actividad está financiada por el Programa de Vivienda Unifamiliar del Huracán Florence bajo las subvenciones B-19-DV-45-0001 y B-19-DV-45-0002 del HUD. Los proyectos propuestos están ubicados en sitios dispersos que aún no se han identificado en el condado de Marlboro. El proyecto ayudará a las familias más vulnerables en sus esfuerzos de recuperación, satisfaciendo sus necesidades de vivienda mediante la reparación / rehabilitación de viviendas unifamiliares existentes (1-4 unidades); reemplazo de Unidades de Vivienda Prefabricadas (MHU) dañadas; reconstrucción de viviendas unifamiliares (de 1 a 4 unidades) construidas en una infraestructura en madera y dañadas por el desastre; asistencia limitada para la reubicación caso por caso; reparación de alquiler de viviendas unifamiliares (1-4 unidades); y adquisición / compra. Si el programa se esfuerza por financiar tantos proyectos elegibles como lo permitan los fondos, las estimaciones actuales indican que el programa financiará aproximadamente 500 proyectos de reparación / reemplazo / reconstrucción de viviendas unifamiliares, 15 proyectos de reparación de alquiler y 50 adquisiciones de propietarios de viviendas en ocho (8) condados área, incluido el condado de Marlboro.

Aunque las propiedades residenciales que han sido desarrolladas y están ubicadas en la zona de inundación de 100 años generalmente no contribuyen significativamente a la función y el valor de las zonas de inundación naturales, debido al extenso desarrollo de las zonas de inundación, no es raro que haya zonas de inundación naturales en las proximidades, o incluso adyacentes a áreas desarrolladas. Las zonas de inundación naturales brindan beneficios reduciendo el riesgo a inundaciones al disminuir la escorrentía pluvial y almacenar y transportar el agua de la inundación. Las zonas de inundación naturales también brindan otros beneficios de considerable valor económico, social y ambiental, como la protección del hábitat de los peces y la vida silvestre, el control natural de las inundaciones y la erosión, el mantenimiento de la calidad del agua superficial, la descarga o recarga del agua subterránea, la productividad biológica y oportunidades recreativas de mayor calidad (pescas, observación de aves, paseos en bote, etc.). Según los datos de peligro de inundación nacional de FEMA, aproximadamente 63,591 acres (20.4%) de tierra en el condado de Marlboro, Carolina del Sur, se encuentra dentro de la zona de inundación de 100 años también conocida como el área de peligro de inundación especial (SFHA). Las actividades del proyecto propuesto se limitarán a áreas previamente perturbadas en propiedades y ocurrirán en sitios residenciales despiertos previamente desarrollados en todo el condado de Marlboro, Carolina de Sur.

La SCDRO ha considerado las siguientes alternativas y medidas de mitigación que se deben tomar para minimizar los impactos adversos y restaurar y preservar los valores naturales:

- 1. No implementar las acciones propuestas en zonas de inundación de 100 años. Hacerlo inhibiría significativamente las actividades de rehabilitación y reconstrucción del programa, dado que las estructuras en las zonas de inundación de 100 años tienen muchas más probabilidades de sufrir daños por inundaciones, además de evitar que el programa aborde las necesidades de vivienda de los residentes más vulnerables y afectados de manera desproporcionada de Carolina del Sur.
- 2. Proponer proyectos de infraestructura para lograr protección contra inundaciones en toda la comunidad. Puede que tome muchos el estudiar, diseñar e implementar tales proyectos y no lograrían la meta del programa que es considerar y satisfacer principalmente las necesidades de recuperación de viviendas insatisfechas de estas comunidades. Dichos proyectos pueden tener un costo prohibitivo y, por lo general, solo ofrecen una protección limitada contra inundaciones en un área finita y en un número de estructuras.
- 3. Implementar exclusivamente la adquisición de estructuras dañadas por las zonas de inundación de 100 años para su demolición y conversión a espacios verdes con exclusión de reparación, reconstrucción y reemplazo. Esto reduciría aún más la disponibilidad y asequibilidad del parque de viviendas para las poblaciones más vulnerables dentro de la comunidad. La mayoría de estos residentes seguirían viviendo en la SFHA, en viviendas dañadas, inseguras e insalubres. El programa ha optado por incluir esta alternativa dentro de las actividades de su proyecto, como un medio de ofrecer asistencia para propiedades que de otro modo no serían elegibles para recibir asistencia y al mismo tiempo reducir el riesgo de inundaciones futuras.
- 4. Reubicar todos los proyectos fuera de la zona de inundación de 100 años. Esto es exorbitantemente caro y aumentaría enormemente el costo de cada proyecto de vivienda individual, reduciendo así drásticamente la cantidad de proyectos que el programa podría financiar. La SCDRO ha optado por permitir que esta alternativa en circunstancias muy limitadas se considere caso por caso cuando un solicitante no pueda recibir una MHU de reemplazo.
- 5. La alternativa más practicable para la mayoría de los solicitantes es implementar la acción propuesta (reparar, reconstruir o reemplazar viviendas unifamiliares) en la zona de inundación de 100 años con requisitos de mitigación de peligros. Esto cumplirá con los procedimientos de protección de llanuras de inundación estatales y locales. Todos los proyectos de rehabilitación cumplirán con los Estándares de Calidad de Vivienda (HQS, por sus siglas en inglés) actuales de HUD. Se implementarán métodos de construcción que enfatizan la calidad, durabilidad, eficiencia energética, sustentabilidad y resistencia al

moho. Toda la rehabilitación, reconstrucción y nueva construcción se diseñará para incorporar principios de sostenibilidad, incluida la eficiencia del agua y la energía, la resiliencia y la mitigación contra el impacto de desastres futuros, con la implementación de estándares de construcción de viviendas. Todas las estructuras residenciales ubicadas en la llanura aluvial de 100 años que reciben asistencia para nuevas construcciones, reparación de daños sustanciales o mejoras sustanciales, deben elevarse con el piso más bajo, incluido el sótano, al menos dos pies por encima de la elevación anual de la llanura aluvial del 1 por ciento. Las estructuras residenciales sin unidades de vivienda y sin residentes por debajo de dos pies por encima de la llanura de inundación anual del 1 por ciento, deben estar elevadas o protegidas contra inundaciones hasta al menos dos pies por encima de la llanura de inundación anual del 1 por ciento. Los propietarios de todas las propiedades en la llanura aluvial de 100 años deberán obtener y mantener un seguro contra inundaciones y deben notificar a los futuros propietarios sobre el requisito de mantener un seguro contra inundaciones independientemente de la transferencia de propiedad. Además, SCDRO implementará prácticas resilientes para garantizar la viabilidad, durabilidad y accesibilidad de las casas móviles de reemplazo.

SCDRO ha reevaluado las alternativas a la construcción en las zonas de inundación y ha determinado que si bien la alternativa cinco es la alternativa más practicable, cuando sea factible, se ofrecerán las alternativas 3 y 4. Los archivos ambientales que documentan el cumplimiento de los pasos 3 a 6 de la Orden Ejecutiva 11988, están disponibles para inspección pública, revisión y copia a solicitud en la Oficina de Recuperación por Desastre de Carolina del Sur, ubicada en 632 Rosewood Drive, Columbia, SC 29201 o en línea en https://admin.sc.gov/SCDRO/HUDdocs y puede ser examinado o copiado entre semana entre las 9:00 a.m. y 5:00 P.M.

Hay tres propósitos principales para este aviso final. En primer lugar, las personas que puedan verse afectadas por las actividades en las zonas de inundación y aquellas que tengan interés en la protección del medio ambiente natural tendrán la oportunidad de expresar sus preocupaciones y proporcionar información sobre estas áreas. Se anima a que personas ofrezcan sitios alternativos fuera de la zona de inundación, métodos alternativos para cumplir el mismo propósito del proyecto propuesto y métodos para minimizar y mitigar los impactos. En segundo lugar, un programa de notificación publica adecuado puede ser una herramienta educativa publica importante. La difusión de información y la solicitud de comentarios del público sobre las zonas de inundación pueden facilitar y mejorar los esfuerzos federales para reducir los riesgos e impactos asociados con la ocupación y modificación de estas áreas especiales. En tercer lugar, como cuestión de justicia, cuando el gobierno federal determina que participará en las acciones que se llevarán a cabo en zonas de inundación, deberán informar a quienes puedan correr un riesgo mayor o continuo.

AUSENCIA DE IMPACTO SIGNIFICATIVO

La SCDRO ha determinado que el proyecto no tendrá un impacto significativo a el medio ambiente humano o natural. Por lo tanto, no se requiere una Declaración de Impacto Ambiental bajo la Ley de Política Ambiental Nacional de 1969 (NEPA). Información adicional del proyecto se encuentra en el Registro de Revisión Ambiental (ERR, por sus signas en inglés) archivado en la Oficina de Recuperación por Desastre de Carolina del Sur, ubicada en 632 Rosewood Drive, Columbia, SC 29201 o en línea en https://admin.sc.gov/SCDRO/HUDdocs y puede ser examinado o copiado entre semana entre las 9:00 a.m. y 5:00 P.M.

COMENTARIOS PÚBLICOS

El proyecto propuesto proporcionará viviendas seguras e higiénicas que se necesitan con urgencia a los residentes afectados por el huracán Florence, un desastre declarado presidencialmente. Por lo tanto, según lo

dispuesto por las regulaciones federales en 24 CFR 58.33 (b), El SCDRO está publicando el Hallazgo de Impacto No Significativo combinado con el Aviso de Intención de Solicitar Liberación de Fondos (RROF, por sus siglas en inglés), simultáneamente con la presentación del RROF al HUD. Cualquier individuo, grupo o agencia puede enviar comentarios por escrito sobre estos avisos o el ERR a la Oficina de Resiliencia de Carolina del Sur, Oficina de recuperación ante desastres Naturales (SCDRO). Los comentarios pueden enviarse a la atención de Eric Fosmire, Director Legal de SCDRO, 632 Rosewood Drive, Columbia, SC 29201, o por correo electrónico a eric.fosmire@admin.sc.gov. Todos los comentarios recibidos antes de Marzo 18, 2021 serán considerados por el SCDRO antes de autorizar la presentación de una solicitud de liberación de fondos. Los comentarios deben especificar a qué Aviso se dirigen.

CERTIFICACIÓN AMBIENTAL

La Oficina de Resiliencia de Carolina del Sur, Oficina de recuperación ante desastres Naturales (SCDRO) certifica a HUD que Eric Fosmire, en su calidad de Director Legal de SCDRO, consiente en aceptar la jurisdicción de los Tribunales Federales si se inicia una acción para hacer cumplir las responsabilidades en relación con el proceso de revisión ambiental y que se hayan cumplido estas responsabilidades. La aprobación de la certificación por parte de HUD satisface sus responsabilidades según la NEPA y las leyes y autoridades relacionadas y permite que la Oficina de Resiliencia de Carolina del Sur, Oficina de recuperación ante desastres Naturales (SCDRO) utilice los fondos del Programa.

OBJECIONES A LA LIBERACIÓN DE FONDOS

El proyecto propuesto proporcionará viviendas seguras e higiénicas que se necesitan con urgencia a los residentes afectados por el huracán Florence, un desastre declarado presidencialmente. Por lo tanto, según lo dispuesto por las regulaciones federales en 24 CFR 58.33 (b), el SCDRO está publicando el Hallazgo de Impacto No Significativo combinado y el Aviso de Intención de Solicitar Liberación de Fondos simultáneamente con la presentación del RROF al HUD. HUD aceptará objeciones a su liberación de fondos y la certificación del SCDRO por un período de quince días después de la fecha de presentación anticipada o su recepción real de la solicitud (lo que sea posterior) solo si se basan en una de las siguientes bases: (a) la certificación no fue ejecutada por el Oficial Certificador del SCDRO; (b) el SCDRO ha omitido un paso o no ha tomado una decisión o hallazgo requerido por las regulaciones de HUD en 24 CFR parte 58; (c) el beneficiario de la subvención u otros participantes en el proceso de desarrollo han comprometido fondos, incurrido en costos o realizado actividades no autorizadas por 24 CFR Parte 58 antes de la aprobación de una liberación de fondos por parte de HUD; o (d) otra agencia federal que actúa en conformidad con el 40 CFR Parte 1504 ha presentado una conclusión por escrito de que el proyecto no es satisfactorio desde el punto de vista de la calidad ambiental. Las objeciones deben prepararse y presentarse de acuerdo con los procedimientos requeridos (24 CFR Parte 58, Sec. 58.76) y deben dirigirse a Aaron B. Gagné, División de Recuperación de Desastres y Asuntos Especiales, CPD, HUD; 1835 Assembly Street, 13th Floor, Columbia, SC 29201-2460 o por correo electrónico a Aaron.B.Gagne@hud.gov. Los posibles objetores deben comunicarse con HUD para verificar el último día real del período de objeción.

Oficial de certificación: Eric Fosmire, Director legal, Oficina de resiliencia de Carolina del Sur, Oficina de recuperación ante desastres Naturales.

Marlboro County: Agency Distribution List & Record of Comments

Agency Distribution List

The following agencies received a letter and the combined Final Floodplain, FONSI, NOI-RROF Notices for Chesterfield and Marlboro Counties as published on March 3, 2021.

RESOURCE TOPIC	CONTACT INFO
AIR QUALITY	Michael Shroup, Director Division of Compliance Management Bureau of Air Quality, DHEC 2600 Bull Street Columbia, SC 29201 shroupmd@dhec.sc.gov
AIRPORT HAZARDS	Steven Hicks, Division Manager FAA Southern Region, Airports Division – Suite 540 1701 Columbia Avenue College Park, GA 30337 steven.hicks@faa.gov
COASTAL BARRIERS	Katie Niemi, Coastal Barriers Coordinator U.S. Fish and Wildlife Service Division of Habitat and Resource Conservation 4401 N. Fairfax Drive, Room 860 Arlington, VA 22203 katle_niemi@fws.gov
COASTAL ZONE	Chris Stout, Manager Coastal Zone Consistency Section Ocean & Coastal Resource Management, DHEC 1362 McMillan Avenue, Suite 400 Charleston, SC 29405 stoutcm@dhec.sc.gov
ENDANGERED SPECIES	Mark A. Caldwell, Deputy Field Supervisor South Carolina Ecological Services Field Office Department of the Interior - U.S. Fish and Wildlife Service 176 Croghan Spur Road, Suite 200 Charleston, SC 29407 charleston_regulatory@fws.gov; mark_caldwell@fws.gov
EPA / ENVIRONMENTAL JUSTICE	Tami Thomas-Burton U.S. Environmental Protection Agency, Region IV 61 Forsyth Street Atlanta, GA 30303 thomas-burton,tami@epa.gov
FARMLAND	Ann English, State Conservationist United States Department of Agriculture Strom Thurmond Federal Building 1835 Assembly Street, Room 950 Columbia, SC 29201 ann.english@sc.usda.gov

Marlboro County: Agency Distribution List & Record of Comments

FLOODPLAIN MANAGEMENT & INSURANCE (STATE)	Maria Cox, State Floodplain Coordinator SC Department of Natural Resources 1000 Assembly Street Columbia, SC 29201 CoxM@dnr.sc.gov
FLOODPLAIN MANAGEMENT & INSURANCE (FEDERAL)	Stephanie Everfield, Regional Environmental Officer Department of Homeland Security FEMA Regional Environmental Office 3003 Chamblee Tucker Road – Hollins Building Atlanta, GA 30341-4112 stephanie.everfield@dhs.gov
FLOODPLAIN MANAGEMENT & INSURANCE (MARLBORO CO)	Donald Hamilton, Floodplain Administrator Marlboro County Building Code/Permit Department P.O. Box 419 Bennettsville, SC 29512 dhamilton@marlborocounty.sc.gov
HAZARDOUS FACILITIES, CONTAMINATED SITES, UST	Van Keisler, P.G., Director Division of Compliance & Enforcement Bureau of Land and Waste Management, DHEC 2600 Bull Street Columbia, SC 29201 keisleev@dhec.sc.gov
HISTORIC PRESERVATION	Dr. W. Eric Emerson, Ph.D., State Historic Preservation Officer South Carolina Department of Archives and History 8301 Parklane Road Columbia, South Carolina 29233 EEmerson@scdah.sc.gov; JSylvest@scdah.sc.gov Dr. Wenonah G. Haire, Ph.D., Tribal Historic Preservation Office Catawba Indian Nation 1536 Tom Steven Road Rock Hill, SC 29730 wenonah.haire@catawba.com; bill.harris@catawbaindian.net
HUD FIELD OFFICE	Bradley S. Evatt, Director Community Planning and Development Disaster Recovery and Special Issues Division Strom Thurmond Federal Building 1835 Assembly Street – 13th Floor Columbia, SC 29201-2480 Via Aaron. B. Gagne @hud.gov
WATER QUALITY	Kristy Ellenberg, JD., Public Participation Coordinator Division of Water Quality Bureau of Water, DHEC 2600 Bull Street Columbia, SC 29201

ellenbke@dhec.sc.gov

Marlboro County: Agency Distribution List & Record of Comments

WETLANDS	Charleston District Office
	U.S. Army Corps of Engineers
	69 Haloed Avenue
	Charleston, SC 29403
	Cesac-rd-mail@usace.army.mil
WETLANDS	Tom McCoy, Field Supervisor
	Charleston Ecological Services Field Office
	176 Croghan Spur Road, Suite 200
	Charleston, SC 29407
	thomas mccoy@fws.gov; Cesac-rd-mail@usace.army.mil
WILD AND SCENIC RIVERS	Jeffery R. Duncan, Ph.D., Southeast Regional Fishery Ecologist
	Wild and Scenic Rivers Coordinator
	National Park Service
	535 Chestnut Street, Suite 207
	Chattanooga, TN 37402
	Jeff Duncan@nps.gov

Marlboro County: Agency Distribution List & Record of Comments

Record of Comments and Responses

The following comments were received in response to the Final Floodplain, FONSI, NOI-RROF Notices for Chesterfield and Marlboro Counties as published on March 3, 2021.

COMMENTOR	DATE / TIME	COMMENT	RESPONSE
Christopher M. Stout Manager, Coastal Zone Consistency Section S.C. Dept. of Health & Environmental Control	3/3/2021 7:11 AM	"Thank you for providing the notice of the proposed activities associated with federal funding assistance as the result of impacts from Hurricane Florence. Because the activities are located outside of the coastal zone for South Carolina, a review by our program would not be required and we do not have any	Acknowledged.
		comments at this time.	
		If you have any questions, please feel free to contact me."	

From: Fosmire, Eric
To: Karyn Desselle

Cc: <u>Dan Herrera; Shane Lucky; Lauren Poche; Erich Ortlieb</u>
Subject: RE: [External] FONSI, NOI-RROF Comments - Chesterfield, Marlboro

Subject: RE: [External] FONSI, NOI-RROF Com Date: Friday, March 19, 2021 11:04:44 AM

Karyn,

The draft record of comments re Chesterfield and Marlboro counties is correct. I received only the response for Mr. Stout as indicated. There were no other responses or comments.

Thanks,

Eric

Eric G. Fosmire

Legal Director | Disaster Recovery Office
The South Carolina Office of Resilience

632 Rosewood Drive, Columbia, SC 29201 803-822-9580

From: Karyn Desselle < Karyn. Desselle@hornellp.com>

Sent: Friday, March 19, 2021 11:27 AM

To: Fosmire, Eric < Eric. Fosmire@scor.sc.gov>

Cc: Dan Herrera <daniel.herrera@hornellp.com>; Shane Lucky <Shane.Lucky@hornellp.com>; Lauren Poche <Lauren.Poche@hornellp.com>; Erich Ortlieb <Erich.Ortlieb@hornellp.com>

Subject: [External] FONSI, NOI-RROF Comments - Chesterfield, Marlboro

Importance: High

Good morning Eric,

Attached please find a record of responses to the combined Notice for Final Floodplain, Finding of No Significant Impact and Intent to Request Release of Funds for Chesterfield and Marlboro Counties, received via email through 3/18/2021. If you would, please forward any additional comments or responses you may have received so that we may incorporate those as well, or confirm that there were none.

Best Regards,

Karyn Desselle

Manager, Government Services | HORNE

0: 225.755.9798 D: 225.341.6169 M: 225.931.7052

10000 Perkins Rowe, Suite 610 Bldg G, Baton Rouge, LA 70810

hornellp.com [gcc02.safelinks.protection.outlook.com] LinkedIn

[gcc02.safelinks.protection.outlook.com] Twitter [gcc02.safelinks.protection.outlook.com] Blog [gcc02.safelinks.protection.outlook.com]

Authorization to Use Grant Funds:



April 06, 2021

Eric Fosmire, Legal Director South Carolina Disaster Recovery Office 632 Rosewood Drive Columbia, South Carolina 29201

Mr. Fosmire:

SUBJECT: Removal of Environmental Grant Condition and Authority to Use Grant Funds

On March 19, 2021, our Office received your updated Request for Release of Funds (RROF) with the Affidavit and Certification indicating the environmental review for the following project has been completed:

PROJECT: The project will use CDBG-DR funding for single-family repair/rehabilitation, replacement, reconstruction, MHU relocation & acquisition/buyout on scattered sites throughout the state. Rehabilitation will involve repairing an existing stick-built, single-family structure (rental or owner-occupied) on a previously disturbed parcel, to HQS and current code and standards. All activities will be limited to the existing footprint of an extant structure, as well as elevation if and as required by NFIP and program guidelines. This is in response to the 2018 Hurricane Florence flood event and will be conducted in scattered sites throughout South Carolina in Chesterfield County and Marlboro County.

PROJECT AMOUNT: \$ 2,883,000 - Chesterfield County \$ 2,883,000 - Marlboro County

GRANT NUMBER: B-19-DV-45-0001 / B-19-DV-45-0002

In accordance with HUD regulations at 24 CFR Part 58, the RROF has been held for 15 days as required to allow the public to comment or object to the use of HUD funds in this project. No valid objections were received by HUD during this time frame. Based upon the review, this project is considered environmentally cleared and the grant condition requiring that this project be environmentally cleared before committing CDBG funds was removed on April 06, 2021. No further conditions are attached.

This letter and the enclosed Authority to Use Grant Funds (HUD-7015.16 form) should be placed in the Environmental Review Record (ERR) for each activity undertaken to show that the prescribed environmental review has been completed and the conditions satisfied. This clearance will remain in effect as long as the related environmental review is valid, and the scope of the activities remains unchanged. If you have any questions or need additional information, please contact Aaron Gagne at 803-765-5564 or aaron.b.gagne@hud.gov.

Sincerely.

Bradley S. Evatt, Director

STADLEY S. EVATT

Community Planning and Development

U. S. Department of Housing and Urban Development

Columbia Field Office Strom Thurmond Federal Building

1835 Assembly Street

www.hud.gov

Columbia, South Carolina 29201-2480

Enclosure

Authority to Use Grant Funds

U.S. Department of Housing and Urban Development Office of Community Planning and Development

To:	(name & address o	Grant Recipient &	name & title of Cl	nief Executive Officer
-----	-------------------	-------------------	--------------------	------------------------

Copy To: (name & address of SubRecipient)

Eric Fosmire, Legal Director South Carolina Disaster Recovery Office 632 Rosewood Drive Columbia, South Carolina 29201 803-822-9580

We received your Request for Release of Funds and Certification, form HUD-7015.15 on

3/19/2021

Your Request was for HUD/State Identification Number

B-19-DV-45-0001/B-19-DV-45-0002

All objections, if received, have been considered. And the minimum waiting period has transpired. You are hereby authorized to use funds provided to you under the above HUD/State Identification Number. File this form for proper record keeping, audit, and inspection purposes.

The environmental release date is April 06, 2021. The project will use CDBG-DR funding for single-family repair/rehabilitation, replacement, reconstruction, MHU relocation & acquisition/buyout on scattered sites throughout the state. Rehabilitation will involve repairing an existing stick-built, single-family structure (rental or owner-occupied) on a previously disturbed parcel, to HQS and current code and standards. All activities will be limited to the existing footprint of an extant structure, as well as elevation if and as required by NFIP and program guidelines. This is in response to the 2018 Hurricane Florence flood event and will be conducted in scattered sites throughout South Carolina in Chesterfield County and Marlboro County.

The following funds will be utilized in the following counties:

Chesterfield County: \$ 2,883,000 Marlboro County : \$ 2,883,000

Typed Name of Authorizing Officer

Bradley S. Evatt

Title of Authorizing Officer

Director, Community Planning and Development

Signature of Authorizing Officer

At Signature of Authorizing Officer

Date (mm/dd/yyyy)

04/06/2021

Previous editions are obsolete.

form HUD-7015.16 (2/94) ref. Handbook 6513.01

Site Specific Environmental Review Strategy

For the purposes or performing the required CDBG-DR environmental review, each single-family project (program activity) will be categorized as one of the following Proposed Actions:

Proposed Action 1: 'Rehabilitation' – Repair / rehabilitation of an existing stick-built, single-family structure (rental or owner-occupied) on a previously disturbed parcel. All activities will be limited to the existing footprint of the extant structure and associated utilities.

Proposed Action 2: 'Rehabilitation and Elevation' – Repair / rehabilitation and elevation of an existing stick-built, single-family structure on a previously disturbed parcel, as required by NFIP and program guidelines.

Proposed Action 3: 'MHU Replacement' – Replacement of an existing manufactured home on a previously disturbed parcel. MHU will be demolished/removed and a new MHU installed in the same location, within the disturbed area associated with the damaged structure.

Proposed Action 4: 'MHU Replacement and Elevation' – Replacement and elevation/structural reinforcement of an existing manufactured home on a previously disturbed parcel. MHU will be demolished/removed and a new MHU installed in the same location, within the disturbed area associated with the damaged structure. The new MHU will be elevated and/or installed with appropriate structural reinforcement, as required by NFIP and program guidelines.

Proposed Action 5: 'Stick-Built Reconstruction' – Reconstruction of an existing stick-built, single-family structure on a previously disturbed parcel. The damaged structure will be demolished, and a new structure will be constructed in the same location, within the disturbed area of the parcel associated with the damaged structure.

Proposed Action 6: 'Stick-Built Reconstruction and Elevation' – Reconstruction and elevation of an existing stick-built, single-family structure on a previously disturbed parcel. As required by NFIP or program guidelines, the new structure may be elevated. The damaged structure will be demolished, and a new elevated structure will be constructed in the same location, within the disturbed area of the parcel associated with the damaged structure. The structure will be elevated in accordance with NFIP and program guidelines.

Proposed Action 7: 'Acquisition/Buyout' – Acquisition/Buyout of damaged single-family properties within the 100-year floodplain. Once acquired and once all utilities have been secured, damaged structure(s) will be demolished, and the site will be cleared of all debris. Properties will then be converted to green space in perpetuity. This activity will be limited to properties located in the most impacted and distressed counties: Dillon, Horry, and Marion.

The following sections detail the steps to be performed when assessing each required review topic. The findings are recorded in the Site-Specific Review Checklist form. The Tier II Site-Specific Review Checklist and all supporting documentation is an integral part of the project's ERR and must be maintained in the file.

A. Airport Hazards

Siting of HUD - Assisted Projects in Runway Clear Zones at Civil Airports and Clear Zones and Accident Potential Zones at Military Airfields (24 CFR 51(d) and 24 CFR 58.6(d))

Regulatory Agencies Consulted

Federal Aviation Authority, Southern Region, Airports Division, Director

Regulatory Background and Broad Review Determination

Pursuant to 24 CFR 51.301 (c) [Title 24 Housing and Urban Development; Subtitle A Office of the Secretary, Department of Housing and Urban Development; Part 51 Environmental Criteria and Standards; Subpart D Siting of HUD Assisted Projects in Runway Clear Zones at Civil Airports and Clear Zones and Accident Potential Zones at Military Airfields, the term Civil Airport means "an existing commercial service airport as designated in the National Plan of Integrated Airport Systems prepared by the Federal Aviation Administration in accordance with section 504 of the Airport and Airway Improvement Act of 1982." 'Commercial service airports' are publicly owned airports with at least 2,500 annual enplanements and scheduled air carrier service (§47102(7)). Primary airports are a commercial service airport with more than 10,000 annual enplanements (§47102(16)). General Aviation Airports are public-use airports that do not have scheduled service or have less than 2,500 annual passenger boardings (49 USC 47102(8)). Reliever Airports are airports designated by the FAA to relieve congestion at Commercial Service Airports and to provide improved general aviation access to the overall community and may be publicly or privately-owned. Military airports include all active, military-owned and operated airport and airfields.

HUD policies prevent incompatible development around civil airports and military airfields. Federal Aviation Administration studies have determined that potential aircraft accident problems pose a significant hazard to projects located near airports and in the immediate area of the landing and approach zones where airplane crashes are most frequent or most likely to occur. On January 6, 1984, HUD published 24 CFR 51(d) entitled, "Siting of HUD Assisted Projects in Runway Clear Zones at Civil Airports and Clear Zones and Accident Potential Zones at Military Airfields" which provides guidance on the issue. Under these regulations, HUD assistance may not be used for projects involving new construction, substantial rehabilitation, acquisition of undeveloped land, or activities that would significantly prolong the physical or economic life of existing facilities that will be frequently used or occupied by people. The FAA Southern Region of Airports Division was contacted for comment regarding project compliance for activities related to Hurricane Florence in a letter dated January 26, 2021 (see Exhibit A-1). No response was received.

Based on a review of National Plan of Integrated Airport Systems (2021-2025) and Federal Aviation Authority data on airports, there are six (6) civil airports, and five (5) military airfields in South Carolina, one of which is joint use (civil and military) (see Table A-1). Several of the counties within the program area abut the State of North Carolina; thus, the civil and military airports in neighboring North Carolina were evaluated as well (see Table A-2). It has been determined that there are no civil or military airports in Marlboro County nor are there any civil airports within 2,500 feet, or military airfields within 15,000 feet of any area of Marlboro County; therefore, the review of airport hazards is concluded at the Tier I Broad Review level.

Table A-1. Civil and Military Airports in South Carolina

COUNTY	AIRPORT	TYPE
LEXINGTON	Columbia Metropolitan	Civil
FLORENCE	Florence Regional	Civil
GREENVILLE & SPARTANBURG	Greenville Spartanburg International	Civil
BEAUFORT	Hilton Head	Civil
HORRY	Myrtle Beach International	Civil
CHARLESTON	Charleston AFB/International	Joint Use
RICHLAND	McEntire Joint National Guard Base	Military
BEAUFORT	MCAS Beaufort	Military
ORANGEBURG	North Air Force Auxillary field	Military
SUMTER	Shaw Air Force Base	Military

Table A-2. Civil and Military Airports in neighboring areas of North Carolina

COUNTY	AIRPORT	TYPE
MECKLENBURG	Charlotte/Douglas International	Civil
FAYETTEVILLE	Fayetteville Regional	Civil
HANOVER	Wilmington International	Civil
SCOTLAND	Mackall Army Airfield	Military

Site-Specific Review Process

There are no civil or military airports in Marlboro County nor are there any civil airports within 2,500 feet, or military airfields within 15,000 feet of any area of Marlboro County (see Map A-1), therefore, for projects located within Marlboro County, the site-specific review checklist will document that the review was concluded at the Tier I level.

Where airports do exist, each housing project will be reviewed to determine whether it is located within 2,500 feet of a civil airport or 15,000 feet of a military airfield.

- If no portion of the project parcel lies within 2,500 feet of a civil airport or within 15,000 feet of a military airfield then this finding will be documented on the site-specific review checklist, supported by a map showing the project location relative to the airport, as necessary.
- If any portion of the project parcel lies within 2,500 feet of a civil airport or within 15,000 feet of a military airfield but through calculations, maps or written confirmation from the airport operator, the proposed action site is demonstrated to be outside all Runway Clear Zones and Accident Potential Zones, then the project may proceed by documenting the finding on the site-specific review checklist with supporting maps and/or documentation, as appropriate.
- For homes located within the RPZ/CZ or APZ, HUD assistance may not be used if the project involves new construction, substantial rehabilitation, acquisition of undeveloped land, or activities that would

significantly prolong the physical or economic life of the existing facility if frequently used or occupied by people.

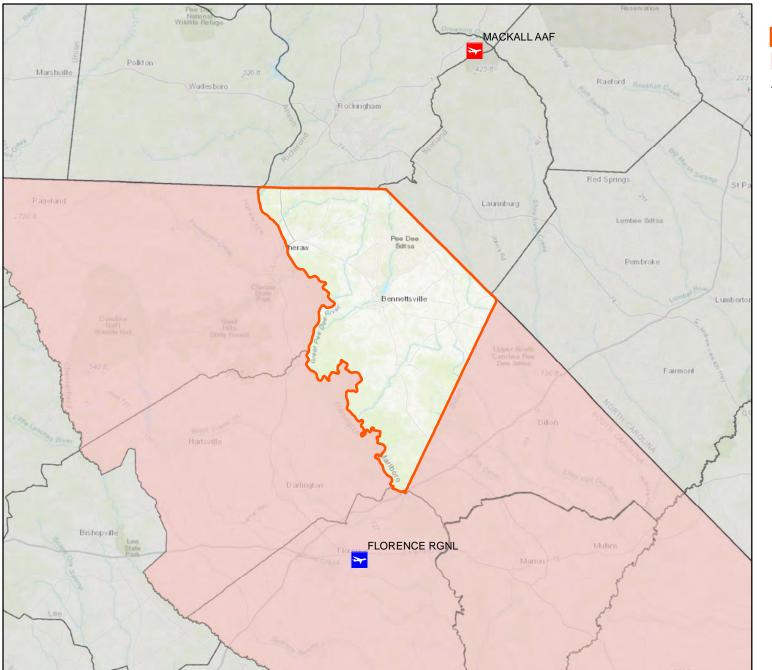
- If the project is acquisition of developed property for conversion to greenspace, written documentation is to be obtained from the airport operator assuring the project site will not be acquired or purchased in the future as part of a clear zone acquisition program. This will be documented on the site-specific review checklist with supporting documentation, as appropriate.
- If a project is minor rehabilitation in an RPZ/CZ, a written notice will be provided to owners/prospective buyers informing them of the potential hazards from airplane accidents as well as the potential for the property to be purchased as part of an airport expansion project. This will be documented on the site-specific review checklist with supporting documentation, as appropriate.
- If the project is minor rehabilitation in an APZ, the project will be reviewed for consistency with Department of Defense (DOD) Land Use Compatibility Guidelines. Proposed projects must be a compatible land use to proceed. This determination will be documented on the site-specific review checklist with supporting documentation, as appropriate.

Projects that do not meet these criteria will not be eligible for assistance unless the airport operator indicates that there is no concern with the project proceeding and the Certifying Officer provides an exception per 24 CFR 51.304(a)(1). If this occurs, it will be entered into the project file and documented on the site-specific review checklist.

Map A-1. Airports - Marlboro County Hurricane Florence Single-Family Housing Program







County Boundary Study Area


Airports

Civilian

Joint Use

Military





Nearest Civilian Airport: Florence Regional

Distance from County Boundary: 47844.61 ft.

Nearest Military Airport: Mackall Army Airfield

Distance from County Boundary: 99722.82 ft.

Exhibit A-1. Letter to the Federal Aviation Authority, Southern Region, Airports Division



South Carolina Disaster Recovery Office Office of Resilience Benjamin I. Duncan II, Program Director 632 Rosewood Drive Columbia, South Carolina 29201 803.896.4068

803.771.2887 Fax

Date: January 26, 2021

To: Mr. Steven Hicks, Division Manager

FAA Southern Region, Airports Division - Suite 540

1701 Columbia Avenue College Park, GA 30337

Re: South Carolina Office of Resilience, Disaster Recovery Office (SCDRO) Hurricane Florence

Single-Family Housing Program

Dear Mr. Hicks:

The State of South Carolina received a Community Development Block Grant Disaster Recovery (CDBG-DR) allocation from Housing and Urban Development (HUD), under the 2018 and 2019 Supplemental Appropriations for Disaster Relief Acts in response to Hurricane Florence. In September 2018, South Carolina was impacted by hurricane storm surge, high winds, tornados and flash flooding from Hurricane Florence as it made landfall near Wrightsville Beach, North Carolina Sept. 14, 2018 as a Category 1 hurricane. After landfall, Florence stalled briefly and then began a slow southwestward track over South Carolina as it weakened to a tropical storm, bringing tropical storm force wind gusts and heavy rains to eastern parts of the state. Nearly half of the state of South Carolina experienced prolonged power outages, flooding and other obstacles in the days and weeks that followed Hurricane Florence; however, the storm's impacts were most acutely felt east of Interstate 95 and north of Interstate 26, where significant flooding, hurricane force winds, tornadoes and coastal storm surges claimed four lives and caused extensive damage to infrastructure, homes, and businesses; resulting in eight (8) counties being eligible for Individual Assistance under the Presidential disaster declaration FEMA DR-4394 issued September 16, 2018. To assist the most vulnerable populations in their recovery efforts, the State has developed a housing program to meet the housing needs as identified through the unmet needs assessment and is proposing to use CDBG-DR funds to implement the Hurricane Florence Single-Family Housing Program.

The South Carolina Office of Resilience, Disaster Recovery Office (SCDRO) is the responsible entity for completing the federally required environmental review in accordance with 24 CFR Part 58. To that end, SCDRO is preparing a Tiered Environmental Review in accordance with the National Environmental Policy Act (NEPA) requirements, and as a means of establishing and documenting the process that will be utilized to conduct site-specific environmental reviews, as individual project locations are identified, Pursuant to this process, we are notifying your agency of the intended purpose and proposed activities to be undertaken by the Hurricane Florence Single-Family Housing Program, so that you may review and provide feedback on the process SCDRO is proposing to meet 24 CFR Part 51 Subpart D Airport Hazards standards/requirements.

The Housing Program's goal is to provide housing that is safe, sanitary and secure. SCDRO will accomplish this goal through the housing program, focusing on single family home repair / rehabilitation of stick-built and manufactured housing units, reconstruction of stick-built homes, replacement of manufactured homes, and strategic buyouts (further described below). SCDRO will prioritize assistance based on social vulnerability factors as outlined in the South Carolina Hurricane Florence Action Plan. The Program will assist owners of single-family properties in the eight (8) disaster declared counties: Chesterfield, Darlington, Dillon, Florence, Georgetown, Horry, Marlboro and Marion. While the program strives to fund as many eligible projects as funding will allow, current estimates indicate that the program will fund approximately 500 single-family repair / replacement / reconstruction projects, 15 rental repair projects and 50 homeowner buyouts across all eight (8) counties.

Housing Program Activities*

- 1. Repair/Rehabilitation of existing single-family housing (stick-built or manufactured)
- 2. Replacement of damaged Manufactured Housing Units (MHUs) deemed unrepairable
- 3. Reconstruction of stick-built single-family homes deemed unrepairable
- 4. Limited Relocation Assistance (to be considered on a case-by-case basis)
- 5. Repair of stick-built single-family (1-4 unit) rental properties
- 6. Acquisition/Buyout and conversion to green space

*During the execution of these activities, as needed and appropriate, there will be the identification of opportunities for mitigation enhancement measures, improvement of resilience, ancillary improvements such as elevation and access ramps, and assistance to applicants in completing program applications.

For the purposes of performing the required CDBG-DR environmental review, each single-family project (program activity) will be categorized as one of the following Proposed Actions:

Proposed Action 1: 'Rehabilitation' - Repair / rehabilitation of an existing stick-built, single-family structure (rental or owner-occupied) on a previously disturbed parcel. All activities will be limited to the existing footprint of the extant structure and associated utilities.

Proposed Action 2: 'Rehabilitation and Elevation' – Repair / rehabilitation and elevation of an existing stick-built, single-family structure on a previously disturbed parcel, as required by NFIP and program guidelines.

Proposed Action 3: 'MHU Replacement' – Replacement of an existing manufactured home on a previously disturbed parcel. MHU will be demolished/removed and a new MHU installed in the same location, within the disturbed area associated with the damaged structure.

Proposed Action 4: 'MHU Replacement and Elevation' – Replacement and elevation/structural reinforcement of an existing manufactured home on a previously disturbed parcel. MHU will be demolished/removed and a new MHU installed in the same location, within the disturbed area associated with the damaged structure. The new MHU will be elevated and/or installed with appropriate structural reinforcement, as required by NFIP and program guidelines.

Proposed Action 5: 'Stick-Built Reconstruction' — Reconstruction of an existing stick-built, single-family structure on a previously disturbed parcel. The damaged structure will be demolished, and a new structure will be constructed in the same location, within the disturbed area of the parcel associated with the damaged structure.

Proposed Action 6: 'Stick-Built Reconstruction and Elevation' – Reconstruction and elevation of an existing stick-built, single-family structure on a previously disturbed parcel. As required by NFIP or program guidelines, the new structure may be elevated. The damaged structure will be demolished, and a new elevated structure will be constructed in the same location, within the disturbed area of the parcel associated with the damaged structure. The structure will be elevated in accordance with NFIP and program guidelines.

Proposed Action 7: 'Acquisition/Buyout' – Acquisition/Buyout of damaged single-family properties within the 100-year floodplain. Once acquired and once all utilities have been secured, damaged structure(s) will be demolished, and the site will be cleared of all debris. Properties will then be converted to green space in perpetuity. This activity will be limited to properties located in the most impacted and distressed counties: Dillon, Horry, and Marion.

Review Process

If there are no civil or military airports in or within 2,500 feet, or military airfields within 15,000 feet of a program county, the site-specific review checklist will document that the review was concluded at the Tier I level without the need to review each project site within that county. If this is not the case, each housing project site within that county will be reviewed to determine whether it is located within 2,500 feet of a civil airport or 15,000 feet of a military airfield. If no portion of the project parcel lies within 2,500 feet of a civil airport or within 15,000 feet of a military airfield then this finding will be documented on the site-specific review checklist, supported by a map

showing the project location relative to the airport, as necessary. If any portion of the project parcel lies within 2,500 feet of a civil airport or within 15,000 feet of a military airfield but through calculations, maps or written confirmation from the airport operator, the proposed action site is demonstrated to be outside all Runway Clear Zones and Accident Potential Zones, then the project may proceed by documenting the finding on the site-specific review checklist with supporting maps and/or documentation, as appropriate. For homes located within the RPZ/CZ or APZ, HUD assistance may not be used if the project involves new construction, substantial rehabilitation, acquisition of undeveloped land, or activities that would significantly prolong the physical or economic life of the existing facility if frequently used or occupied by people. If the project is acquisition of developed property for conversion to greenspace, written documentation is to be obtained from the airport operator assuring the project site will not be acquired or purchased in the future as part of a clear zone acquisition program. This will be documented on the site-specific review checklist with supporting documentation, as appropriate. If a project is minor rehabilitation in an RPZ/CZ, a written notice will be provided to owners/prospective buyers informing them of the potential hazards from airplane accidents as well as the potential for the property to be purchased as part of an airport expansion project. This will be documented on the site-specific review checklist with supporting documentation, as appropriate. If the project is minor rehabilitation in an APZ, the project will be reviewed for consistency with Department of Defense (DOD) Land Use Compatibility Guidelines. Proposed projects must be a compatible land use to proceed. This determination will be documented on the site-specific review checklist with supporting documentation, as appropriate.

Projects that do not meet these criteria will not be eligible for assistance unless the airport operator indicates that there is no concern with the project proceeding and the Certifying Officer provides an exception per 24 CFR 51.304(a)(1). If this occurs, it will be entered into the project file and documented on the site-specific review checklist.

To expedite environmental review while complying with Part 58 and other applicable laws and regulations, we appreciate your feedback or concurrence with the proposed approach as outlined above. I am available at your convenience should you have any questions or require additional information at 803-822-9580 or eric.fosmire@admin.sc.gov.

Sincerely,

Eric Fosmire

Legal Director, South Carolina Disaster Recovery Office

The South Carolina Office of Resilience 632 Rosewood Drive, Columbia, SC 29201

CC: Benjamin I. Duncan II, SCDRO Karyn Desselle, HORNE LLP Lauren Poche, HORNE LLP Daniel Paul, HORNE LLP

Exhibit A-2. Email from the Federal Aviation Authority, Southern Region, Airports Division

Karyn Desselle

From: Lenfert, Winsome A (FAA) <winsome.a.lenfert@faa.gov>

Sent: Tuesday, January 26, 2021 7:27 PM

To: Karyn Desselle

Cc: Eric.Fosmire@admin.sc.gov; Ben.Duncan@admin.sc.gov; Daniel Paul; Lauren Poche;

Hicks, Steven (FAA); Allison, Stan (FAA)

Subject: Re: SCDRO - Notice of Early Public Review (FP) Hurricane Florence Single-Family

Housing Program

Hello Fosmire

I have changed positions. All coordination on matters with South Carolina should be directed to Steve Hicks, Director Airports Division Southern Region.

Thank you Winsome

Winsome A. Lenfert Office of Airports Federal Aviation Administration 202-267-9590 (o) 404-803-3457 (c) Sent from my iPhone

On Jan 26, 2021, at 8:19 PM, Karyn Desselle < Karyn. Desselle@hornellp.com > wrote:

Good afternoon,

Attached please find a letter summarizing the enclosed Early Public Review Floodplain Notices, which will publish tomorrow, January 27, 2021. Please submit any responses or comments as per the process outlined within the notice(s) of interest.

Karyn Desselle on behalf of,

Eric G. Fosmire
Legal Director | Disaster Recovery Office
The South Carolina Office of Resilience
<Agency Letter Airport Lenferts.pdf>

Karyn Desselle

From: Hicks, Steven (FAA) <Steven.Hicks@faa.gov>
Sent: Tuesday, January 26, 2021 7:57 PM

To: Karyn Desselle

Cc: Eric.Fosmire@admin.sc.gov; Ben.Duncan@admin.sc.gov; Daniel Paul; Lauren Poche;

Allison, Stan (FAA); Douglas, Maverick (FAA); Evains, Jasmine (FAA); Clark, Larry (FAA);

Preston, Parks (FAA)

Subject: Re: SCDRO - Notice of Early Public Review (FP) Hurricane Florence Single-Family

Housing Program

Karyn,

Thanks for the email. I'll take a look at it and let you know if I have any comments.

Steve

Steven E. Hicks

Director

Office of Airports Southern Region

- > On Jan 26, 2021, at 8:38 PM, Karyn Desselle < Karyn. Desselle@hornellp.com > wrote:
- S
- > Good afternoon,

-

- > Attached please find a letter summarizing the enclosed Early Public Review Floodplain Notices, which will publish tomorrow, January 27, 2021. Please submit any responses or comments as per the process outlined within the notice(s) of interest.
- 5
- > Karyn Desselle on behalf of,
- >
- > Eric G. Fosmire
- > Legal Director | Disaster Recovery Office The South Carolina Office of
- > Resilience

B. Coastal Barrier Resources

Coastal Barrier Resources Act, as amended by the Coastal Barrier Improvement Act of 1990 [16 USC 3501]

Regulatory Agencies Consulted

U.S. Fish and Wildlife Service, Division of Habitat and Resource Conservation

Regulatory Background and Broad Review Determination

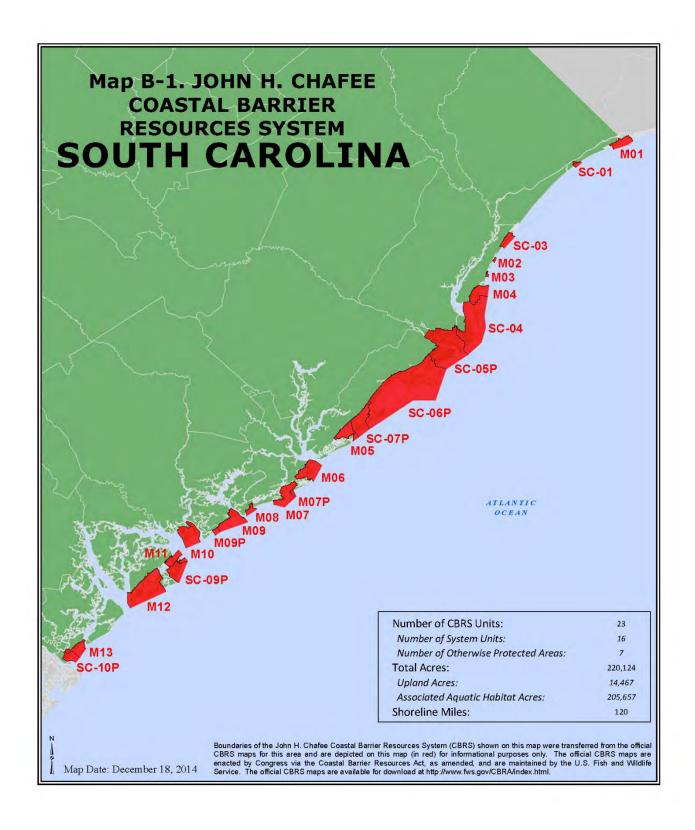
The John H. Chaffee Coastal Barrier Resources System (CBRS) was established in 1982 and is administered by the U.S. Fish and Wildlife Service. The CBRS consists of relatively undeveloped coastal barriers and other areas located the Atlantic, Gulf of Mexico, Great Lakes, U.S. Virgin Islands, and Puerto Rico coasts. The CBRS currently includes 585 System Units, which comprise nearly 1.4 million acres of land and associated aquatic habitat. There are also 277 "Otherwise Protected Areas," a category of coastal barriers that are mostly already held for conservation and/or recreation purposes that include an additional 2.1 million acres of land and associated aquatic habitat. The CBRS units are identified and depicted on a series of maps entitled "John H. Chafee Coastal Barrier Resources System." In accordance with 24 CFR 58.6(c), HUD assistance may not be used for project activities located within a Coastal Barrier Resource Area. USFWS's Division of Habitat and Resource Conservation Coastal Barriers Coordinator was contacted for comment regarding project compliance for activities related to Hurricane Florence in a letter dated January 26, 2021 (see Exhibit B-1). No response was received.

Table B-1. South Carolina Coastal Barrier Resource System

NUMBER OF CBRS UNITS	23
NUMBER OF SYSTEM UNITS	16
NUMBER OF OTHERWISE PROTECTED AREAS	7
TOTAL ACRES	220,124
UPLAND ACRES	14,467
ASSOCIATED AQUATIC ACRES	205,657
SHORELINE MILES	120

South Carolina's coastline includes twenty-three CBRS Units (16 System Units and 7 Otherwise Protected Areas) (see Table B-1); however, there are no Coastal Barrier Resource Units or Otherwise Protected Areas within Marlboro County (see Maps B-1 and B-2); therefore, projects located within Marlboro County will have no effect on any Coastal Barrier Resources. The review of Coastal Barrier Resources is concluded at the Tier I Broad Review level. Site Specific Review Process

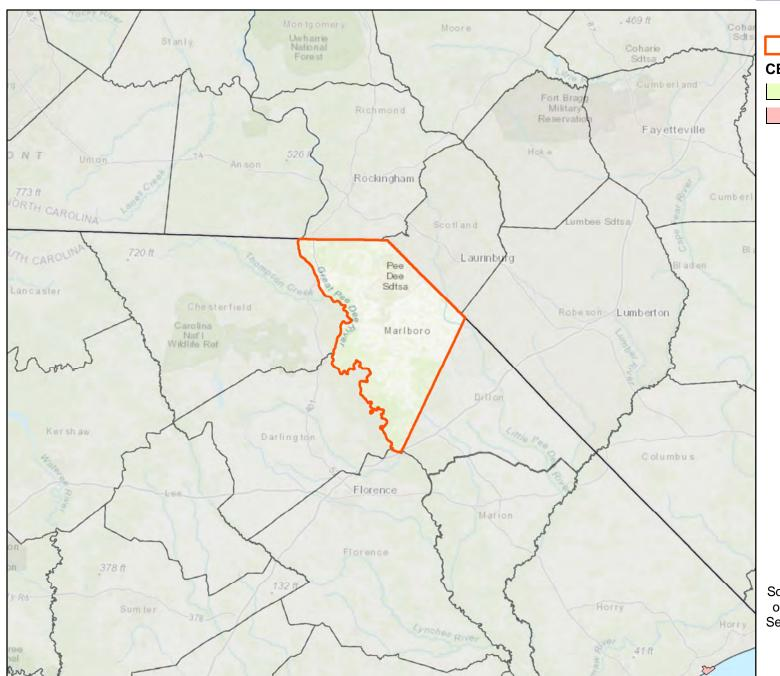
There are no Coastal Barrier Resources in Marlboro County; therefore, for projects located within Marlboro County, the site-specific review checklist will document that the review was concluded at the Tier I level.



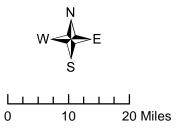
Map B-2. Coastal Barrier Resources - Marlboro County Hurricane Florence Single-Family Housing Program







County Boundary
CBRS Units
Otherwise Protected Area
System Unit



Sources: Coastal Barrier Resources data obtained from the US Fish and Wildlife Service. ESRI Imagery Basemap service.

Exhibit B-1. Letter to the USFWS Division of Habitat and Resource Conservation



South Carolina Disaster Recovery Office Office of Resilience

Benjamin I. Duncan II, Program Director 632 Rosewood Drive Columbia, South Carolina 29201 803,896,4068 803,771,2887 Fax

Date: January 26, 2021

To: Ms. Katie Niemi, Coastal Barriers Coordinator

U.S. Fish and Wildlife Service

Division of Habitat and Resource Conservation

4401 N. Fairfax Drive, Room 860

Arlington, VA 22203

Re: South Carolina Office of Resilience, Disaster Recovery Office (SCDRO) Hurricane Florence

Single-Family Housing Program

Dear Ms. Niemi:

The State of South Carolina received a Community Development Block Grant Disaster Recovery (CDBG-DR) allocation from Housing and Urban Development (HUD), under the 2018 and 2019 Supplemental Appropriations for Disaster Relief Acts in response to Hurricane Florence. In September 2018, South Carolina was impacted by hurricane storm surge, high winds, tornados and flash flooding from Hurricane Florence as it made landfall near Wrightsville Beach, North Carolina Sept. 14, 2018 as a Category 1 hurricane. After landfall, Florence stalled briefly and then began a slow southwestward track over South Carolina as it weakened to a tropical storm, bringing tropical storm force wind gusts and heavy rains to eastern parts of the state. Nearly half of the state of South Carolina experienced prolonged power outages, flooding and other obstacles in the days and weeks that followed Hurricane Florence; however, the storm's impacts were most acutely felt east of Interstate 95 and north of Interstate 26, where significant flooding, hurricane force winds, tornadoes and coastal storm surges claimed four lives and caused extensive damage to infrastructure, homes, and businesses; resulting in eight (8) counties being eligible for Individual Assistance under the Presidential disaster declaration FEMA DR-4394 issued September 16, 2018. To assist the most vulnerable populations in their recovery efforts, the State has developed a housing program to meet the housing needs as identified through the unmet needs assessment and is proposing to use CDBG-DR funds to implement the Hurricane Florence Single-Family Housing Program.

The South Carolina Office of Resilience, Disaster Recovery Office (SCDRO) is the responsible entity for completing the federally required environmental review in accordance with 24 CFR Part 58. To that end, SCDRO is preparing a Tiered Environmental Review in accordance with the National Environmental Policy Act (NEPA) requirements, and as a means of establishing and documenting the process that will be utilized to conduct site-specific environmental reviews, as individual project locations are identified. Pursuant to this process, we are notifying your agency of the intended purpose and proposed activities to be undertaken by the Hurricane Florence Single-Family Housing Program, so that you may review and provide feedback on the process SCDRO is proposing to meet the Coastal Barrier Resources Act, as amended by the Coastal Barrier Improvement Act of 1990 [16 USC 3501] standards/requirements.

The Housing Program's goal is to provide housing that is safe, sanitary and secure. SCDRO will accomplish this goal through the housing program, focusing on single family home repair / rehabilitation of stick-built and manufactured housing units, reconstruction of stick-built homes, replacement of manufactured homes, and strategic buyouts (further described below). SCDRO will prioritize assistance based on social vulnerability factors as outlined in the South Carolina Hurricane Florence Action Plan. The Program will assist owners of single-family properties in the eight (8) disaster declared counties: Chesterfield, Darlington, Dillon, Florence, Georgetown, Horry, Marlboro

and Marion. While the program strives to fund as many eligible projects as funding will allow, current estimates indicate that the program will fund approximately 500 single-family repair / replacement / reconstruction projects. 15 rental repair projects and 50 homeowner buyouts across all eight (8) counties.

Housing Program Activities*

- 1. Repair/Rehabilitation of existing single-family housing (stick-built or manufactured)
- 2. Replacement of damaged Manufactured Housing Units (MHUs) deemed unrepairable
- 3. Reconstruction of stick-built single-family homes deemed unrepairable
- 4. Limited Relocation Assistance (to be considered on a case-by-case basis)
- 5. Repair of stick-built single-family (1-4 unit) rental properties
- 6. Acquisition/Buyout and conversion to green space

*During the execution of these activities, as needed and appropriate, there will be the identification of opportunities for mitigation enhancement measures, improvement of resilience, ancillary improvements such as elevation and access ramps, and assistance to applicants in completing program applications.

For the purposes of performing the required CDBG-DR environmental review, each single-family project (program activity) will be categorized as one of the following Proposed Actions:

Proposed Action 1: 'Rehabilitation' - Repair / rehabilitation of an existing stick-built, single-family structure (rental or owner-occupied) on a previously disturbed parcel. All activities will be limited to the existing footprint of the extant structure and associated utilities.

Proposed Action 2: 'Rehabilitation and Elevation' – Repair / rehabilitation and elevation of an existing stick-built, single-family structure on a previously disturbed parcel, as required by NFIP and program guidelines.

Proposed Action 3: 'MHU Replacement' – Replacement of an existing manufactured home on a previously disturbed parcel. MHU will be demolished/removed and a new MHU installed in the same location, within the disturbed area associated with the damaged structure.

Proposed Action 4: 'MHU Replacement and Elevation' - Replacement and elevation/structural reinforcement of an existing manufactured home on a previously disturbed parcel. MHU will be demolished/removed and a new MHU installed in the same location, within the disturbed area associated with the damaged structure. The new MHU will be elevated and/or installed with appropriate structural reinforcement, as required by NFIP and program guidelines.

Proposed Action 5: 'Stick-Built Reconstruction' — Reconstruction of an existing stick-built, single-family structure on a previously disturbed parcel. The damaged structure will be demolished, and a new structure will be constructed in the same location, within the disturbed area of the parcel associated with the damaged structure.

Proposed Action 6: 'Stick-Built Reconstruction and Elevation' – Reconstruction and elevation of an existing stick-built, single-family structure on a previously disturbed parcel. As required by NFIP or program guidelines, the new structure may be elevated. The damaged structure will be demolished, and a new elevated structure will be constructed in the same location, within the disturbed area of the parcel associated with the damaged structure. The structure will be elevated in accordance with NFIP and program guidelines.

Proposed Action 7: 'Acquisition/Buyout' - Acquisition/Buyout of damaged single-family properties within the 100-year floodplain. Once acquired and once all utilities have been secured, damaged structure(s) will be demolished, and the site will be cleared of all debris. Properties will then be converted to green space in perpetuity. This activity will be limited to properties located in the most impacted and distressed counties. Dillon, Horry, and Marion.

Review Process

The John H. Chaffee Coastal Barrier Resources System (CBRS) was established in 1982 and is administered by the U.S. Fish and Wildlife Service. In accordance with 24 CFR 58.6(c), HUD assistance may not be used for project activities proposed in the CBRS. The Coastal Barrier Resources Act (CBRA) prohibits new federal expenditures or financial assistance within System units of the CBRS. No HUD funding will be used in a Coastal Barrier Resources Area. If there are no Coastal Barrier Resource Units or Otherwise Protected Areas within a program county (Chesterfield, Darlington, Dillon, Florence, Marion, and Marlboro Counties), the housing projects in that county will have no effect on any Coastal Barrier Resource; therefore, the review of Coastal Barrier Resources is concluded at the Tier I Broad Review level. However, for Georgetown County and Horry County, each individual project site will be individually assessed to ensure all project activity will take place outside Coastal Barrier Resource Areas.

To expedite environmental review while complying with Part 58 and other applicable laws and regulations, we appreciate your feedback or concurrence with the proposed approach as outlined above. I am available at your convenience should you have any questions or require additional information at 803-822-9580 or eric.fosmire@admin.sc.gov.

Sincerely,

Eric Fosmire

Legal Director, South Carolina Disaster Recovery Office

The South Carolina Office of Resilience 632 Rosewood Drive, Columbia, SC 29201

CC: Benjamin I. Duncan II, SCDRO Karyn Desselle, HORNE LLP Lauren Poche, HORNE LLP Daniel Paul, HORNE LLP

C. Floodplain Management and Flood Insurance

(24 CFR 55, Executive Order 11988)
Flood Disaster Protection & Flood Insurance (24 CFR 58.6 (a) & (b)

Regulatory Agencies Consulted

FEMA Region IV, Regional Environmental Officer
South Carolina Dept of Natural Resources, State Floodplain Coordinator
Marlboro County Floodplain Administrator

Regulatory Background and Broad Review Determination

Executive Order 11988: Floodplain Management requires Federal activities to avoid impacts to floodplains and to avoid direct and indirect support of floodplain development to the extent practicable. The Federal Emergency Management Agency (FEMA) designates floodplains as geographic zones subject to varying levels of flood risk. Each zone reflects the severity or type of potential flooding in the area (flood zone definitions). The FEMA Map Service Center provides this information in the form of Flood Insurance Rate Maps (FIRM) or Flood Hazard Maps. HUD's regulations in 24 CFR Part 55 outline HUD's procedures for complying with EO 11988. Part 55 applies to all HUD actions that could be harmed or cause harm if located in a floodplain, including but not limited to proposed acquisition, construction, demolition, improvement, disposition, and financing actions under any HUD program. The purpose of Part 55 is not, in most cases, to prohibit actions in a floodplain, but to provide the method for HUD projects to comply with EO 11988 and avoid unnecessary impacts.

Under section 582 of the National Flood Insurance Reform Act of 1994 (42 U.S.C. 5154a), HUD disaster assistance that is made available in a special flood hazard area may not be used [...] for repair, replacement, or restoration of damage to any personal, residential, or commercial property if the person had previously received Federal flood disaster assistance conditioned on obtaining and maintaining flood insurance; and the person failed to obtain and maintain the flood insurance. All program applicant's with properties located in the 100-year floodplain will be screened prior to environmental review to determine if they had previously received federal flood disaster assistance and will only be allowed to proceed after providing proof of having obtained and maintained flood insurance as required.

In Marlboro County, approximately 63,591 acres of land (20.4% of the county's land area) are within the 100-year floodplain (see Map C-1). Although specific project sites have not yet been identified, the Program will repair, reconstruct, or replace single-family housing, some of which, may be located in the 100-year floodplain. Additionally, under limited circumstances, the Program will acquire damaged single-family residential properties in the 100-year floodplain in accordance with program guidelines, which will then be demolished and converted to greenspace in perpetuity.

The 8-Step Decision Making Process applies to Program activities involving residential structures within the 100-year floodplain, unless exempt under 24 CFR §55.12 (b) or (c). For activities that occur outside of the 100-year floodplain (i.e., in Zone X or Shaded X), no further compliance with this part is required.

The 8-Step Decision Making Process for Marlboro County was completed in March 2021, in consideration of housing program activities related to Hurricanes Matthew and Florence (see Exhibit C-1). In the wake of Hurricane Florence, the Program realized that the residents in the most impacted and distressed counties faced new challenges in the efforts to recover and become more resilient as a community. In response to these changing needs and new challenges, the Program made the decision to incorporate new project alternatives that had previously seen as infeasible or undesirable due to potential environmental and socioeconomic impacts. Under the Hurricane Florence Single-Family Housing Program, SCDRO will implement the acquisition/buyout and relocation alternatives in scenarios where doing so would minimize the threat to lives and property by removing people and structures from harm's way thereby minimizing potential adverse impacts. Additionally, the acquisition/buyout alternative would restore and preserve the natural and beneficial values of floodplains in those areas further reducing future flood risk within the community. As outlined in the previously completed 8-Step, SCDRO will continue to require the elevation of all substantially damaged (as defined at 24 CFR 55.2(b)(10), and reconstructed structures in the floodplain to a minimum of two feet above the base flood elevation. All participants in the program whose property is in the 100-year floodplain shown on the effective Flood Insurance Rate Map (FIRM) or Preliminary FIRM as Best Available Data must carry flood insurance on the subject structure in perpetuity; and in the case of "Coastal High Hazard" areas ("V" zones on the latest (most recent) FEMA-issued maps), that the applicant adhered to construction standards, methods and techniques as required by HUD Regulation 24 CFR Part 55.1 (c)(3). When followed, these regulations will reduce the threat of flood damage to the homes located in the floodplain. The new elevation levels, which applicants are required to adhere to when considering reconstruction or rehabilitation of their substantially damaged properties, represent the best available data and are assumed to advance floodplain management efforts in the impacted counties.

The Program criteria for acquisition/buyout mandate that acquired, damaged single-family residential properties in the 100-year floodplain be demolished and cleared, these properties will then be converted to greenspace in perpetuity through a restrictive covenant placed on the property to prevent future redevelopment of the property. The relocation alternative is considered a minor amendment to the previously approved actions. Under the Program's criteria, relocation will be limited to mobile home units (MHU) in the 100-year floodplain that have been damaged beyond repair but are not eligible for replacement in their current location. These replacement MHUs must be relocated to existing developed lots in the same community and outside of the 100-year floodplain, where an existing 'pad' and all utility connections are in place and ready to receive the home. Therefore, it has been determined that further analysis under the 8-Step Decision Making Process is not required. The Early and Final Floodplain Notices were published in The Link on January 27, 2021 and March 3, 2021, respectively, and provided to FEMA and other interested agencies and stakeholders (see Exhibits C-2 and C-3 respectively). Once the required public comment periods have been met, all substantive comments will be responded to and documented herein prior to the request or obligation of funds for any construction activities.

Site Specific Review Process

Each project site will be reviewed using the best available data to determine if the project is located within the 100-year floodplain (1-percent annual chance floodplain). The 1-percent annual chance floodplain includes both A and V Flood Hazard Zones. Zone V is comprised of the area subject to high velocity wave action from

the 1-percent annual chance flood. Zone V is subject to more stringent building requirements than other zones because these areas are exposed to a higher level of risk. Zone A is comprised of the area subject to inundation by 1-percent annual chance flood. These areas are not subject to high velocity wave action but are still considered high risk flooding areas.

For projects located outside of the 100-year floodplain (i.e., in Zone X or Shaded X), no further compliance with this part is required.

HUD financial assistance is prohibited in floodways unless an exception in section 55.12(c) applies or the project is a functionally dependent use (e.g. dams, marinas, and port facilities) or a floodplain function restoration activity. Therefore, proposed project sites located in Floodways are only eligible for acquisition / buyout assistance, through which the property will be converted to greenspace in perpetuity.

Additionally, if a property is located in the 100-year floodplain and in a community that is not participating in the National Flood Program or is not in good standing per the NFIP Community Status Book, federal assistance cannot be provided due to the lack of availability of flood insurance. At the time of this assessment, there are not any communities in Marlboro County listed as not participating in, or not in good standing with, the National Flood Program.

All projects located within Flood Zones A and V, will be required to comply with Federal, state, and local floodplain management regulations including elevation and mandatory flood insurance in these zones. Projects involving new construction (reconstruction or replacement), repair of substantial damage, or substantial improvement, as defined at 24 CFR 55.2(b)(10), must be elevated with the lowest floor, including the basement, at least two feet above the 1-percent annual floodplain elevation utilizing the advisory base flood elevation. Additionally, property owners assisted through the Program will be required to acquire and maintain flood insurance if their properties are in a 100-year floodplain; therefore, SCDRO will only provide assistance to properties in the 100-year floodplain, where the community is participating in the National Flood Program and in good standing. There are currently two towns in Marlboro County that are not participating in the National Flood Program. Properties in the 100-year floodplain, in both the Town of Blenheim and the Town of McColl will not be eligible to receive assistance.

The FEMA Regional Environmental Officer (federal), the South Carolina Department of Natural Resources State Floodplain Coordinator (state), and the Marlboro County Floodplain Administrator (county) were contacted for comment regarding project compliance for activities related to Hurricane Florence in a letter dated January 26, 2021 (see Exhibits C-4, C-5, and C-6 respectively). No responses were received.

Map C-1. FEMA Flood Zone Coverage - Marlboro County **Hurricane Florence Single-Family Housing Program**











0.2 Annual Chance Flood Hazard




Zone X

Zone D

Area Not Included

Light Gray Canvas Base





Flood Zone	Acreage
100-Year	63,591.34
500-Year	243.58
Zone X	247,153.75

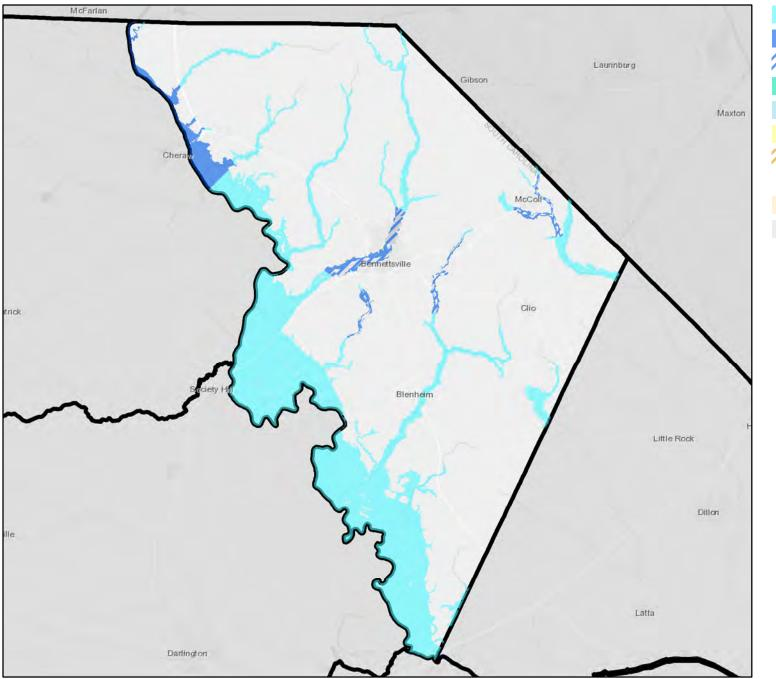


Exhibit C-1. The 8-Step Floodplain Decision Making Process

8-Step Decision Making Process for Floodplains 24 CFR 55.20 Marlboro County

Executive Order 11988: Floodplain Management requires Federal activities to avoid impacts to floodplains and to avoid direct and indirect support of floodplain development to the extent practicable. The Federal Emergency Management Agency (FEMA) designates floodplains as geographic zones subject to varying levels of flood risk. Each zone reflects the severity or type of potential flooding in the area (flood zone definitions). The FEMA Map Service Center provides this information in the form of Flood Insurance Rate Maps (FIRM) or Flood Hazard Maps.

HUD's regulations in 24 CFR Part 55 outline HUD's procedures for complying with EO 11988. Part 55 applies to all HUD actions that could be harmed or cause harm if located in a floodplain, including but not limited to proposed acquisition, construction, demolition, improvement, disposition, and financing actions under any HUD program. The purpose of Part 55 is not, in most cases, to prohibit actions in a floodplain, but to provide the method for HUD projects to comply with EO 11988 and avoid unnecessary impacts.

The South Carolina Office of Resilience, Disaster Recovery (SCDRO) has reviewed the proposed actions to be undertaken by the Hurricane Florence Single-Family Housing Program (the 'Program') and determined that the 8-Step Decision Making Process is required.

Step 1. Determine whether the proposed action is in a designated 100-year floodplain (or 500-year Floodplain for Critical Actions).

In Marlboro County, approximately 63,591 acres of land (20.4% of the county's land area) are within the 100-year floodplain. Although specific project sites have not yet been identified, the Program will repair, reconstruct, or replace single-family housing, some of which, may be located in the 100-year floodplain. Additionally, under limited circumstances, the Program will acquire damaged single-family residential properties in the 100-year floodplain in accordance with program guidelines, which will then be demolished and converted to greenspace in perpetuity. While the Program strives to fund as many eligible projects as funding will allow, current estimates indicate that the program will fund approximately 500 single-family repair / replacement / reconstruction projects, 15 rental repair projects and 50 homeowner buyouts across an eight (8) county area that includes Marlboro County. No critical actions (as defined in 24 CFR 55.2(b)(2)(i)) will be undertaken by the Program; therefore, critical actions within the 100-year or 500-year floodplain, will not be addressed herein. This 8-Step Decision Making Process applies to Program activities involving residential structures within the 100-year floodplain. For activities that occur outside of the 100-year floodplain (i.e., in Zone X or Shaded X), no further compliance with this part is required.

Upon identification of eligible single-family applicants, each project site will be reviewed using the best available data to determine if the project is located within the 100-year floodplain (1-percent annual chance floodplain). The 1-percent annual chance floodplain includes both A and V Flood Hazard Zones. Zone V is comprised of the area subject to high velocity wave action from the 1-percent annual chance flood. Zone V is

subject to more stringent building requirements than other zones because these areas are exposed to a higher level of risk. Zone A is comprised of the area subject to inundation by 1-percent annual chance flood. These areas are not subject to high velocity wave action but are still considered high risk flooding areas.

As these areas present significant risk of flooding and potential loss of life and property, all projects proposed for funding under the Hurricane Florence Single-Family Housing Program which are located within Flood Zones A and V, will be required to comply with Federal, state, and local floodplain management regulations including elevation and mandatory flood insurance in these zones.

South Carolina will implement resilient home construction standards based on sound, sustainable long-term recovery planning. South Carolina will follow HUD guidance to ensure all structures, defined at 44 CFR 59.1, designed principally for residential use and located in the 1-percent annual chance (100-year) floodplain that receive assistance for new construction, repair of substantial damage, or substantial improvement, as defined at 24 CFR 55.2(b)(10), must be elevated with the lowest floor, including the basement, at least two feet above the 1-percent annual floodplain elevation utilizing the advisory base flood elevation. Additionally, property owners assisted through the Program will be required to acquire and maintain flood insurance if their properties are in a 100-year floodplain; therefore, SCDRO will only provide assistance to properties in the 100-year floodplain, where the community is participating in the National Flood Program and in good standing per the FEMA Community Status Book. This requirement is mandated to protect safety of residents and their property and the investment of federal dollars.

Step 2. Notify the public of the opportunity for early review of the proposal and involve the potentially affected and interested public in the decision-making process.

Public notices required in the 8-Step process may be combined with other project notices wherever appropriate. Notices required under this part must be published in relevant languages, if the affected public is largely non-English speaking. In addition, all notices must be published in an appropriate local printed news medium. A minimum of 15 calendar days shall be allowed for comment on the public notice.

An "Early Notice and Public Review of a Proposed Activity in a 100-Year Floodplain" (Exhibit C-2) describing the program action was published for Marlboro County in the Morning News on January 27, 2021 (English and Spanish). This notice complies with the requirements of 24 CFR 55.20(b)(2), including the 15-day minimum requirement for public comment which ended on February 11, 2021. The notice served to inform and update interested agencies, groups, and individuals of the proposed activities that may occur in floodplain, thus engaging the public in the decision-making process. Several of the agencies responded to the Early Review Notice acknowledging receipt, concurring with proposed review strategies, and informing the program of recent changes in roles and alternative contacts (see Record of Comments and Responses within Tiered Environmental Review section). No public comments were received by SCDRO from this publication.

Step 3. Identify and evaluate practicable alternatives to implementing the proposed action in the 100-year floodplain.

The following practicable alternatives to the proposed project, were identified and evaluated by SCDRO:

I. Not implementing the proposed action in the 100-year floodplain.

Not implementing the proposed action within the 100-year floodplain would significantly inhibit the program's rehabilitation and reconstruction activities given that structures in the 100-year floodplain are significantly

more likely to experience flood damage, in addition to preventing the program from addressing the housing needs of the most vulnerable and disproportionally impacted residents of South Carolina, particularly low- to moderate-income households still suffering from hurricane-related losses. Most of these residents would continue to live in the SFHA, in damaged, unsafe, and unsanitary housing. These residents would be at greater risk during future flood events, particularly if the homes do not meet current elevation requirements. Not implementing the proposed action would also prevent the program from expanding natural floodplain areas and reducing flood risks to these communities through the acquisition of damaged properties for the purpose of converting them to greenspace in perpetuity.

II. Commissioning infrastructure projects to achieve community-wide flood protection.

The SCDRO also considered the alternative of commissioning flood control infrastructure projects to achieve community-wide flood protection. While these types of projects are still being considered, the SCDRO recognizes that it may take many years to study, design and implementation such projects which does not accomplish the Program's goal, and federal register directive, to primarily consider and meet the unmet housing recovery needs of these communities. Additionally, infrastructure projects can be cost-prohibitive, and typically offer only limited flood protection to a finite area and number of structures, making this an ineffective approach to flood protection given the number of projects and locations on scattered sites across an eight-county area.

III. Exclusively implement acquisition of damaged structures in the 100-year floodplain for demolition and conversion to green space.

In circumstances such as repetitive flood properties and structures in the floodway, acquiring damaged structures in the 100-year floodplain for the purpose of demolishing and converting the property to greenspace in perpetuity, is a highly desirable outcome from a perspective of flood risk reduction, by moving people and structures out of harm's way. Additionally, when multiple contiguous properties are converted to green space, there are several beneficial impacts including: restoring the natural value and storage capacity of the floodplain. However, to only acquire properties for greenspace conversion to the exclusion of repair, reconstruction and replacement would further reduce the availability and affordability of housing stock for the most vulnerable populations within the community. Additionally, most of these residents would continue to live in the SFHA, in damaged, unsafe, and unsanitary housing. These residents would be at greater risk during future flood events, particularly if the homes do not meet current elevation requirements. The program has opted to include this alternative within its project activities, as a means of offering assistance for properties that might otherwise not be eligible for assistance while simultaneously reducing future flood risk.

IV. Relocating all projects outside of the 100-year floodplain.

Relocating projects outside of the 100-year floodplain is another highly desirable outcome from a perspective of flood risk reduction, by moving people and structures out of harm's way. However, acquiring land for the purpose of development and relocating housing outside of the 100-year floodplain, is exorbitantly expensive and would vastly increase the cost of each individual housing project, thereby drastically reducing the number of projects the program could potentially fund. Additionally, SCDRO has implemented multiple disaster recovery housing programs in recent years, and repeatedly witnessed the preference of most residents to repair or rebuild their home in its current location. For these residents, relocating outside of the floodplain would negatively affect their proximity to their current employment and social network, including schools, churches, local services, neighbors, and family/relatives. SCDRO does acknowledge however, that less commonly, due to circumstances beyond the applicant's control, an applicant may be unable to receive a replacement manufactured home in the same location as their damage home. Therefore, SCDRO has opted to allow the implementation of this alternative in very limited circumstances, to be considered on a case-by-case basis.

V. Implementing the proposed action in the 100-year floodplain with hazard mitigation requirements.

The SCDRO Single-Family Housing Program is proposing to repair, reconstruct, or replace single-family housing, some of which may be located in the 100-year floodplain. Under limited circumstances, the Program will acquire damaged single-family residential properties in the 100-year floodplain in accordance with program guidelines, which will then be demolished and converted to greenspace in perpetuity or allow replacement manufactured homes to be replaced outside of the 100-year floodplain. In addition to requiring all rehabilitation projects to comply with the current HUD Housing Quality Standards (HQS), South Carolina will implement construction methods that emphasize quality, durability, energy efficiency, sustainability, and mold resistance. All rehabilitation, reconstruction, and new construction will be designed to incorporate principles of sustainability, including water and energy efficiency, resilience, and mitigation against the impact of future disasters. The following hazard mitigation measures will be incorporated to all projects, as applicable:

- South Carolina will implement resilient home construction standards. South Carolina will follow HUD guidance to ensure all structures, defined at 44 CFR 59.1, designed principally for residential use and located in the 1-percent annual (or 100-year) floodplain that receive assistance for new construction, repair of substantial damage, or substantial improvement, as defined at 24 CFR 55.2(b)(10), must be elevated with the lowest floor, including the basement, at least two feet above the 1-percent annual floodplain elevation. Residential structures with no dwelling units and no residents below two feet above the 1-percent annual floodplain, must be elevated or flood proofed, in accordance with FEMA flood proofing standards at 44 CFR 60.3(c)(3)(ii) or successor standard, up to at least two feet above the 1-percent annual floodplain.
- The owners of all properties in the 100-year floodplain, will be required to obtain and maintain flood insurance and informed of the requirement to notify prospective future owners of the requirement to maintain flood insurance regardless of the transfer of ownership. This requirement is mandated to protect safety of residents and their property and the investment of federal dollars.

Additionally, SCDRO will implement resilient practices to ensure the viability, durability and accessibility of replacement mobile homes.

- Although some local building codes allow installation of Wind Zone I rated mobile homes, SCDRO will
 only utilize mobile homes with a minimum wind rating of HUD Wind Zone II or higher (able to
 withstand winds up to 100 MPH).
- SCDRO will adopt the 5'7" rule, prohibiting the installation of mobile homes elevated 5'7" above grade without appropriate structural reinforcement.

Step 4. *Identify and describe potential direct and indirect impacts associated with proposed action.*

Potential Direct Impacts:

- Repairing or rehabilitating a structure in a floodplain represents no substantial change from previous
 conditions except that substantially damaged structures would now be elevated at least two feet
 above the BFE or ABFE based on the best available (most recent) floodplain mapping, thereby reducing
 future damages from flooding.
- Elevating, replacing, or reconstructing a residential dwelling in a SFHA could potentially disturb or alter
 the ecological significance and water-holding capabilities, either through construction or the fill
 material used. This scenario is not anticipated considering that all direct project construction will be
 conducted on single-family, residentially zoned parcels, on scattered sites throughout the county, and

will involve existing residential structures being substantially repaired or reconstructed and elevated, within the disturbed area of the parcel associated with the damaged structure.

Potential Indirect Impacts:

 Any construction activity (i.e., demolition, site preparation, rehabilitation, replacement, or reconstruction) in a floodplain has the potential to indirectly disturb or alter water quality by impacting stormwater runoff. Stormwater flow across a construction site has the potential to transport debris, lead-based paint, asbestos containing material, sediment, and chemicals/residues into surface and groundwater. The program will minimize these impacts by requiring applicant contractors to use appropriate BMPs (including proper site management and soil stabilization) during construction activities.

Step 5. Where practicable, design or modify the proposed action to minimize the potential adverse impacts to lives, property, and natural values within the floodplain and to restore, and preserve the natural and beneficial values of the floodplain.

As discussed in Step 3, SCDRO will implement the acquisition/buyout and relocation alternatives in scenarios where doing so would minimize the threat to lives and property by removing people and structures from harm's way thereby minimizing potential adverse impacts. Additionally, the acquisition/buyout alternative would restore and preserve the natural and beneficial values of floodplains in those areas further reducing future flood risk within the community.

SCDRO also requires the elevation of all substantially damaged and reconstructed structures in the floodplain a minimum of two feet above the base flood elevation. When followed, these regulations will reduce the threat of flood damage to the homes located in the floodplain. The new elevation levels, which applicants are required to adhere to when considering reconstruction or rehabilitation of their substantially damaged properties, represent the best available data and are assumed to advance floodplain management efforts in the impacted counties.

Additionally, property owners participating in the SCDRO Single-Family Housing Program would be required to adhere to the following conditions to minimize the threat to property, minimize losses from flooding and highwind events, and benefit floodplain values:

- 1. All proposed reconstruction and repair of substantially damaged structures in the floodplain must adhere to the latest (most recent) elevation.
- 2. All participants in the program whose property is in the 100-year floodplain shown on the effective Flood Insurance Rate Map (FIRM) or Preliminary FIRM as Best Available Data must carry flood insurance on the subject structure in perpetuity; and
- 3. In the case of "Coastal High Hazard" areas ("V" zones on the latest (most recent) FEMA-issued maps), that the applicant adhered to construction standards, methods and techniques as required by HUD Regulation 24 CFR Part 55.1 (c)(3).

It has been determined that through the implementation of the alternatives and requirements outlined above, SCDRO's Housing Program will minimize adverse impacts to lives and property, will have minimal or no adverse impacts within the floodplain, and in certain circumstances may even help to restore the natural and beneficial values of the floodplain.

Step 6. Reevaluate the Alternatives:

Based on the information provided in Steps 3 and 4, and the mitigation measures discussed in Step 5 (designed to further minimize adverse impacts and restore the natural and beneficial values of the floodplain when feasible), the proposed Program action is still determined to be the most practicable and when combined with the review procedures enacted at the site-specific level is not anticipated to aggravate current flood hazards or disrupt floodplain values. Alternatives I through IV, as identified in Step 3 are impracticable as sole alternatives to the proposed action, as they do not meet the Program's goal of meeting unmet housing needs by providing safe and sanitary housing to disaster-impacted property owners.

Step 7. Determination of No Practicable Alternative:

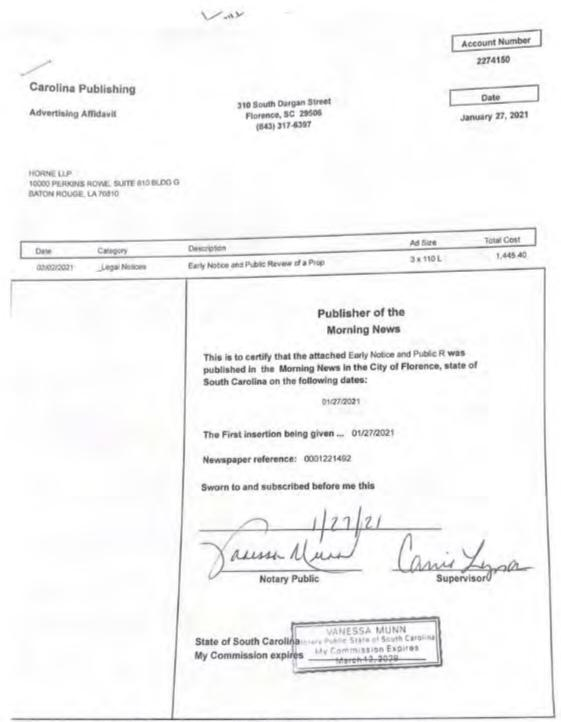
It is SCDRO's determination that alternatives have been incorporated to the proposed project to the extent feasible and there is no practicable alternative to locating the proposed project in the floodplain. This is due to 1) the need to restore safe, sanitary and affordable housing within the disaster-impacted community; 2) the desire to not unduly displace residents, disconnecting them from their economic and social networks; 3) the need to enact economically viable and fiscally responsible programs within federal CDBG-DR allocation limits; and 4) the limited scope and impact of the proposed project combined with the program's ability to mitigate and minimize impacts on human health, public property and floodplain values. The SCDRO has determined that the proposed project would not result in significant adverse impacts to flood levels, flood risk, or the flow of floodwaters on the project site or surrounding areas, and in some circumstances may even reduce flood levels, flood risk, and increase the storage capacity of the floodplain within the project area. Therefore, the proposed project complies with the National Flood Insurance Program (NFIP), HUD's regulations on Floodplain Management and Protection of Wetlands (24 CFR Part 55) and Final Rule (78 FR 68719), and Executive Order 11988: Floodplain Management.

A final notice was published for Marlboro County in the Morning News on March 3, 2021 (English and Spanish), allowing a minimum of 15 calendar days additional public comment. The notice explains the reasons why the program project must be in the floodplain, provides the list of alternatives considered in Steps 3 and 6, and describes all mitigation measures (listed under Step 5) that were incorporated to minimize adverse impacts and preserve and restore natural and beneficial floodplain values. The comment period ended on March 18, 2021. An electronic copy of the notice is included as Exhibit C-3 of this document. No concerns were expressed by the public in response to this notice.

Step 8. Implement the Proposed Action.

The SCDRO recognizes that there is a continuing responsibility to ensure that the practicable alternatives and mitigation measures identified above are fully integrated into program policies and construction best management practices. SCDRO has established policies and procedures to support and verify the implementation of these requirements as well as any additional design modifications or mitigation requirements that may result from the environmental review process and/or local and state permits.

Exhibit C-2. Early Notice and Public Review of a Proposed Activity in a 100-Year Floodplain



THIS IS NOT A BILL. PLEASE PAY FROM INVOICE. THANK YOU

LEGAL NOTICES

Early Notice and Public Review of a Proposed Activity in a 100-Year Floodplain Marlboro County

To: All interested Agencies, Groups and Individuals

This is to give notice that South Carolina Office of Resilience, Disaster Recovery Office (SCDRO) has determined that the following proposed action under the Hurricane Florence Single-Family Housing Program (HUD CDBG-DR Grants B-19-DV-45-0001 / B-19-DV-45-0002), may include project sites located in the 100-year floodplain, and SCDRO will be identifying and evaluating practicable alternatives to locating the action in the floodplain and the potential Impacts on the floodplain from the proposed action, as required by Executive Order 11988, in accordance with HUD regulations at 24 CFR SS-20 Subpart C Procedures for Making Determinations on Floodplain Management. To assist the most vulnerable families in their recovery efforts, the State has developed a housing program to meet the housing needs as identified through the unment needs assessment to include repair / rehabilitation of existing single-family (1-4 unit) stock-built housing or Manufactured Housing Units (MHUS); replacement of damaged MHUS; reconstruction of disaster-damaged stick-built single-family (1-4 unit) thomes; limited relocation assistance on a case—by-case basis; single-family (1-4 unit) replacement of structural elements such as roofs, foundation work, framing, windows, doors, trim, insulation, sheetook, flooring, plumbing and electrical fixtures, wiring and mechanical systems, and remediation asbeatsols, lead-based paint, and mold. Reconstruction activities will include demolition of the original Stock and remediation asbeatsols, lead-based paint, and mold. Reconstruction activities will include demolition of the original storm-damaged unit, site preparation, elevation as required, and reconstruction of a single-family dwelling. MHU replacement will include demolition of the search o

Although developed residential properties in the 100-year floodplain typically do not contribute significantly to the function and value of natural floodplains, due to the extensive development of floodplains, it is not uncommon for areas of natural floodplains to be present in close proximity, or even adjacent to, developed areas. Natural floodplains provide flood risk reduction benefits by slowing runoff and storing and conveying flood water. They also provide other benefits of considerable economic, social, and environmental value such as fish and wildlife habitat protection, natural flood and erosion control, surface water quality maintenance, groundwater discharge or recharge, biological productivity, and higher quality recreational opportunities (fishing, bird watching, boating, etc.). According to the FAM National Flood Hazard data, approximately 63,991 acres (20.4%) of land in Mariboro County, South Carolina lies within the 100-Year Floodplain also known as the Special Flood Hazard Area (SFHA). The proposed project activities will be limited to the previously disturbed area of the property and will occur on previously developed, scattered residential sites throughout Mariboro County, South Carolina.

There are three primary purposes for this notice. First, people who may be affected by activities in floodplains and those who have an interest in the protection of the natural environment should be given an opportunity to express their concerns and provide information about these areas. Commenters are encouraged to offer alternative sites outside of the floodplain, alternative methods to serve the same project purpose, and methods to minimize and mitigate impacts. Second, an adequate public notice program can be an important public educational tool. The dissemination of information and request for public comment about floodplains can facilitate and enhance Federal efforts to reduce the risks and mpacts associated with the occupancy and modification of these special areas. Third, as a matter of fairness, when the Federal government determines it will participate in actions taking place in floodplains, it must inform those who may be put at greater or continued risk

Written comments must be received by SCDRO at the following address on or before February 11, 2021: South Carolina Office of Resilience (SCDRO), 632 Rosewood Drive, Columbia, SC 29201, Attention: Eric Fosmire, Legal Director. A full description of the project may also be review; weekdays between 9:00 A.M. and 5:00 P.M. at the South Carolina Office of Resilience, 632 Rosewood Drive, Columbia, SC 29201. Comments may also be submitted via email to eric.fosmire@admin.ac.gov.

Published: January 27, 2021

Pre-Avisó con Revisión Publica de Actividades Propuestas para Proyectos Ubicados en Zonas de Inundaciones de 100 Años Condado de Marboro

Para: Todas las agencias, grupos è individuos interesados

Para: Todas las agencias, grupos è individuos interesados

La presente es para notificar que la oficina de Resilíencia para desastres naturales de Carolina del Sur (SCDRO) ha determinado que la siguiente acción propuesta bajo el programa de vivienda unifermillar del Huracian Plorence (HUD CDBG-DR Grants B-19-DV-45-0001/ B-19-DV-45-0002), podrá incluir sitios donde el proyecto este ubicado en zonas de inundación de 100 años. SCDRO identificará y evaluará prácticas alternativas para uticar la acción en la zona de inundación de la acción propuesta, según lo requiere la orden ejecutiva 11988, de acuerdo con las regulaciones de HUD (Departamento de Vivienda y Desarrollo Urbano) en 24 GFR 55.20 Subparte C-Procedimientos para tomar determinaciones sobre el manejo de las zonas de inundación. Para ayudar a las familias mas vulnerables en sus esfuerzos de recuperación, el estado ha desarrollado un programa de vivienda para astisfacer las necesidades de vivienda identificadas a través de la evaluación de necesidades insatisfechas que incluye: Reparación/ rehabilitación de viviendas unifamiliares existentes (1-4 unidades) viviendas o unidades de vivienda prefabricadas (MHD) reemplazo de MHU dañados; reconstrucción de viviendas unifamiliares (de 1 a 4 unidades) viviendas ou infraestructura en madera y dañadas por el desastre; asistencia limitada para reubicaciones caso por caso; reparación de viviendas unifamiliares en pero no están limitadas a la reparación o remplazo de elementos estructurales como techos, cimientos, marcos, ventanas, puertas, molduras, aislamiento, placas de yeso, pisos, plomería, accesorios electrinoses, cabitados y sistemas mecánicos, y remedición de assesso, pintura a base de prono y moho. Las actividades de reconstrucción incluirán la demolición de la unidad o riginal dañada por la tormenta, la elevación según sea necesario y la preparación y reconstrucción de una vivienda unifamiliar. El remplazo de una MHU incluirà demoler la MHU original en el sitio, retúrar los escombros e instalair una nueve a m financiará aproximadamente 500 proyectos de reparación/ reemplazo/ reconstrucción de viviendas unifamiliares, 15 proyectos de reparación de algulier y 50 adquisiciones de projectarios de viviendas en ocho (5) condados. La asistencia de compra se limita a propiedades en los condados mas afectados y en dificultades: Diflion, Horry Y Margina.

Aunque las propiedades residenciales que han sido desarrolladas y están ubicadas en la zona de inundación de 100 años generalmente no contribuyen significativamente a la función y el valor de las zonas de inundación naturales, debido al extenso desarrollo de las zonas de inundación, no es raro que haya zonas de inundación naturales en las proximidades, o incluso adyacentes a áreas desarrolladas. Las zonas de inundación naturales trindan beneficios reduciendo el riesgo a inundaciónes al dismindir la escorrentía pluvial y almacenar y transportar el agua de inundación, tala zonas de inundación naturales tambiental, como la protección del hábitat de los peces y la vida silvestre, el control natural de las inundacións el martenimiento de la calidad del agua superficial, la descarga o recarga del agua subterránca, la productividad biológica y oportunidades recreativas de mayor calidad (pescas, observación de aves, paseos en bote, etc.). Según los datos de peligro de inundación acional de FEMA, aproximadamente 63,591 acres (20,4%) de tierra en el condado de Mariboro, Carolina del Sur, se encuentra dentro de la zona de inundación de 100 años también conocida como el área de peligro de sundación se especial (SFNA). Las actividades del proyecto propuestos se limitarian a áreas previamente perturbadas en propiedades y ocurrirán en sitios residenciales despiertos previamente desarrollados en todo el condado de Mariboro, Carolina de Sur.

Hay tres propósitos principales para esté aviso. En primer lugar, las personas que puedan verse afectadas por las actividades en las zonas de inundación y aquellas que tengan interés en la protección del medio ambiente natural tendran la oportunidad de expresar sus preocupaciones y proporcionar información sobre estas áreas. Se anima a que personas ofrezcan sitios alternativos fuera de la zona de inundación, métodos alternativos para cumplir el mismo propósito del proyecto propuesto y métodos para minimizar y mitigar los impactos. En segundo lugar, un programa de notificación publica adecuado puede ser una herramienta educativa publica importante. La difusión de información y la solicitud de comentarios del publico sobre las zonas de inundación pueden facilitar y mejorar los estuarcos federales para reducir los riesgos e impactos asociados con la ocupación y modificación de estas áreas especiales. En tercer lugar, como cuestión de justicia, cuando el gobierno rederal determina que participará en las acciones que se llevarán a cabo en zonas de inundación, deberan informar a quienes pueden correr un riesgo

Comentarios escritos deben ser recibidos por SCDRO a la siguiente dirección el 11 de febrero de 2021 o antes: Oficina de Resiliencia de Carolina del Sur (SCDRO), 632 Rosewood Drive, Columbia, SC 29201. Atención: Eric Fosmire, Director Legal. También se puede revisar una descripción completa del proyecto los días de la semana entre las 9:00 a.m. y 5:00 P.M. en la oficina de Resiliencia de Carolina del Sur, 632 Rosewood Drive, Columbia, SC 29201, Los comentarios también se queden enviar por correo electrónico a eric, fosmire a admin, sc. gov.

Publicado: 27 de enero de 2021

Early Notice and Public Review of a Proposed Activity in a 100-Year Floodplain Marlboro County

To: All interested Agencies, Groups and Individuals

This is to give notice that South Carolina Office of Resilience, Disaster Recovery Office (SCDRO) has determined that the following proposed action under the Hurricane Florence Single-Family Housing Program (HUD CDBG-DR Grants B-19-DV-45-0001 / B-19-DV-45-0002), may include project sites located in the 100-year floodplain, and SCDRO will be identifying and evaluating practicable alternatives to locating the action in the floodplain and the potential impacts on the floodplain from the proposed action, as required by Executive Order 11988, in accordance with HUD regulations at 24 CFR 55.20 Subpart C Procedures for Making Determinations on Floodplain Management. To assist the most vulnerable families in their recovery efforts, the State has developed a housing program to meet the housing needs as identified through the unmet needs assessment to include: repair / rehabilitation of existing single-family (1-4 unit) stick-built housing or Manufactured Housing Units (MHUs); replacement of damaged MHUs; reconstruction of disaster-damaged stick-built single-family (1-4 unit) homes; limited relocation assistance on a case-by-case basis; single-family (1-4 unit) rental repair of stick-built properties; and acquisition / buyout. Repair / rehabilitation activities may include, but are not limited to, repair or replacement of structural elements such as roofs, foundation work, framing, windows, doors, trim, insulation, sheetrock, flooring, plumbing and electrical fixtures, wiring and mechanical systems, and remediation asbestos, lead-based paint, and mold. Reconstruction activities will include demolition of the original storm-damaged unit, site preparation, elevation as required, and reconstruction of a single-family dwelling. MHU replacement will include demolishing the original MHU on site, hauling debris away and installing a new MHU with site preparation and elevation as required. Additionally, during the execution of these activities (as deemed necessary and appropriate), the State will implement mitigation and resilience measures, such as elevation, wind resilient structures and access ramps. The Hurricane Florence Single-Family Housing Program is a multi-year project anticipated to operate from January 2021 through December 2027, or for a period of six years from the date HUD funds are obligated. While the program strives to fund as many eligible projects as funding will allow, current estimates indicate that the program will fund approximately 500 single-family repair / replacement / reconstruction projects, 15 rental repair projects and 50 homeowner buyouts across an eight (8) county area. Buyout assistance is limited to properties in the most impacted and distressed counties - Dillon, Horry, and Marion.

Although developed residential properties in the 100-year floodplain typically do not contribute significantly to the function and value of natural floodplains, due to the extensive development of floodplains, it is not uncommon for areas of natural floodplains to be present in close proximity, or even adjacent to, developed areas. Natural floodplains provide flood risk reduction benefits by slowing runoff and storing and conveying flood water. They also provide other benefits of considerable economic, social, and environmental value such as fish and wildlife habitat protection, natural flood and erosion control, surface water quality maintenance, groundwater discharge or recharge, biological productivity, and higher quality recreational opportunities (fishing, bird watching, boating, etc.). According to the FEMA National Flood Hazard data, approximately 63,591 acres (20.4%) of land in Marlboro County, South Carolina lies within the 100-Year Floodplain also known as the Special Flood Hazard Area (SFHA). The proposed project activities will be limited to the previously disturbed area of the property and will occur on previously developed, scattered residential sites throughout Marlboro County, South Carolina.

There are three primary purposes for this notice. First, people who may be affected by activities in floodplains and those who have an interest in the protection of the natural environment should be given an opportunity to express their concerns and provide information about these areas. Commenters are encouraged to offer alternative sites outside of the floodplain, alternative methods to serve the same project purpose, and methods to minimize and mitigate impacts. Second, an adequate public notice program can be an important public educational tool. The dissemination of information and request for public comment about floodplains can facilitate and enhance Federal efforts to reduce the risks and impacts associated with the occupancy and modification of these special areas. Third, as a matter of fairness, when the Federal government determines it will participate in actions taking place in floodplains, it must inform those who may be put at greater or continued risk.

Written comments must be received by SCDRO at the following address on or before February 11, 2021: South Carolina Office of Resilience (SCDRO), 632 Rosewood Drive, Columbia, SC 29201. Attention: Eric Fosmire, Legal Director. A full description of the project may also be reviewed weekdays between 9:00 A.M. and 5:00 P.M. at the South Carolina Office of Resilience, 632 Rosewood Drive, Columbia, SC 29201. Comments may also be submitted via email to eric.fosmire@admin.sc.gov.

Published: January 27, 2021

Pre-Avisó con Revisión Publica de Actividades Propuestas para Proyectos Ubicados en Zonas de Inundaciones de 100 Años Condado de Marlboro

Para: Todas las agencias, grupos e individuos interesados

La presente es para notificar que la oficina de Resiliencia para desastres naturales de Carolina del Sur (SCDRO) ha determinado que la siguiente acción propuesta bajo el programa de Vivienda Unifamiliar del Huracán Florence (HUD CDBG-DR Grants B-19-DV-45-0001/ B-19-DV-45-0002), podrá incluir sitios donde el proyecto este ubicado en zonas de inundación de 100 años. SCDRO identificará y evaluará prácticas alternativas para ubicar la acción en la zona de inundación de la acción propuesta, según lo requiere la orden ejecutiva 11988, de acuerdo con las regulaciones de HUD (Departamento de Vivienda y Desarrollo Urbano) en 24 CFR 55.20 Subparte C-Procedimientos para tomar determinaciones sobre el manejo de las zonas de inundación. Para ayudar a las familias mas vulnerables en sus esfuerzos de recuperación, el estado ha desarrollado un programa de vivienda para satisfacer las necesidades de vivienda identificadas a través de la evaluación de necesidades insatisfechas que incluye: Reparación/ rehabilitación de viviendas unifamiliares existentes (1-4 unidades) viviendas o unidades de vivienda prefabricadas (MHU) reemplazo de MHU dañados; reconstrucción de viviendas unifamiliares (de 1 a 4 unidades) con infraestructura en madera y dañadas por el desastre; asistencia limitada para reubicaciones caso por caso; reparación de viviendas unifamiliares en alquiler con infraestructura en madera (1-4 unidades); y adquisición/ compra. Las actividades de reparación/ rehabilitación incluyen, pero no están limitadas a la reparación o remplazo de elementos estructurales como techos, cimientos, marcos, ventanas, puertas, molduras, aislamiento, placas de yeso, pisos, plomería, accesorios electrónicos, cableado y sistemas mecánicos, y remedición de asbesto, pintura a base de plomo y moho. Las actividades de reconstrucción incluirán la demolición de la unidad original dañada por la tormenta, la elevación según sea necesario y la preparación y reconstrucción de una vivienda unifamiliar. El remplazo de una MHU incluirá demoler la MHU original en el sitio, retirar los escombros e instalar una nueva MHU con la preparación y elevación del sitio según sea necesario. Adicionalmente, durante la ejecución de estas actividades (según se considere necesario y apropiado), el Estado implementara medidas de mitigación y resiliencia, tales como elevación, estructuras resistentes al viento y rampas de acceso. El Programa de Vivienda Unifamiliar del Huracán Florence es un proyecto de varios años que se prevé que operará dese enero de 2021 hasta diciembre de 2027, o por un periodo de seis años a partir de la fecha en que los fondos sean asignados por HUD. A pesar de que el programa se esforzará en financiar tantos proyectos elegibles como lo permitan los fondos, las estimaciones actuales indican que el programa financiará aproximadamente 500 proyectos de reparación/ reemplazo/ reconstrucción de viviendas unifamiliares, 15 proyectos de reparación de alquiler y 50 adquisiciones de propietarios de viviendas en ocho (8) condados. La asistencia de compra se limita a propiedades en los condados mas afectados y en dificultades: Dillion, Horry Y Marion.

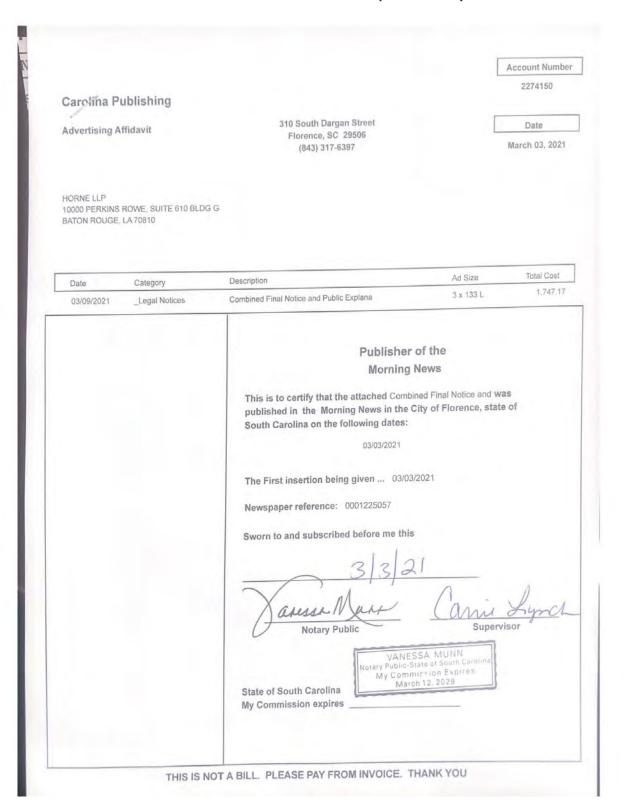
Aunque las propiedades residenciales que han sido desarrolladas y están ubicadas en la zona de inundación de 100 años generalmente no contribuyen significativamente a la función y el valor de las zonas de inundación naturales, debido al extenso desarrollo de las zonas de inundación, no es raro que haya zonas de inundación naturales en las proximidades, o incluso adyacentes a áreas desarrolladas. Las zonas de inundación naturales brindan beneficios reduciendo el riesgo a inundaciones al disminuir la escorrentía pluvial y almacenar y transportar el agua de la inundación. Las zonas de inundación naturales también brindan otros beneficios de considerable valor económico, social y ambiental, como la protección del hábitat de los peces y la vida silvestre, el control natural de las inundaciones y la erosión, el mantenimiento de la calidad del agua superficial, la descarga o recarga del agua subterránea, la productividad biológica y oportunidades recreativas de mayor calidad (pescas, observación de aves, paseos en bote, etc.). Según los datos de peligro de inundación nacional de FEMA, aproximadamente 63,591 acres (20.4%) de tierra en el condado de Marlboro, Carolina del Sur, se encuentra dentro de la zona de inundación de 100 años también conocida como el área de peligro de inundación especial (SFHA). Las actividades del proyecto propuesto se limitarán a áreas previamente perturbadas en propiedades y ocurrirán en sitios residenciales despiertos previamente desarrollados en todo el condado de Marlboro, Carolina de Sur.

Hay tres propósitos principales para este aviso. En primer lugar, las personas que puedan verse afectadas por las actividades en las zonas de inundación y aquellas que tengan interés en la protección del medio ambiente natural tendrán la oportunidad de expresar sus preocupaciones y proporcionar información sobre estas áreas. Se anima a que personas ofrezcan sitios alternativos fuera de la zona de inundación, métodos alternativos para cumplir el mismo propósito del proyecto propuesto y métodos para minimizar y mitigar los impactos. En segundo lugar, un programa de notificación publica adecuado puede ser una herramienta educativa publica importante. La difusión de información y la solicitud de comentarios del publico sobre las zonas de inundación pueden facilitar y mejorar los esfuerzos federales para reducir los riesgos e impactos asociados con la ocupación y modificación de estas áreas especiales. En tercer lugar, como cuestión de justicia, cuando el gobierno federal determina que participará en las acciones que se llevarán a cabo en zonas de inundación, deberan informar a quienes puedan correr un riesgo mayor o continuo.

Comentarios escritos deben ser recibidos por SCDRO a la siguiente dirección el 11 de febrero de 2021 o antes: Oficina de Resiliencia de Carolina del Sur (SCDRO), 632 Rosewood Drive, Columbia, SC 29201. Atención: Eric Fosmire, Director Legal. También se puede revisar una descripción completa del proyecto los días de la semana entre las 9:00 a.m. y 5:00 P.M. en la oficina de Resiliencia de Carolina del Sur, 632 Rosewood Drive, Columbia, SC 29201. Los comentarios también se pueden enviar por correo electrónico a eric.fosmire@admin.sc.gov.

Publicado: 27 de enero de 2021

Exhibit C-3. Final Notice and Public Review of a Proposed Activity in a 100-Year



Combined Final Notice and Public Explanation of a Proposed Activity in a 100-Year Floodplain and Finding of No Significant impact and flotice of intent to Request Release of Funds Mailbord County

Auren 3, 7021

utif Carellina Office of Resiliector. Dinaster Recovery Office (SCDRD) E Reservoort Office Smith Carellina 29201

These notices shall satisfy three separate but related procedural requirements for activities to be undertaken by the South Carolina Cirica of haulitene, Disaster Recovery Office (SCDRO). The prepased activities will assist Mariboro County residents affected by Hurricane Finance, a presidentially desirated bloader.

REQUEST FOR RELEASE OF FUNDS

SEQUEST FOR RELEASE OF THREE SCRICK WIll salemit a request to the Department of Hauseing and Urban Development (NUD) for this evidence of Committee Development Block Grant Disaster Recovery (CDIG-OB) funds under Title 1 of the Heading and Community Development Act 1 Uza (Committee Development Block Grant Disaster Recovery (CDIG-OB) funds under Title 1 of the Heading and Community Development Act 1 Uza (CDIG-OB) and COMMUNITY (CDIG-OB)

THAL NOTICE AND PUBLIC EXPLANATION OF A PROPOSED ACTIVITY IN A 100-YEAR FLOODPLAIN

FIRMA INCLUDE, and FORCE LES ARRESTS OF the Conducted an evaluation as required by Executive Order 1088, in accordance with HOD requisitions at 14 CFR 5.3.29 Subpart C Procedures for Making Determinations on Floodplain Management. The activity is floring under HOD requisitions at 14 CFR 5.3.29 Subpart C Procedures for Making Determinations on Floodplain Management. The activity is floring for the Furricane of foreign single-foreign control of foreign control of foreign single-foreign control of foreign control of foreign single-foreign control of foreign control

Derental repair projects and so nonewomer buyouts across an eight (SE county area, including harmone bundity).

Although developed residential projecties in the 100-year floodgiain typically do not contribute significantly to the function and violate of individual floodgiains, the total contribute significantly to the function and violate projections of floodgiains, in not uncommon for areas of natural floodgiains to be in close projections, adjacent to, developed areas. Natural floodgiains provide flood risk reduction benefits by slowing runoit and action and consequence of the project of considerable economic, lockial, and environmental values each as find and violating hardward and violating hardward and evidential project project to project pro

residential sifes throughout Maribure County, South Carolina.

SCRDO has considered the following alternatives and militation measures to be taken to minimize adverse impacts and to restore and juminate adverse intention to the restorement for the reconstruction and structures in the 100-year floodplain are significantly more fixely to experience flood damage, in anothers to reconstruction activities give into addressing the housing needs of the most vulnerable and davar operfundably impacts and so floor to continue the south program from a post of the program is past to part and the program and implement? Commissional professional pro

alternative in very limited circumstances, to be considered on a Case-by-Case Dass when on Septembers may be under the Very Med.

How the control of the Case-by-Case Dass septembers is to implement the proposed circumstance, when proposed circumstances are considered to the Case-by-Case Dass when the Case-by-Case Dass when the Case-by-Case Dass will be in compliance with state and local floodplain species upon the Case-by-Case Dass when the Case-by-Case Dass will be in compliance with state and local floodplain projects with the Case-by-Case-by

PROBLEMS AND A SECOND SECURITY OF THE PROPERTY OF THE PROPERTY

here are three prismary purposes for this final floodplain notice. First, people who may be affected by activities in floodplains and these who may be affected by activities in floodplains and these who may be affected by activities in floodplains and these who may be affected by activities in floodplains and these who may be affected by activities in floodplains and provide information bout these greats, Second, as adequate poblic notice program can be an important quotic educational tool. The disassemation of information to the provided program of the provided program of the disassemation of information considered in the provided program of the disassemation of information to the provided provided provided provided provided program of information to the provided pr

The SCORD has determined that the project will have no significant (moact on the flumon or natural environment. Therefore, an Environment amount of the National Environment and Entry Act of 1999 (NEPA) is not required. Additional prolect information is contained at the International Review Record (ERV) on the at the South Carolline Stasset Reveryer Office, located at 6.2 Possevocod Drive, Columbia. SC 2501 molline at https://admin.sc.gov/SCORD/HU0docs and may be examined or copied wereflays between 500 8.44 and 500 9.44.

USLIC COMMENTS

The proposed project will provide unjently needed safe and sanitary housing to residents impasted by himmone (I) socie, a Previolential Declared Disaster, Therefore, as provided by referral regulations at 24 CFR \$2.31(b), \$CORD it is obtaining the service and impact and Models of Intent of Neederland (I) and prior to the submission of the RROF to HUM. Any advantage, we appear assume written comments an these notices or the LRR to the South Catalina Office of Residence, Disaster Recovery Office (I) and I submission of the SOUTH OFFI AND ANY advantage, or appear and the south Catalina Office of Residence, Disaster Recovery Office (I) Comments and I south the SOUTH OFFI AND ANY ADVANTAGE ANY ADVANTAGE AND ANY ADVANTAGE AND ANY ADVANTAGE ANY ADVANTAGE AND ANY ADVANTAGE ANY ADVANTAGE AND ANY ADVANTAGE AND ANY ADVANTAGE AND ANY ADVANT

NVIRONMENTAL CERTIFICATION

the South Carolina Office of Restlience, Disaster Recovery Office (SCDRO) certifies (0 HVD (ba) Enc Foamer, as a separative SCDRO, conscent to accept the jurisdiction of the Federal Carolina is a brought to enforce responsibilities in the separative state of the certification of the certification of the certification of the certification statement of the certification of the certification statement of the certification of the

DEJECTIONS TO RELEASE OF FUNDS.

OBJECTIONS TO SILEACE OF PUNDS:

The proposed project will greatly underlied sale and sanitary housing to inside an instituted by his area as a support of the project of t

urblying Officer: Electronning, Legal Develor, South Farclina Liftics of Response Condition (Continued States)

Account Number 2274150

Carolina Publishing

Advertising Affidavit

310 South Dargan Street Florence, SC 29506 (843) 317-6397

Date

March 03, 2021

HORNE LLP 10000 PERKINS ROWE, SUITE 610 BLDG G BATON ROUGE, LA 70810

Date	Category	Description	Ad Size	Total Cost
03/09/2021	_Legal Notices	Aviso Final Combinado y Explicación Públ	3 x 152 L	1,991.98
		Publisher	of the	
		Morning News		
This is to certify that the attached A published in the Morning News in South Carolina on the following dat			he City of Florence, state of	
		03/03/2021		
	The First insertion being		3/2021	
		Newspaper reference: 0001225058		
		Sworn to and subscribed before me this	3	
		Notary Put	NESSA MUNN Sitio-9tate of South Carolina formmission Expires June 12, 2029	
		State of South Carolina My Commission expires	March 12, 2029	2

THIS IS NOT A BILL. PLEASE PAY FROM INVOICE. THANK YOU

icia de Carolina del Sur. Oficina de recuperación ante desastres Naturales (ACURO) Officina de resiliencia de Carolina (632 Rosserood Drive Desumbla, Carolina del Sur, 1920)

DEICITUD DE LIBERACIÓN DE FONDOS

VISO TINAL Y EXPLICACION PÚBLICA DE UNA ACTIVIDAD PROPUESTA EN ZOHAS DE INUNDACION DE LOS AÑOS.

AVISO TIMAL Y EXPLICACION POBLICA DE UNA ACTIVIDAN PROPUESTA I IV JOUANS DE INNOMACIÓN DE L'OX AÑOS.

Esto es para nerificar que la SCORÓ ha realizade una evaluación segon lo requiere la arizar el justicia 11588, de acuradó con las regulacións de UNIO en CRES 255 abbarnit C Proceedinarios para bornal determinacións; sobre si mande de envos de impostación. La advivibil esta financiada por el Programa de Vivienda trollado de unión de la composta carácter de unión de la composta esta de unión de la composta carácter de la composta esta de la composta esta de la composta de

50 adquisiciones de propietarios de viviendas en ochis (B) condidos ârea, incluída el condido de Marthora.

Kunque le se propietades residenciales que han sido desarrolladas y están ubicadas en la zona de inundación de 100 años generalmente no promotivo y están price a consultar en la consultación adversos decarrollos de se consultados naturales, en las propietades en las proximidades, en anticados naturales con las proximidades, en anticados naturales con las proximidades, en propietades consultados en las proximidades, en las proximidades, en anticados naturales con las proximidades, en las proximidades de las proximidades, en las proximidades de las proximidades del proximidades

el fana de peligra de investado en destrutorio. Carolina del Sur, se exceuenta debeto de la zena de inuntación del pode destamblem conseque vermi periode y courtrian en albia residenciales dedepertos previamente de carriolación de investado de la composition de la composition del proprio de la composition del proprio de la composition de la composition del proprio de la composition del proprio del p

HUDdocs y puede ser examinado o copiado entre semana entre las 9:00 a.m. y 5:00 P.M.
Hay tres propósitos principales para este avirso fieal. En primer lugar, las perenas que puedan verze decidada por las actividades en las 20:00 a.m. y 5:00 P.M.
Hay propositoral de la completa de la profesción del medio ambierte natural tendra la sportación de vergear sus procesos de la conse del la conse de la conse del la conse de la conse de la con

La SCRRO ha determinado que el proyecto no tendrá un impacto significativo a el medio ambiente humano o natural. Por lo tanto, no se reciuirre
La SCRRO ha determinado que el proyecto no tendrá un impacto significativo a el medio ambiente humano o natural. Por lo tanto, no se reciuirre
una Declaración de impacto de minima de minima de la la composição de composição de la composi

La Officia de Resiliencia de Carolina del Sur, Diciona de recuperación ante desastres Naturales (SCORC) certifica a trito que tris Formire, en su la Officia de Resiliencia de Carolina del Sur, Diciona de recuperación de los Tribunates Rederates si se tribito han accede para hacer campile resilidad de Director Legal de SCORC, consciente en accepto la jurisdicción de los Tribunates Rederates si se tribito han accede para hacer campile as reconscitationes en relación en consecuencia de la consecuencia de la consecuencia de la consecuencia de la confidencia de la conf

BJECIONES A LA LIBERACIÓN DE FONDOS

DESCIONES À LA LIBERACION DE PONDOS

3 projecto promisso proporcionaré viviendas seguiros e logistricas qué las nocesitan con urganos a los residentes plácitación por el suracian l'apresent per proporcionaré viviendas seguiros e logistricas por la Latina, seguir los dispuesto por las regulaciones financiales en 14 cille 36.31 fb. el 50.000 l'apresenta de la Ballacia de l'apresenta de Seguiros de l'apresentación de Seguiros de l'apresentación de Seguiros de l'apresentación de Seguiros de l'apresentación de l'apresentación de l'apresentación de l'apresentación de Regulación de l'apresentación de Regulación de l'apresentación de l'apresentación de Regulación de l'apresentación de Regulación de l'apresentación de Regulación de l'apresentación de l'

The second second parties parallel that have the company of the second parties and a second parties before the

Combined Final Notice and Public Explanation of a Proposed Activity in a 100-Year Floodplain and Finding of No Significant Impact and Notice of Intent to Request Release of Funds Marlboro County

March 3, 2021

South Carolina Office of Resilience, Disaster Recovery Office (SCDRO) 632 Rosewood Drive Columbia, South Carolina 29201

These notices shall satisfy three separate but related procedural requirements for activities to be undertaken by the South Carolina Office of Resilience, Disaster Recovery Office (SCDRO). The proposed activities will assist Marlboro County residents affected by Hurricane Florence, a Presidentially Declared Disaster.

REQUEST FOR RELEASE OF FUNDS

On or about March 19, 2021, the SCDRO will submit a request to the Department of Housing and Urban Development (HUD) for the release of Community Development Block Grant Disaster Recovery (CDBG-DR) funds under Title I of the Housing and Community Development Act of 1974 (42 U.S.C. 5301 et seq.), as amended, and appropriated by the Supplemental Appropriations for Disaster Relief Act, 2018 (Pub. L. 115–254) and the Additional Supplemental Appropriations for Disaster Relief Act, 2019 (Pub. L. 116–20), to undertake a project known as Hurricane Florence Single-Family Housing Program (HUD CDBG-DR Grants B-19-DV-45-0001 / B-19-DV-45-0002) for the purpose of repair / rehabilitation, reconstruction, replacement and acquisition/buyout of single-family housing. SCDRO has allocated an estimated \$72,075,000 in funding for the Hurricane Florence Single-Family Housing Program across an eight (8) county area. In accordance with the requirement to expend 80% (\$57,660,000) of funds within the most impacted and distressed counties (Marion, Horry and Dillon), SCDRO estimates \$2,883,000 in CDBG-DR funding will be expended on program activities in Marlboro County.

FINAL NOTICE AND PUBLIC EXPLANATION OF A PROPOSED ACTIVITY IN A 100-YEAR FLOODPLAIN

This is to give notice that the SCDRO has conducted an evaluation as required by Executive Order 11988, in accordance with HUD regulations at 24 CFR 55.20 Subpart C Procedures for Making Determinations on Floodplain Management. The activity is funded under the Hurricane Florence Single-Family Housing Program under HUD grants B-19-DV-45-0001 and B-19-DV-45-0002. The proposed project(s) are located at scattered sites that have not yet been identified in Marlboro County. The project will assist the most vulnerable families in their recovery efforts, by meeting their housing needs through the repair / rehabilitation of existing single-family (1-4 unit) housing; replacement of damaged Manufactured Housing Units (MHUs); reconstruction of disaster-damaged stick-built single-family (1-4 unit) homes; limited relocation assistance on a case-by-case basis; single-family (1-4 unit) rental repair; and acquisition / buyout. While the program strives to fund as many eligible projects as funding will allow, current estimates indicate that the program will fund approximately 500 single-family repair / replacement / reconstruction projects, 15 rental repair projects and 50 homeowner buyouts across an eight (8) county area, including Marlboro County.

Although developed residential properties in the 100-year floodplain typically do not contribute significantly to the function and value of natural floodplains, due to the extensive development of floodplains, it is not uncommon for areas of natural floodplains to be in close proximity, or even adjacent to, developed areas. Natural

floodplains provide flood risk reduction benefits by slowing runoff and storing and conveying flood water. They also provide other benefits of considerable economic, social, and environmental value such as fish and wildlife habitat protection, natural flood and erosion control, surface water quality maintenance, groundwater discharge or recharge, biological productivity, and higher quality recreational opportunities (fishing, bird watching, boating, etc.). According to the FEMA National Flood Hazard data, approximately 63,591 acres (20.4%) of land in Marlboro County, South Carolina lies within the 100-Year Floodplain also known as the Special Flood Hazard Area (SFHA). The proposed project activities will be limited to the previously disturbed area of the property and will occur on previously developed, scattered residential sites throughout Marlboro County, South Carolina.

SCDRO has considered the following alternatives and mitigation measures to be taken to minimize adverse impacts and to restore and preserve natural and beneficial values:

- Not implementing the proposed action in the 100-year floodplain. Doing so would significantly inhibit
 the program's rehabilitation and reconstruction activities given that structures in the 100-year floodplain
 are significantly more likely to experience flood damage, in addition to preventing the program from
 addressing the housing needs of the most vulnerable and disproportionally impacted residents of South
 Carolina.
- Commissioning infrastructure projects to achieve community-wide flood protection. It may take many
 years to study, design and implement such projects which does not accomplish the Program's goal to
 primarily consider and meet the unmet housing recovery needs of these communities. Such projects can
 be cost-prohibitive and typically offer only limited flood protection to a finite area and number of
 structures.
- 3. Exclusively implement acquisition of damaged structures in the 100-year floodplain for demolition and conversion to green space to the exclusion of repair, reconstruction and replacement. This would further reduce the availability and affordability of housing stock for the most vulnerable populations within the community. Most of these residents would continue to live in the SFHA, in damaged, unsafe, and unsanitary housing. The program has opted to include this alternative within its project activities, as a means of offering assistance for properties that might otherwise not be eligible for assistance while simultaneously reducing future flood risk.
- 4. Relocating all projects outside of the 100-year floodplain. This is exorbitantly expensive and would vastly increase the cost of each individual housing project, thereby drastically reducing the number of projects the program could potentially fund. SCDRO has opted to allow this alternative in very limited circumstances, to be considered on a case-by-case basis when an applicant may be unable to receive a replacement MHU.
- 5. The most practicable alternative for most applicants is to implement the proposed action (repair, reconstruct, or replace single-family housing) in the 100-year floodplain with hazard mitigation requirements. This will be in compliance with state and local floodplain protection procedures. All rehabilitation projects will comply with the current HUD Housing Quality Standards (HQS). Construction methods that emphasize quality, durability, energy efficiency, sustainability, and mold resistance will be implemented. All rehabilitation, reconstruction, and new construction will be designed to incorporate principles of sustainability, including water and energy efficiency, resilience, and mitigation against the impact of future disasters, with the implementation of home construction standards. All residential structures located in the 100-year floodplain that receive assistance for new construction, repair of substantial damage, or substantial improvement, must be elevated with the lowest floor, including the basement, at least two feet above the 1-percent annual floodplain. Residential structures with no dwelling units and no residents below two feet above the 1-percent annual floodplain. The owners of all properties in the 100-year floodplain, will be required to obtain and maintain flood insurance and are

required to notify prospective future owners of the requirement to maintain flood insurance regardless of the transfer of ownership. Additionally, SCDRO will implement resilient practices to ensure the viability, durability and accessibility of replacement mobile homes.

SCDRO has reevaluated the alternatives to building in the floodplain and has determined that while alternative five is the most practicable alternative, when feasible, alternatives 3 and 4 will be offered. Environmental files that document compliance with steps 3 through 6 of Executive Order 11988, are available for public inspection, review and copying upon request at the South Carolina Disaster Recovery Office, located at 632 Rosewood Drive, Columbia, SC 29201 or online at https://admin.sc.gov/SCDRO/HUDdocs and may be examined or copied weekdays between 9:00 A.M. and 5:00 P.M.

There are three primary purposes for this final floodplain notice. First, people who may be affected by activities in floodplains and those who have an interest in the protection of the natural environment should be given an opportunity to express their concerns and provide information about these areas. Second, an adequate public notice program can be an important public educational tool. The dissemination of information and request for public comment about floodplains can facilitate and enhance Federal efforts to reduce the risks and impacts associated with the occupancy and modification of these special areas. Third, as a matter of fairness, when the Federal government determines it will participate in actions taking place in floodplains, it must inform those who may be put at greater or continued risk.

FINDING OF NO SIGNIFICANT IMPACT

The SCDRO has determined that the project will have no significant impact on the human or natural environment. Therefore, an Environmental Impact Statement under the National Environmental Policy Act of 1969 (NEPA) is not required. Additional project information is contained in the Environmental Review Record (ERR) on file at the South Carolina Disaster Recovery Office, located at 632 Rosewood Drive, Columbia, SC 29201 or online at https://admin.sc.gov/SCDRO/HUDdocs and may be examined or copied weekdays between 9:00 A.M. and 5:00 P.M.

PUBLIC COMMENTS

The proposed project will provide urgently needed safe and sanitary housing to residents impacted by Hurricane Florence, a Presidentially Declared Disaster. Therefore, as provided by federal regulations at 24 CFR 58.33(b), SCDRO is publishing the combined Finding of No Significant Impact and Notice of Intent to Request Release of Funds prior to the submission of the RROF to HUD. Any individual, group, or agency may submit written comments on these notices or the ERR to the South Carolina Office of Resilience, Disaster Recovery Office (SCDRO). Comments may be submitted to the attention of Eric Fosmire, Legal Director at SCDRO, 632 Rosewood Drive, Columbia, SC 29201, or by email at eric.fosmire@admin.sc.gov. All comments received by March 18, 2021 will be considered by the SCDRO prior to authorizing submission of a request for release of funds. Comments should specify which Notice they are addressing.

ENVIRONMENTAL CERTIFICATION

The South Carolina Office of Resilience, Disaster Recovery Office (SCDRO) certifies to HUD that Eric Fosmire, in his capacity as Legal Director at SCDRO, consents to accept the jurisdiction of the Federal Courts if an action is brought to enforce responsibilities in relation to the environmental review process and that these responsibilities have been satisfied. HUD's approval of the certification satisfies its responsibilities under NEPA and related laws

and authorities and allows the South Carolina Office of Resilience, Disaster Recovery Office (SCDRO) to use Program funds.

OBJECTIONS TO RELEASE OF FUNDS

The proposed project will provide urgently needed safe and sanitary housing to residents impacted by Hurricane Florence, a Presidentially Declared Disaster. Therefore, as provided by federal regulations at 24 CFR 58.33(b), SCDRO is publishing the combined Finding of No Significant Impact and Notice of Intent to Request Release of Funds prior to the submission of the RROF to HUD. HUD will accept objections to its release of funds and the SCDRO's certification for a period of fifteen days following the anticipated submission date or its actual receipt of the request (whichever is later) only if they are on one of the following bases: (a) the certification was not executed by the Certifying Officer of the SCDRO; (b) the SCDRO has omitted a step or failed to make a decision or finding required by HUD regulations at 24 CFR part 58; (c) the grant recipient or other participants in the development process have committed funds, incurred costs or undertaken activities not authorized by 24 CFR Part 58 before approval of a release of funds by HUD; or (d) another Federal agency acting pursuant to 40 CFR Part 1504 has submitted a written finding that the project is unsatisfactory from the standpoint of environmental quality. Objections must be prepared and submitted in accordance with the required procedures (24 CFR Part 58, Sec. 58.76) and shall be addressed to Aaron B. Gagné, Disaster Recovery and Special Issues Division, CPD, HUD; 1835 Assembly Street, 13th Floor, Columbia, SC 29201-2460 or via email to Aaron.B.Gagne@hud.gov. Potential objectiors should contact HUD to verify the actual last day of the objection period.

Certifying Officer: Eric Fosmire, Legal Director, South Carolina Office of Resilience, Disaster Recovery Office

Aviso Final Combinado y Explicación Pública de Actividades Propuestas para Proyectos Ubicados en Zonas de Inundación de 100 Años Junto con el Hallazgo de Ningún Impacto Significativo y Aviso de Intención de Solicitar la Liberación de Fondos Condado de Marlboro

Marzo 3, 2021

Oficina de resiliencia de Carolina del Sur, Oficina de recuperación ante desastres Naturales (SCDRO) 632 Rosewood Drive Columbia, Carolina del Sur, 29201

Estos avisos deberán satisfacer tres requisitos de procedimientos separados pero relacionados para las actividades que realizará la Oficina de resiliencia de Carolina del Sur, Oficina de recuperación ante desastres naturales (SCDRO). Las actividades propuestas ayudarán a los residentes del condado de Marlboro afectados por el Huracán Florence, un desastre declarado presidencialmente.

SOLICITUD DE LIBERACIÓN DE FONDOS

En o alrededor de Marzo 19, 2021, el SCDRO enviará una solicitud al Departamento de Vivienda y Desarrollo Urbano (HUD, por sus siglas en inglés) para la liberación de fondos de la Subvención de Desarrollo Comunitario para la recuperación en casos de desastre (CDBG-DR, por sus siglas en inglés) bajo el Título I de la Ley de Vivienda y Desarrollo Comunitario de 1974 (42 USC 5301 et seq.), Según enmendada y aprobada por la Ley de Apropiaciones Suplementarias para Alivio de Desastres, 2018 (Pub. L. 115-254) y la Ley de Apropiaciones Adicionales para Alivio de Desastres, 2019 (Pub. L. 116-20), para emprender un proyecto conocido como Programa de Vivienda Unifamiliar del Huracán Florence (Subvenciones HUD CDBG-DR B-19-DV-45-0001 / B-19-DV-45-0002) con el propósito de reparación / rehabilitación, reconstrucción, reemplazo y adquisición / compra de vivienda unifamiliar. SCDRO ha asignado un estimado de \$72,075,000 en fondos para el Programa de Vivienda Unifamiliar del Huracán Florence en un área de ocho (8) condados. De acuerdo con el requisito de gastar el 80% (\$57.660.000) de los fondos en los condados más afectados y en dificultades (Marion, Horry y Dillon), SCDRO estima que se gastarán \$2,883,000 en fondos CDBG-DR en actividades del programa en el condado de Marlboro.

AVISO FINAL Y EXPLICACIÓN PÚBLICA DE UNA ACTIVIDAD PROPUESTA EN ZONAS DE INUNDACIÓN DE 100 AÑOS

Esto es para notificar que la SCDRO ha realizado una evaluación según lo requiere la orden ejecutiva 11988, de acuerdo con las regulaciones de HUD en CFR 55.20 Subparte C Procedimientos para tomar determinaciones sobre el manejo de zonas de inundación. La actividad está financiada por el Programa de Vivienda Unifamiliar del Huracán Florence bajo las subvenciones B-19-DV-45-0001 y B-19-DV-45-0002 del HUD. Los proyectos propuestos están ubicados en sitios dispersos que aún no se han identificado en el condado de Marlboro. El proyecto ayudará a las familias más vulnerables en sus esfuerzos de recuperación, satisfaciendo sus necesidades de vivienda mediante la reparación / rehabilitación de viviendas unifamiliares existentes (1-4 unidades); reemplazo de Unidades de Vivienda Prefabricadas (MHU) dañadas; reconstrucción de viviendas unifamiliares (de 1 a 4 unidades) construidas en una infraestructura en madera y dañadas por el desastre; asistencia limitada para la reubicación caso por caso; reparación de alquiler de viviendas unifamiliares (1-4 unidades); y adquisición / compra. Si el programa se esfuerza por financiar tantos proyectos elegibles como lo permitan los fondos, las estimaciones actuales indican que el programa financiará aproximadamente 500 proyectos de reparación / reemplazo / reconstrucción de viviendas unifamiliares, 15 proyectos de reparación de alquiler y 50 adquisiciones de propietarios de viviendas en ocho (8) condados área, incluido el condado de Marlboro.

Aunque las propiedades residenciales que han sido desarrolladas y están ubicadas en la zona de inundación de 100 años generalmente no contribuyen significativamente a la función y el valor de las zonas de inundación naturales, debido al extenso desarrollo de las zonas de inundación, no es raro que haya zonas de inundación naturales en las proximidades, o incluso adyacentes a áreas desarrolladas. Las zonas de inundación naturales brindan beneficios reduciendo el riesgo a inundaciones al disminuir la escorrentía pluvial y almacenar y transportar el agua de la inundación. Las zonas de inundación naturales también brindan otros beneficios de considerable valor económico, social y ambiental, como la protección del hábitat de los peces y la vida silvestre, el control natural de las inundaciones y la erosión, el mantenimiento de la calidad del agua superficial, la descarga o recarga del agua subterránea, la productividad biológica y oportunidades recreativas de mayor calidad (pescas, observación de aves, paseos en bote, etc.). Según los datos de peligro de inundación nacional de FEMA, aproximadamente 63,591 acres (20.4%) de tierra en el condado de Marlboro, Carolina del Sur, se encuentra dentro de la zona de inundación de 100 años también conocida como el área de peligro de inundación especial (SFHA). Las actividades del proyecto propuesto se limitarán a áreas previamente perturbadas en propiedades y ocurrirán en sitios residenciales despiertos previamente desarrollados en todo el condado de Marlboro, Carolina de Sur.

La SCDRO ha considerado las siguientes alternativas y medidas de mitigación que se deben tomar para minimizar los impactos adversos y restaurar y preservar los valores naturales:

- 1. No implementar las acciones propuestas en zonas de inundación de 100 años. Hacerlo inhibiría significativamente las actividades de rehabilitación y reconstrucción del programa, dado que las estructuras en las zonas de inundación de 100 años tienen muchas más probabilidades de sufrir daños por inundaciones, además de evitar que el programa aborde las necesidades de vivienda de los residentes más vulnerables y afectados de manera desproporcionada de Carolina del Sur.
- 2. Proponer proyectos de infraestructura para lograr protección contra inundaciones en toda la comunidad. Puede que tome muchos el estudiar, diseñar e implementar tales proyectos y no lograrían la meta del programa que es considerar y satisfacer principalmente las necesidades de recuperación de viviendas insatisfechas de estas comunidades. Dichos proyectos pueden tener un costo prohibitivo y, por lo general, solo ofrecen una protección limitada contra inundaciones en un área finita y en un número de estructuras.
- 3. Implementar exclusivamente la adquisición de estructuras dañadas por las zonas de inundación de 100 años para su demolición y conversión a espacios verdes con exclusión de reparación, reconstrucción y reemplazo. Esto reduciría aún más la disponibilidad y asequibilidad del parque de viviendas para las poblaciones más vulnerables dentro de la comunidad. La mayoría de estos residentes seguirían viviendo en la SFHA, en viviendas dañadas, inseguras e insalubres. El programa ha optado por incluir esta alternativa dentro de las actividades de su proyecto, como un medio de ofrecer asistencia para propiedades que de otro modo no serían elegibles para recibir asistencia y al mismo tiempo reducir el riesgo de inundaciones futuras.
- 4. Reubicar todos los proyectos fuera de la zona de inundación de 100 años. Esto es exorbitantemente caro y aumentaría enormemente el costo de cada proyecto de vivienda individual, reduciendo así drásticamente la cantidad de proyectos que el programa podría financiar. La SCDRO ha optado por permitir que esta alternativa en circunstancias muy limitadas se considere caso por caso cuando un solicitante no pueda recibir una MHU de reemplazo.
- 5. La alternativa más practicable para la mayoría de los solicitantes es implementar la acción propuesta (reparar, reconstruir o reemplazar viviendas unifamiliares) en la zona de inundación de 100 años con requisitos de mitigación de peligros. Esto cumplirá con los procedimientos de protección de llanuras de inundación estatales y locales. Todos los proyectos de rehabilitación cumplirán con los Estándares de Calidad de Vivienda (HQS, por sus siglas en inglés) actuales de HUD. Se implementarán métodos de construcción que enfatizan la calidad, durabilidad, eficiencia energética, sustentabilidad y resistencia al

moho. Toda la rehabilitación, reconstrucción y nueva construcción se diseñará para incorporar principios de sostenibilidad, incluida la eficiencia del agua y la energía, la resiliencia y la mitigación contra el impacto de desastres futuros, con la implementación de estándares de construcción de viviendas. Todas las estructuras residenciales ubicadas en la llanura aluvial de 100 años que reciben asistencia para nuevas construcciones, reparación de daños sustanciales o mejoras sustanciales, deben elevarse con el piso más bajo, incluido el sótano, al menos dos pies por encima de la elevación anual de la llanura aluvial del 1 por ciento. Las estructuras residenciales sin unidades de vivienda y sin residentes por debajo de dos pies por encima de la llanura de inundación anual del 1 por ciento, deben estar elevadas o protegidas contra inundaciones hasta al menos dos pies por encima de la llanura de inundación anual del 1 por ciento. Los propietarios de todas las propiedades en la llanura aluvial de 100 años deberán obtener y mantener un seguro contra inundaciones y deben notificar a los futuros propietarios sobre el requisito de mantener un seguro contra inundaciones independientemente de la transferencia de propiedad. Además, SCDRO implementará prácticas resilientes para garantizar la viabilidad, durabilidad y accesibilidad de las casas móviles de reemplazo.

SCDRO ha reevaluado las alternativas a la construcción en las zonas de inundación y ha determinado que si bien la alternativa cinco es la alternativa más practicable, cuando sea factible, se ofrecerán las alternativas 3 y 4. Los archivos ambientales que documentan el cumplimiento de los pasos 3 a 6 de la Orden Ejecutiva 11988, están disponibles para inspección pública, revisión y copia a solicitud en la Oficina de Recuperación por Desastre de Carolina del Sur, ubicada en 632 Rosewood Drive, Columbia, SC 29201 o en línea en https://admin.sc.gov/SCDRO/HUDdocs y puede ser examinado o copiado entre semana entre las 9:00 a.m. y 5:00 P.M.

Hay tres propósitos principales para este aviso final. En primer lugar, las personas que puedan verse afectadas por las actividades en las zonas de inundación y aquellas que tengan interés en la protección del medio ambiente natural tendrán la oportunidad de expresar sus preocupaciones y proporcionar información sobre estas áreas. Se anima a que personas ofrezcan sitios alternativos fuera de la zona de inundación, métodos alternativos para cumplir el mismo propósito del proyecto propuesto y métodos para minimizar y mitigar los impactos. En segundo lugar, un programa de notificación publica adecuado puede ser una herramienta educativa publica importante. La difusión de información y la solicitud de comentarios del público sobre las zonas de inundación pueden facilitar y mejorar los esfuerzos federales para reducir los riesgos e impactos asociados con la ocupación y modificación de estas áreas especiales. En tercer lugar, como cuestión de justicia, cuando el gobierno federal determina que participará en las acciones que se llevarán a cabo en zonas de inundación, deberán informar a quienes puedan correr un riesgo mayor o continuo.

AUSENCIA DE IMPACTO SIGNIFICATIVO

La SCDRO ha determinado que el proyecto no tendrá un impacto significativo a el medio ambiente humano o natural. Por lo tanto, no se requiere una Declaración de Impacto Ambiental bajo la Ley de Política Ambiental Nacional de 1969 (NEPA). Información adicional del proyecto se encuentra en el Registro de Revisión Ambiental (ERR, por sus signas en inglés) archivado en la Oficina de Recuperación por Desastre de Carolina del Sur, ubicada en 632 Rosewood Drive, Columbia, SC 29201 o en línea en https://admin.sc.gov/SCDRO/HUDdocs y puede ser examinado o copiado entre semana entre las 9:00 a.m. y 5:00 P.M.

COMENTARIOS PÚBLICOS

El proyecto propuesto proporcionará viviendas seguras e higiénicas que se necesitan con urgencia a los residentes afectados por el huracán Florence, un desastre declarado presidencialmente. Por lo tanto, según lo

dispuesto por las regulaciones federales en 24 CFR 58.33 (b), El SCDRO está publicando el Hallazgo de Impacto No Significativo combinado con el Aviso de Intención de Solicitar Liberación de Fondos (RROF, por sus siglas en inglés), simultáneamente con la presentación del RROF al HUD. Cualquier individuo, grupo o agencia puede enviar comentarios por escrito sobre estos avisos o el ERR a la Oficina de Resiliencia de Carolina del Sur, Oficina de recuperación ante desastres Naturales (SCDRO). Los comentarios pueden enviarse a la atención de Eric Fosmire, Director Legal de SCDRO, 632 Rosewood Drive, Columbia, SC 29201, o por correo electrónico a eric.fosmire@admin.sc.gov. Todos los comentarios recibidos antes de Marzo 18, 2021 serán considerados por el SCDRO antes de autorizar la presentación de una solicitud de liberación de fondos. Los comentarios deben especificar a qué Aviso se dirigen.

CERTIFICACIÓN AMBIENTAL

La Oficina de Resiliencia de Carolina del Sur, Oficina de recuperación ante desastres Naturales (SCDRO) certifica a HUD que Eric Fosmire, en su calidad de Director Legal de SCDRO, consiente en aceptar la jurisdicción de los Tribunales Federales si se inicia una acción para hacer cumplir las responsabilidades en relación con el proceso de revisión ambiental y que se hayan cumplido estas responsabilidades. La aprobación de la certificación por parte de HUD satisface sus responsabilidades según la NEPA y las leyes y autoridades relacionadas y permite que la Oficina de Resiliencia de Carolina del Sur, Oficina de recuperación ante desastres Naturales (SCDRO) utilice los fondos del Programa.

OBJECIONES A LA LIBERACIÓN DE FONDOS

El proyecto propuesto proporcionará viviendas seguras e higiénicas que se necesitan con urgencia a los residentes afectados por el huracán Florence, un desastre declarado presidencialmente. Por lo tanto, según lo dispuesto por las regulaciones federales en 24 CFR 58.33 (b), el SCDRO está publicando el Hallazgo de Impacto No Significativo combinado y el Aviso de Intención de Solicitar Liberación de Fondos simultáneamente con la presentación del RROF al HUD. HUD aceptará objeciones a su liberación de fondos y la certificación del SCDRO por un período de quince días después de la fecha de presentación anticipada o su recepción real de la solicitud (lo que sea posterior) solo si se basan en una de las siguientes bases: (a) la certificación no fue ejecutada por el Oficial Certificador del SCDRO; (b) el SCDRO ha omitido un paso o no ha tomado una decisión o hallazgo requerido por las regulaciones de HUD en 24 CFR parte 58; (c) el beneficiario de la subvención u otros participantes en el proceso de desarrollo han comprometido fondos, incurrido en costos o realizado actividades no autorizadas por 24 CFR Parte 58 antes de la aprobación de una liberación de fondos por parte de HUD; o (d) otra agencia federal que actúa en conformidad con el 40 CFR Parte 1504 ha presentado una conclusión por escrito de que el proyecto no es satisfactorio desde el punto de vista de la calidad ambiental. Las objeciones deben prepararse y presentarse de acuerdo con los procedimientos requeridos (24 CFR Parte 58, Sec. 58.76) y deben dirigirse a Aaron B. Gagné, División de Recuperación de Desastres y Asuntos Especiales, CPD, HUD; 1835 Assembly Street, 13th Floor, Columbia, SC 29201-2460 o por correo electrónico a Aaron.B.Gagne@hud.gov. Los posibles objetores deben comunicarse con HUD para verificar el último día real del período de objeción.

Oficial de certificación: Eric Fosmire, Director legal, Oficina de resiliencia de Carolina del Sur, Oficina de recuperación ante desastres Naturales.

Exhibit C-4. Letter to the FEMA Regional Environmental Officer



South Carolina Disaster Recovery Office Office of Resilience

Benjamin I. Duncan II, Program Director 632 Rosewood Drive Columbia, South Carolina 29201 803.896.4068 803.771.2887 Fax

Date: January 26, 2021

To: Ms. Stephanie Everfield, Regional Environmental Officer

Department of Homeland Security
FEMA Regional Environmental Office
3003 Chamblee Tucker Road – Hollins Building

Atlanta, GA 30341-4112

Re: South Carolina Office of Resilience, Disaster Recovery Office (SCDRO) Hurricane Florence

Single-Family Housing Program

Dear Ms. Everfield:

The State of South Carolina received a Community Development Block Grant Disaster Recovery (CDBG-DR) allocation from Housing and Urban Development (HUD), under the 2018 and 2019 Supplemental Appropriations for Disaster Relief Acts in response to Hurricane Florence. In September 2018, South Carolina was impacted by hurricane storm surge, high winds, tornados and flash flooding from Hurricane Florence as it made landfall near Wrightsville Beach, North Carolina Sept. 14, 2018 as a Category 1 hurricane. After landfall, Florence stalled briefly and then began a slow southwestward track over South Carolina as it weakened to a tropical storm, bringing tropical storm force wind gusts and heavy rains to eastern parts of the state. Nearly half of the state of South Carolina experienced prolonged power outages, flooding and other obstacles in the days and weeks that followed Hurricane Florence; however, the storm's impacts were most acutely felt east of Interstate 95 and north of Interstate 26, where significant flooding, hurricane force winds, tornadoes and coastal storm surges claimed four lives and caused extensive damage to infrastructure, homes, and businesses; resulting in eight (8) counties being eligible for Individual Assistance under the Presidential disaster declaration FEMA DR-4394 issued September 16, 2018. To assist the most vulnerable populations in their recovery efforts, the State has developed a housing program to meet the housing needs as identified through the unmet needs assessment and is proposing to use CDBG-DR funds to implement the Hurricane Florence Single-Family Housing Program.

The South Carolina Office of Resilience, Disaster Recovery Office (SCDRO) is the responsible entity for completing the federally required environmental review in accordance with 24 CFR Part 58. To that end, SCDRO is preparing a Tiered Environmental Review in accordance with the National Environmental Policy Act (NEPA) requirements, and as a means of establishing and documenting the process that will be utilized to conduct site-specific environmental reviews, as individual project locations are identified. Pursuant to this process, we are notifying your agency of the intended purpose and proposed activities to be undertaken by the Hurricane Florence Single-Family Housing Program, so that you may review and provide feedback on the process SCDRO is proposing to meet Floodplain Management and Flood Insurance standards/requirements.

The Housing Program's goal is to provide housing that is safe, sanitary and secure. SCDRO will accomplish this goal through the housing program, focusing on single family home repair / rehabilitation of stick-built and manufactured housing units, reconstruction of stick-built homes, replacement of manufactured homes, and strategic buyouts (further described below). SCDRO will prioritize assistance based on social vulnerability factors as outlined in the South Carolina Hurricane Florence Action Plan. The Program will assist owners of single-family properties in the eight (8) disaster declared counties: Chesterfield, Darlington, Dillon, Florence, Georgetown, Horry, Marlboro and Marion. While the program strives to fund as many eligible projects as funding will allow, current estimates indicate that the program will fund approximately 500 single-family repair / replacement / reconstruction projects, 15 rental repair projects and 50 homeowner buyouts across all eight (8) counties.

Housing Program Activities*

- 1. Repair/Rehabilitation of existing single-family housing (stick-built or manufactured)
- 2. Replacement of damaged Manufactured Housing Units (MHUs) deemed unrepairable
- 3. Reconstruction of stick-built single-family homes deemed unrepairable
- 4. Limited Relocation Assistance (to be considered on a case-by-case basis)
- 5. Repair of stick-built single-family (1-4 unit) rental properties
- Acquisition/Buyout and conversion to green space

*During the execution of these activities, as needed and appropriate, there will be the identification of opportunities for mitigation enhancement measures, improvement of resilience, ancillary improvements such as elevation and access ramps, and assistance to applicants in completing program applications.

For the purposes of performing the required CDBG-DR environmental review, each single-family project (program activity) will be categorized as one of the following Proposed Actions:

Proposed Action 1: 'Rehabilitation' - Repair / rehabilitation of an existing stick-built, single-family structure (rental or owner-occupied) on a previously disturbed parcel. All activities will be limited to the existing footprint of the extant structure and associated utilities.

Proposed Action 2: 'Rehabilitation and Elevation' – Repair / rehabilitation and elevation of an existing stick-built, single-family structure on a previously disturbed parcel, as required by NFIP and program guidelines.

Proposed Action 3: 'MHU Replacement' – Replacement of an existing manufactured home on a previously disturbed parcel. MHU will be demolished/removed and a new MHU installed in the same location, within the disturbed area associated with the damaged structure.

Proposed Action 4: 'MHU Replacement and Elevation' – Replacement and elevation/structural reinforcement of an existing manufactured home on a previously disturbed parcel. MHU will be demolished/removed and a new MHU installed in the same location, within the disturbed area associated with the damaged structure. The new MHU will be elevated and/or installed with appropriate structural reinforcement, as required by NFIP and program guidelines.

Proposed Action 5: 'Stick-Built Reconstruction' – Reconstruction of an existing stick-built, single-family structure on a previously disturbed parcel. The damaged structure will be demolished, and a new structure will be constructed in the same location, within the disturbed area of the parcel associated with the damaged structure.

Proposed Action 6: 'Stick-Built Reconstruction and Elevation' – Reconstruction and elevation of an existing stick-built, single-family structure on a previously disturbed parcel. As required by NFIP or program guidelines, the new structure may be elevated. The damaged structure will be demolished, and a new elevated structure will be constructed in the same location, within the disturbed area of the parcel associated with the damaged structure. The structure will be elevated in accordance with NFIP and program guidelines.

Proposed Action 7: 'Acquisition/Buyout' – Acquisition/Buyout of damaged single-family properties within the 100-year floodplain. Once acquired and once all utilities have been secured, damaged structure(s) will be demolished, and the site will be cleared of all debris. Properties will then be converted to green space in perpetuity. This activity will be limited to properties located in the most impacted and distressed counties: Dillon, Horry, and Marion.

Review Process

Compliance will be achieved during the site-specific review. Although specific project sites have not yet been identified in the eight (8) project counties, the Program will repair, reconstruct, or replace single-family housing (Proposed Actions I through 6), some of which, may be located in the 100-year floodplain. Additionally, under limited circumstances, the Program will acquire damaged single-family residential properties in the 100-year floodplain in accordance with program guidelines, which will then be demolished and converted to greenspace in perpetuity (Proposed Action 7). Each project site will be reviewed using the best available data to determine if the project is located within the 100-year floodplain (1-percent annual chance floodplain). For activities that occur

outside of the 100-year floodplain (i.e., in Zone X or Shaded X), no further compliance with this part is required. Additionally, acquisition / buyout activities (Proposed Action 7) are exempt under 24 CFR §55.12(c)(3) "financial assistance restoring and preserving the natural and beneficial functions and values of floodplains and wetlands, including through acquisition of such floodplain and wetland property, but only if: (i) The property is cleared of all existing structures and related improvements; (ii) The property is dedicated for permanent use for flood control, wetland protection, park land, or open space; and (iii) A permanent covenant or comparable restriction is placed on the property's continued use to preserve the floodplain or wetland from future development."

HUD financial assistance is prohibited in floodways unless an exception in section 55.12(c) applies or the project is a functionally dependent use (e.g. dams, marinas, and port facilities) or a floodplain function restoration activity. Therefore, proposed project sites located in Floodways are only eligible for acquisition / buyout assistance (Proposed Action 7), through which the property will be converted to greenspace in perpetuity. Additionally, if a property is located in the 100-year floodplain and in a community that is not participating in the National Flood Program or is not in good standing per the NFIP Community Status Book, federal assistance cannot be provided due to the lack of availability of flood insurance.

All projects located within Flood Zones A and V, will be required to comply with Federal, state, and local floodplain management regulations including elevation and mandatory flood insurance in these zones. Projects involving new construction (reconstruction or replacement), repair of substantial damage, or substantial improvement, as defined at 24 CFR 55.2(b)(10) (Proposed Actions 2, 4 and 6), must be elevated with the lowest floor, including the basement, at least two feet above the 1-percent annual floodplain elevation utilizing the advisory base flood elevation. All participants in the program whose property is in the 100-year floodplain shown on the effective Flood Insurance Rate Map (FIRM) or Preliminary FIRM as Best Available Data must carry flood insurance on the subject structure in perpetuity; and in the case of "Coastal High Hazard" areas ("V" zones on the latest (most recent) FEMA-issued maps), that the applicant adhered to construction standards, methods and techniques as required by HUD Regulation 24 CFR Part 55.1 (c)(3).

To expedite environmental review while complying with Part 58 and other applicable laws and regulations, we appreciate your feedback or concurrence with the proposed approach as outlined above. I am available at your convenience should you have any questions or require additional information at 803-822-9580 or eric.fosmire@admin.sc.gov.

Sincerely,

Eric Fosmire

Legal Director, South Carolina Disaster Recovery Office

The South Carolina Office of Resilience

632 Rosewood Drive, Columbia, SC 29201

CC: Benjamin I. Duncan II, SCDRO Karyn Desselle, HORNE LLP Lauren Poche, HORNE LLP Daniel Paul, HORNE LLP

Exhibit C-5. Letter to the South Carolina Department of Natural Resources State Floodplain Coordinator



South Carolina Disaster Recovery Office Office of Resilience

Benjamin I, Duncan II, Program Director 632 Rosewood Drive Columbia, South Carolina 29201 803.896.4068 803.771.2887 Fax

Date: January 26, 2021

To: Ms. Maria Cox, State Floodplain Coordinator SC Department of Natural Resources 1000 Assembly Street

Columbia, SC 29201

Re: South Carolina Office of Resilience, Disaster Recovery Office (SCDRO) Hurricane Florence

Single-Family Housing Program

Dear Ms. Cox:

The State of South Carolina received a Community Development Block Grant Disaster Recovery (CDBG-DR) allocation from Housing and Urban Development (HUD), under the 2018 and 2019 Supplemental Appropriations for Disaster Relief Acts in response to Hurricane Florence. In September 2018, South Carolina was impacted by hurricane storm surge, high winds, tornados and flash flooding from Hurricane Florence as it made landfall near Wrightsville Beach, North Carolina Sept. 14, 2018 as a Category 1 hurricane. After landfall, Florence stalled briefly and then began a slow southwestward track over South Carolina as it weakened to a tropical storm, bringing tropical storm force wind gusts and heavy rains to eastern parts of the state. Nearly half of the state of South Carolina experienced prolonged power outages, flooding and other obstacles in the days and weeks that followed Hurricane Florence; however, the storm's impacts were most acutely felt east of Interstate 95 and north of Interstate 26, where significant flooding, hurricane force winds, tornadoes and coastal storm surges claimed four lives and caused extensive damage to infrastructure, homes, and businesses; resulting in eight (8) counties being eligible for Individual Assistance under the Presidential disaster declaration FEMA DR-4394 issued September 16, 2018. To assist the most vulnerable populations in their recovery efforts, the State has developed a housing program to meet the housing needs as identified through the unmet needs assessment and is proposing to use CDBG-DR funds to implement the Hurricane Florence Single-Family Housing Program.

The South Carolina Office of Resilience, Disaster Recovery Office (SCDRO) is the responsible entity for completing the federally required environmental review in accordance with 24 CFR Part 58. To that end, SCDRO is preparing a Tiered Environmental Review in accordance with the National Environmental Policy Act (NEPA) requirements, and as a means of establishing and documenting the process that will be utilized to conduct site-specific environmental reviews, as individual project locations are identified. Pursuant to this process, we are notifying your agency of the intended purpose and proposed activities to be undertaken by the Hurricane Florence Single-Family Housing Program, so that you may review and provide feedback on the process SCDRO is proposing to meet Floodplain Management and Flood Insurance standards/requirements.

The Housing Program's goal is to provide housing that is safe, sanitary and secure. SCDRO will accomplish this goal through the housing program, focusing on single family home repair / rehabilitation of stick-built and manufactured housing units, reconstruction of stick-built homes, replacement of manufactured homes, and strategic buyouts (further described below). SCDRO will prioritize assistance based on social vulnerability factors as outlined in the South Carolina Hurricane Florence Action Plan. The Program will assist owners of single-family properties in the eight (8) disaster declared counties: Chesterfield, Darlington, Dillon, Florence, Georgetown, Horry, Marlboro and Marion. While the program strives to fund as many eligible projects as funding will allow, current estimates indicate that the program will fund approximately 500 single-family repair / replacement / reconstruction projects, 15 rental repair projects and 50 homeowner buyouts across all eight (8) counties.

Housing Program Activities*

- 1. Repair/Rehabilitation of existing single-family housing (stick-built or manufactured)
- 2. Replacement of damaged Manufactured Housing Units (MHUs) deemed unrepairable
- 3. Reconstruction of stick-built single-family homes deemed unrepairable
- 4. Limited Relocation Assistance (to be considered on a case-by-case basis)
- 5. Repair of stick-built single-family (1-4 unit) rental properties
- 6. Acquisition/Buyout and conversion to green space

*During the execution of these activities, as needed and appropriate, there will be the identification of opportunities for mitigation enhancement measures, improvement of resilience, ancillary improvements such as elevation and access ramps, and assistance to applicants in completing program applications.

For the purposes of performing the required CDBG-DR environmental review, each single-family project (program activity) will be categorized as one of the following Proposed Actions:

Proposed Action 1: 'Rehabilitation' - Repair / rehabilitation of an existing stick-built, single-family structure (rental or owner-occupied) on a previously disturbed parcel. All activities will be limited to the existing footprint of the extant structure and associated utilities.

Proposed Action 2: 'Rehabilitation and Elevation' – Repair / rehabilitation and elevation of an existing stick-built, single-family structure on a previously disturbed parcel, as required by NFIP and program guidelines.

Proposed Action 3: 'MHU Replacement' – Replacement of an existing manufactured home on a previously disturbed parcel. MHU will be demolished/removed and a new MHU installed in the same location, within the disturbed area associated with the damaged structure.

Proposed Action 4: 'MHU Replacement and Elevation' – Replacement and elevation/structural reinforcement of an existing manufactured home on a previously disturbed parcel. MHU will be demolished/removed and a new MHU installed in the same location, within the disturbed area associated with the damaged structure. The new MHU will be elevated and/or installed with appropriate structural reinforcement, as required by NFIP and program guidelines.

Proposed Action 5: 'Stick-Built Reconstruction' – Reconstruction of an existing stick-built, single-family structure on a previously disturbed parcel. The damaged structure will be demolished, and a new structure will be constructed in the same location, within the disturbed area of the parcel associated with the damaged structure.

Proposed Action 6: 'Stick-Built Reconstruction and Elevation' – Reconstruction and elevation of an existing stick-built, single-family structure on a previously disturbed parcel. As required by NFIP or program guidelines, the new structure may be elevated. The damaged structure will be demolished, and a new elevated structure will be constructed in the same location, within the disturbed area of the parcel associated with the damaged structure. The structure will be elevated in accordance with NFIP and program guidelines.

Proposed Action 7: 'Acquisition/Buyout' – Acquisition/Buyout of damaged single-family properties within the 100-year floodplain. Once acquired and once all utilities have been secured, damaged structure(s) will be demolished, and the site will be cleared of all debris. Properties will then be converted to green space in perpetuity. This activity will be limited to properties located in the most impacted and distressed counties: Dillon, Horry, and Marion.

Review Process

Compliance will be achieved during the site-specific review. Although specific project sites have not yet been identified in the eight (8) project counties, the Program will repair, reconstruct, or replace single-family housing (Proposed Actions 1 through 6), some of which, may be located in the 100-year floodplain. Additionally, under limited circumstances, the Program will acquire damaged single-family residential properties in the 100-year floodplain in accordance with program guidelines, which will then be demolished and converted to greenspace in perpetuity (Proposed Action 7). Each project site will be reviewed using the best available data to determine if the

project is located within the 100-year floodplain (1-percent annual chance floodplain). For activities that occur outside of the 100-year floodplain (i.e., in Zone X or Shaded X), no further compliance with this part is required. Additionally, acquisition / buyout activities (Proposed Action 7) are exempt under 24 CFR §55.12(c)(3) "financial assistance restoring and preserving the natural and beneficial functions and values of floodplains and wetlands, including through acquisition of such floodplain and wetland property, but only if: (i) The property is cleared of all existing structures and related improvements; (ii) The property is dedicated for permanent use for flood control, wetland protection, park land, or open space; and (iii) A permanent covenant or comparable restriction is placed on the property's continued use to preserve the floodplain or wetland from future development."

HUD financial assistance is prohibited in floodways unless an exception in section 55.12(c) applies or the project is a functionally dependent use (e.g. dams, marinas, and port facilities) or a floodplain function restoration activity. Therefore, proposed project sites located in Floodways are only eligible for acquisition / buyout assistance (Proposed Action 7), through which the property will be converted to greenspace in perpetuity. Additionally, if a property is located in the 100-year floodplain and in a community that is not participating in the National Flood Program or is not in good standing per the NFIP Community Status Book, federal assistance cannot be provided due to the lack of availability of flood insurance.

All projects located within Flood Zones A and V, will be required to comply with Federal, state, and local floodplain management regulations including elevation and mandatory flood insurance in these zones. Projects involving new construction (reconstruction or replacement), repair of substantial damage, or substantial improvement, as defined at 24 CFR 55.2(b)(10) (Proposed Actions 2, 4 and 6), must be elevated with the lowest floor, including the basement, at least two feet above the 1-percent annual floodplain elevation utilizing the advisory base flood elevation. All participants in the program whose property is in the 100-year floodplain shown on the effective Flood Insurance Rate Map (FIRM) or Preliminary FIRM as Best Available Data must carry flood insurance on the subject structure in perpetuity; and in the case of "Coastal High Hazard" areas ("V" zones on the latest (most recent) FEMA-issued maps), that the applicant adhered to construction standards, methods and techniques as required by HUD Regulation 24 CFR Part 55.1 (c)(3).

To expedite environmental review while complying with Part 58 and other applicable laws and regulations, we appreciate your feedback or concurrence with the proposed approach as outlined above. I am available at your convenience should you have any questions or require additional information at 803-822-9580 or eric.fosmire@admin.sc.gov.

Sincerely,

Eric Fosmire

Legal Director, South Carolina Disaster Recovery Office

The South Carolina Office of Resilience 632 Rosewood Drive, Columbia, SC 29201

CC: Benjamin I. Duncan II, SCDRO Karyn Desselle, HORNE LLP Lauren Poche, HORNE LLP Daniel Paul, HORNE LLP

Exhibit C-6. Letter to the Marlboro Floodplain Administrator



South Carolina Disaster Recovery Office Office of Resilience

Benjamin I. Duncan II, Program Director 632 Rosewood Drive Columbia, South Carolina 29201 803.896.4068 803.771.2887 Fax

Date: January 26, 2021

To: Mr. Donald Hamilton, Floodplain Administrator

Marlboro County Building Code/Permit Department

P.O. Box 419

Bennettsville, SC 29512

Re: South Carolina Office of Resilience, Disaster Recovery Office (SCDRO) Hurricane Florence

Single-Family Housing Program

Dear Mr. Hamilton:

The State of South Carolina received a Community Development Block Grant Disaster Recovery (CDBG-DR) allocation from Housing and Urban Development (HUD), under the 2018 and 2019 Supplemental Appropriations for Disaster Relief Acts in response to Hurricane Florence. In September 2018, South Carolina was impacted by hurricane storm surge, high winds, tornados and flash flooding from Hurricane Florence as it made landfall near Wrightsville Beach, North Carolina Sept. 14, 2018 as a Category 1 hurricane. After landfall, Florence stalled briefly and then began a slow southwestward track over South Carolina as it weakened to a tropical storm, bringing tropical storm force wind gusts and heavy rains to eastern parts of the state. Nearly half of the state of South Carolina experienced prolonged power outages, flooding and other obstacles in the days and weeks that followed Hurricane Florence; however, the storm's impacts were most acutely felt east of Interstate 95 and north of Interstate 26, where significant flooding, hurricane force winds, tornadoes and coastal storm surges claimed four lives and caused extensive damage to infrastructure, homes, and businesses; resulting in eight (8) counties being eligible for Individual Assistance under the Presidential disaster declaration FEMA DR-4394 issued September 16, 2018. To assist the most vulnerable populations in their recovery efforts, the State has developed a housing program to meet the housing needs as identified through the unmet needs assessment and is proposing to use CDBG-DR funds to implement the Hurricane Florence Single-Family Housing Program.

The South Carolina Office of Resilience, Disaster Recovery Office (SCDRO) is the responsible entity for completing the federally required environmental review in accordance with 24 CFR Part 58. To that end, SCDRO is preparing a Tiered Environmental Review in accordance with the National Environmental Policy Act (NEPA) requirements, and as a means of establishing and documenting the process that will be utilized to conduct site-specific environmental reviews, as individual project locations are identified. Pursuant to this process, we are notifying your agency of the intended purpose and proposed activities to be undertaken by the Hurricane Florence Single-Family Housing Program, so that you may review and provide feedback on the process SCDRO is proposing to meet Floodplain Management and Flood Insurance standards/requirements.

The Housing Program's goal is to provide housing that is safe, sanitary and secure. SCDRO will accomplish this goal through the housing program, focusing on single family home repair / rehabilitation of stick-built and manufactured housing units, reconstruction of stick-built homes, replacement of manufactured homes, and strategic buyouts (further described below). SCDRO will prioritize assistance based on social vulnerability factors as outlined in the South Carolina Hurricane Florence Action Plan. The Program will assist owners of single-family properties in the eight (8) disaster declared counties: Chesterfield, Darlington, Dillon, Florence, Georgetown, Horry, Marlboro and Marion. While the program strives to fund as many eligible projects as funding will allow, current estimates indicate that the program will fund approximately 500 single-family repair / replacement / reconstruction projects, 15 rental repair projects and 50 homeowner buyouts across all eight (8) counties.

Housing Program Activities*

- 1. Repair/Rehabilitation of existing single-family housing (stick-built or manufactured)
- 2. Replacement of damaged Manufactured Housing Units (MHUs) deemed unrepairable
- 3. Reconstruction of stick-built single-family homes deemed unrepairable
- 4. Limited Relocation Assistance (to be considered on a case-by-case basis)
- 5. Repair of stick-built single-family (1-4 unit) rental properties
- 6. Acquisition/Buyout and conversion to green space

*During the execution of these activities, as needed and appropriate, there will be the identification of opportunities for mitigation enhancement measures, improvement of resilience, ancillary improvements such as elevation and access ramps, and assistance to applicants in completing program applications.

For the purposes of performing the required CDBG-DR environmental review, each single-family project (program activity) will be categorized as one of the following Proposed Actions:

Proposed Action 1: 'Rehabilitation' - Repair / rehabilitation of an existing stick-built, single-family structure (rental or owner-occupied) on a previously disturbed parcel. All activities will be limited to the existing footprint of the extant structure and associated utilities.

Proposed Action 2: 'Rehabilitation and Elevation' – Repair / rehabilitation and elevation of an existing stick-built, single-family structure on a previously disturbed parcel, as required by NFIP and program guidelines.

Proposed Action 3: 'MHU Replacement' – Replacement of an existing manufactured home on a previously disturbed parcel. MHU will be demolished/removed and a new MHU installed in the same location, within the disturbed area associated with the damaged structure.

Proposed Action 4: 'MHU Replacement and Elevation' – Replacement and elevation/structural reinforcement of an existing manufactured home on a previously disturbed parcel. MHU will be demolished/removed and a new MHU installed in the same location, within the disturbed area associated with the damaged structure. The new MHU will be elevated and/or installed with appropriate structural reinforcement, as required by NFIP and program guidelines.

Proposed Action 5: 'Stick-Built Reconstruction' — Reconstruction of an existing stick-built, single-family structure on a previously disturbed parcel. The damaged structure will be demolished, and a new structure will be constructed in the same location, within the disturbed area of the parcel associated with the damaged structure.

Proposed Action 6: 'Stick-Built Reconstruction and Elevation' – Reconstruction and elevation of an existing stick-built, single-family structure on a previously disturbed parcel. As required by NFIP or program guidelines, the new structure may be elevated. The damaged structure will be demolished, and a new elevated structure will be constructed in the same location, within the disturbed area of the parcel associated with the damaged structure. The structure will be elevated in accordance with NFIP and program guidelines.

Proposed Action 7: 'Acquisition/Buyout' – Acquisition/Buyout of damaged single-family properties within the 100-year floodplain. Once acquired and once all utilities have been secured, damaged structure(s) will be demolished, and the site will be cleared of all debris. Properties will then be converted to green space in perpetuity. This activity will be limited to properties located in the most impacted and distressed counties: Dillon, Horry, and Marion.

Review Process

Compliance will be achieved during the site-specific review. Although specific project sites have not yet been identified in the eight (8) project counties, the Program will repair, reconstruct, or replace single-family housing (Proposed Actions I through 6), some of which, may be located in the 100-year floodplain. Additionally, under limited circumstances, the Program will acquire damaged single-family residential properties in the 100-year floodplain in accordance with program guidelines, which will then be demolished and converted to greenspace in perpetuity (Proposed Action 7). Each project site will be reviewed using the best available data to determine if the

project is located within the 100-year floodplain (1-percent annual chance floodplain). For activities that occur outside of the 100-year floodplain (i.e., in Zone X or Shaded X), no further compliance with this part is required. Additionally, acquisition / buyout activities (Proposed Action 7) are exempt under 24 CFR §55.12(c)(3) "financial assistance restoring and preserving the natural and beneficial functions and values of floodplains and wetlands, including through acquisition of such floodplain and wetland property, but only if: (i) The property is cleared of all existing structures and related improvements; (ii) The property is dedicated for permanent use for flood control, wetland protection, park land, or open space; and (iii) A permanent covenant or comparable restriction is placed on the property's continued use to preserve the floodplain or wetland from future development."

HUD financial assistance is prohibited in floodways unless an exception in section 55.12(c) applies or the project is a functionally dependent use (e.g. dams, marinas, and port facilities) or a floodplain function restoration activity. Therefore, proposed project sites located in Floodways are only eligible for acquisition / buyout assistance (Proposed Action 7), through which the property will be converted to greenspace in perpetuity. Additionally, if a property is located in the 100-year floodplain and in a community that is not participating in the National Flood Program or is not in good standing per the NFIP Community Status Book, federal assistance cannot be provided due to the lack of availability of flood insurance.

All projects located within Flood Zones A and V, will be required to comply with Federal, state, and local floodplain management regulations including elevation and mandatory flood insurance in these zones. Projects involving new construction (reconstruction or replacement), repair of substantial damage, or substantial improvement, as defined at 24 CFR 55.2(b)(10) (Proposed Actions 2, 4 and 6), must be elevated with the lowest floor, including the basement, at least two feet above the 1-percent annual floodplain elevation utilizing the advisory base flood elevation. All participants in the program whose property is in the 100-year floodplain shown on the effective Flood Insurance Rate Map (FIRM) or Preliminary FIRM as Best Available Data must carry flood insurance on the subject structure in perpetuity; and in the case of "Coastal High Hazard" areas ("V" zones on the latest (most recent) FEMA-issued maps), that the applicant adhered to construction standards, methods and techniques as required by HUD Regulation 24 CFR Part 55.1 (c)(3).

To expedite environmental review while complying with Part 58 and other applicable laws and regulations, we appreciate your feedback or concurrence with the proposed approach as outlined above. I am available at your convenience should you have any questions or require additional information at 803-822-9580 or eric.fosmire@admin.sc.gov.

Sincerely,

Eric Fosmire

Legal Director, South Carolina Disaster Recovery Office

The South Carolina Office of Resilience 632 Rosewood Drive, Columbia, SC 29201

CC: Benjamin I. Duncan II, SCDRO Karyn Desselle, HORNE LLP Lauren Poche, HORNE LLP Daniel Paul, HORNE LLP

D. Clean Air

Clean Air Act, as amended, particularly section 176(c) & (d); 40 CFR 6, 51, 93

Regulatory Agencies Consulted

SC DHEC Bureau of Air Quality, Air Initiatives and Mobile Sources Section SC DHEC Bureau of Air Quality, Division of Compliance Management

Regulatory Background and Broad Review Determination

South Carolina's SIP includes the initial SIP, which was submitted to the U.S. Environmental Protection Agency (EPA) in 1972, and the accumulated record of its amendments. These amendments, going back to 1973, along with the original SIP, constitute South Carolina's SIP. Several individual elements can make up the state's complete "SIP." There are many different components of the SIP, including: Infrastructure SIP elements, Nonattainment SIP elements, Attainment Demonstrations, Maintenance Plans, Section 111(d)/129 Plans.

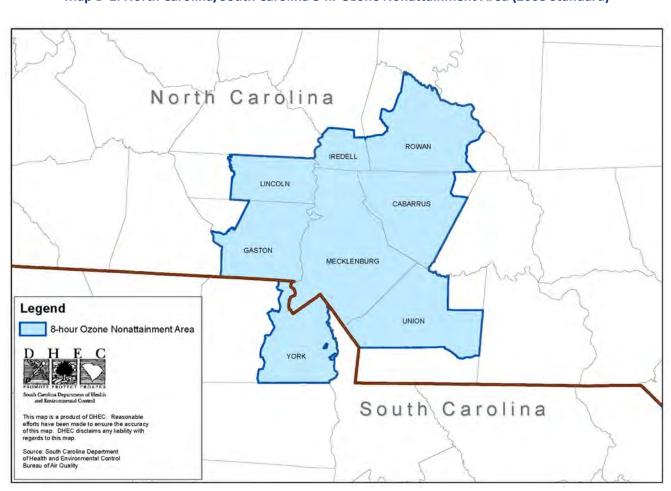
A nonattainment plan is the specific SIP plan element designed to address a particular area in the state that has been designated as nonattainment for a standard. Once nonattainment designations take effect, the state has three years to develop a nonattainment SIP revision outlining how a particular area will attain and maintain the standards by reducing air pollutant emissions in that area. The only nonattainment plans in South Carolina are for the York County part of the Charlotte-Gastonia-Rock Hill NC-SC nonattainment area for the 2008 Ozone NAAQS (see Map D-1).

On August 22, 2014, the Department submitted a Marginal Nonattainment Area SIP to meet the requirements for the York County portion of the Charlotte-Rock Hill NC-SC 8-hour Ozone Nonattainment Area, for the 2008 NAAQS ozone standards. This SIP certifies that each Clean Air Act 182(a) marginal area requirement has been met, to include an emissions inventory. On April 17, 2015, DHEC submitted a SIP Package request to redesignate the York nonattainment area to attainment. A Notice of Final Amendment to the Air Quality SIP was published in the State Register on April 24, 2015. This action is due to the latest ozone monitoring data that show all monitors in and near the nonattainment area to have 2014 design values lower than the 2008 NAAQS (0.075 ppm.) A public hearing was held March 30, 2015. No comments, written or oral, were received from the public. On December 11, 2015 the EPA approved DHEC's request (80 FR 76865) and the redesignation to attainment became effective on January 11, 2016.

An area that was once designated as nonattainment, but has been redesignated as attainment, must submit a maintenance plan, as required by section 175A of the Clean Air Act. South Carolina has submitted maintenance plans for two areas of the state, Cherokee County and the York County portion of the Charlotte-Gastonia-Rock Hill NC-SC nonattainment area.

Section 176(c) of the Clean Air Act (CAA) requires a federal agency that funds any activity in a nonattainment or maintenance area to conform to the State Implementation Plan (SIP). The proposed project area does not include Cherokee County or York County, the only two maintenance areas in South Carolina. Therefore, conformance with the SIP is not required.

The Bureau of Air Quality, Division of Air Assessment, Innovations and Regulation was contacted on May 8, 2018 regarding project compliance for activities related to Hurricane Matthew (see Exhibit D-1). In a response dated May 18, 2018, the Bureau indicated there were two criteria pollutants of concern in South Carolina (Ozone and Particulate Matter 2.5) and offered suggestions for reducing emissions from diesel equipment, as a way to help the state stay in compliance with NAAQS. (see Exhibit D-2). These suggestions were incorporated into the Mitigation Measures section to be applied to all project activities. On January 26, 2021 the Division of Compliance Management at the Department of Health and Environmental Control's Bureau of Air Quality was contacted for comment regarding project compliance for activities related to Hurricane Florence (see Exhibits D-3). No response was received.



Map D-1. North Carolina/South Carolina 8-hr Ozone Nonattainment Area (2008 Standard)

General Conformity Clean Air Act Requirements

EPA's federal General Conformity regulation (40 CFR Part 90) implements the CAA. The General Conformity Rule requires that the direct and indirect air emissions from proposed actions in nonattainment areas, are identified and compared to the de minimis levels in the regulation to determine compliance. If the emissions from the action are below the de minimis levels, the action complies with the CAA. Federal projects must conform to Clean Air Act requirements if they may constitute a significant new source of air pollution. For

projects that do not involve new construction or conversion of land use facilitating the development of public, commercial, or industrial facilities OR five or more dwelling units, it can be assumed that emissions are below de minimis levels and the project is in compliance with the Act.

Proposed project activities include rehabilitation, reconstruction, and replacement of single family (1-4 unit) properties at scattered sites throughout the project area. Emissions associated with the proposed actions are limited to the use of residential and small construction equipment and are estimated to be well below the threshold when compared to the federal General Conformity Rule de minimis thresholds, and therefore, in compliance with the Clean Air Act.

Radon

Radon is a cancer causing, radioactive gas that you cannot see, smell, or taste. The U.S EPA states that radon is the second leading cause of lung cancer in the U.S. and the number one cause among non-smokers. Radon comes from the natural breakdown of uranium in soil, rock, and water and finds its way into homes through cracks and holes in the foundation, construction joints, and plumbing fixtures. As a result, radon gas has been identified by the EPA as an indoor and outdoor air quality issue.

The EPA developed a map of Radon Zones in 1993, using data on indoor radon measurements, geology, aerial radioactivity, soil parameters, and foundation types, in an effort to identify areas of the U.S. with the potential for elevated indoor radon levels. The Zones indicated on the map are not actual radon levels for an area, they are 'indicators' intended to help governments and other organizations target risk reduction activities and resources. The entire 8-county program area, including Marlboro County, is designated as a Zone 3, EPA's lowest potential rating, and is therefore not anticipated to pose an indoor air quality issue (see Maps D-2 and D-3).

The review for the Clean Air Act and Air Quality is concluded at the Tier I Broad Review level.

*Lead and asbestos removal are not covered under Section 176; see Contamination and Toxic Substances.

Site Specific Review Process

There are no Clean Air Act compliance requirements or Air Quality issues in Marlboro County which would require review at the site-specific level; therefore, the site-specific review checklist will document that the review was concluded at the Tier Llevel.

Map D-2. South Carolina EPA Radon Zones

SOUTH CAROLINA - EPA Map of Radon Zones http://www.epa.gov/radon/zonemap.html The purpose of this map is to assist National, State and local organizations to target their resources and to implement radon-resistant building codes. This map is not intended to determine if a home in a given zone should be tested for radon. Homes with elevated levels of radon have been found in all three zones. All homes should be tested, regardless of zone designation. LANCASTER CHESTERFIELD CHESTER UNION DILLON OCONEE DARLINGTON FAIRFIELD LEE HORRY MCCORMICK WILLIAMSBURG CALHOUN EDGEFIELD AIKEN IMPORTANT: Consult the publication entitled "Preliminary Geologic Radon Potential Assessment of South Carolina" (USGS Open-file Report 93-292-D) before using this map. http://energy.cr.usgs.gov/radon/grpinfo.html This document contains information on radon potential variations within counties. EPA also recommends that this map be supplemented with any available local data in order to further understand and predict the radon potential of a specific BERKELEY BARNWELL BAMBERG DORCHESTER ALLENDALE COLLETON CHARLESTON

Zone 1

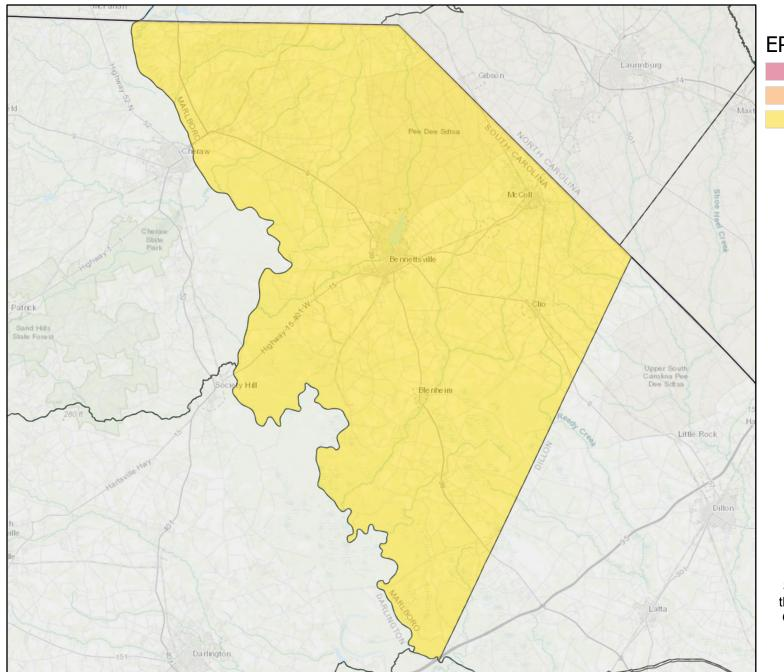
Zone 2

Zone 3

Map D-3. EPA Radon Zones - Marlboro County Hurricane Florence Single-Family Housing Program



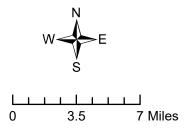






Zone 1 Zone 2

Zone 3



Sources: Radon data obtained from the Environmental Protection Agency GIS Portal; ESRI Imagery Basemap

service.

Exhibit D-1. Letter to SC DHEC Bureau of Air Quality, Air Initiatives and Mobile Sources Section



May 8, 2018

L. Nelson Roberts, Section Manager
Air Programs Implementation & Mobile Sources Section
Bureau of Air Quality, S©HEC 2600
Bull Street, Columbia, SC 29201
robertIn@dhec.sc.gov

RE: South Carolina Department of Commerce, Disaster Recovery Office (SCDRO) - Rehabilitation & Reconstruction of Single-Family Homes and Replacement of Manufactured Housing Units – **Hurricane Matthew** - **B-16-DL-45-0001. Clean Air Act Consultation.**

Dear Mr. Roberts:

Hurricane Matthew ravaged the coastal communities of the state of South Carolina. Hurricane Matthew made landfall near McClellanville, a small fishing community in Charleston County, as a category one hurricane on October 8, 2016. Neighborhoods were left in ruins as the storm cut a path of destruction through South Carolina. A large portion of South Carolina was under a State of Emergency for the second time in as many years. Wind damage from the storm demolished homes across the coastal counties of the state. Entire neighborhoods were underwater over forty miles inland. 833,000 homes were without electricity. 400,000 people evacuated from their homes in advance of the storm. Despite this, four South Carolina residents lost their lives. Hundreds more lost their homes.

South Carolina is proposing to use CDBG-DR funds to assist homeowners in the following disaster declared counties: Dillon, Marlboro, Chesterfield, Beaufort, Jasper, Barnwell, Allendale, and Hampton, in achieving safe and code compliant housing that meets minimum property standards through rehabilitation, reconstruction and replacement of manufactured homes. The remaining Hurricane Matthew disaster declared counties were covered in the Broad Reviews completed for the 2015 Flood Declaration.

The South Carolina Department of Commerce, Disaster Recovery Office (SCDRO) is the responsible entity for completing the federally required environmental review in accordance with 24 CFR Part 58. SCDRO has retained the Ardurra Group to assist with the environmental review. For the NEPA review of the rehabilitation, reconstruction, and replacement of manufactured homes, SCDRO intends to perform a tiered review to obtain programmatic clearances on those NEPA elements for which no impact is anticipated to occur and establish programmatic guidelines and standards for site specific reviews in areas of potential impact. To expedite environmental review while complying with Part 58 and other applicable laws and regulations, your determination of no affect or input on the need for individual consultation concerning compliance is sought for the following types of projects:

Anduma Group, LLC

632 Rosewood Drive Columbia, SC 29201



- Rehabilitation & Reconstruction of Single-Family Homes
 o The reconstruction work will not
 expand the original footprint of the structure if possible. If lot restrictions apply and the
 footprint must be expanded, the footprint will not be increased in a floodplain or a wetland.
- Replacement of Damaged Manufactured Housing Units (MHU) Deemed Unrepairable
 Through a Feasibility Review o The replacement of damaged MHUs will be replaced
 on the original site.

If you have any questions or need additional information please contact Kristine Sinkez, Program Manager, at 347-366-1397 or ksinkez@ardurragroup.com or Robert Krause, Historic Preservation Specialist at 347-352-7807 or <u>RKrause@ardurragroup.com</u>.

Sincerely,

Robert E. Krause

Robert Krause, PhD Historic Preservation Specialist

> Ardurra Group, LLC 632 Rosewood Drive

Exhibit D-2. Response from SC DHEC Bureau of Air Quality, Air Initiatives and Mobile Sources Section



May 18, 2018

Robert Krause, PhD Historic Preservation Specialist Ardurra Group, LLC 632 Rosewood Drive Columbia, SC 29201

Re: Allendale County and others, South Carolina Department of Commerce, Disaster Recovery Office (SCDRO)-Rehabilitation & Reconstruction of Single-Family Homes and Replacement of Manufactured Housing Units-Hurricane Matthee-B-16-DL-45-0001. Clean Air Act Consultation

Dear Mr. Krause:

On May 14, 2018, we received your letter dated May 8, 2018, about CDBG-DR funds being used to assist homeowners in the disaster declared counties of Dillon, Marlboro, Chesterfield, Beaufort, Jasper Barnwell, Allendale, and Hampton to rehabilitate & reconstruct Single-Family Homes and replacement of damaged Manufactured Housing Units. Based on the information provided, I am responding on behalf of the South Carolina Department of Health and Environmental Control, Bureau of Air Quality (Bureau). Please send all future inquiries to my attention.

The Bureau is tasked with implementing the Federal Clean Air Act (1990, as amended) in the State of South Carolina. The Bureau is required to ensure compliance with the National Ambient Air Quality Standards (NAAQS) for criteria pollutants. Currently two criteria pollutants are of particular concern in South Carolina:

- Ozone The 2015 8-hour primary and secondary standards of 70 parts per billion (ppb) were finalized on October 26, 2015. The area represented in this proposal is currently meeting the 2015 ozone standards.
- Particulate Matter 2.5 (Particulates 2.5 microns in size and smaller) The 2012 standard for maximum daily concentration is set at 35 micrograms per cubic meter. The 2012 standard for the maximum annual concentration is set at 12 micrograms per cubic meter. The area represented in this proposal is meeting the 2012 particulate matter 2.5 standards.

South Carolina is currently attaining all of the NAAQS. Maintaining favorable air quality by keeping emissions at a minimum will help prevent a nonattainment designation. If a project is located in a nonattainment area, it may be subject to prescriptive requirements such as Transportation Conformity or air quality modeling.

S.C. Department of Health and Environmence Control 2600 Bull Street, Columbia, SC 2920) (803) 898-3432 www.sconet.go.

An asbestos survey and project license may be required prior to any demolition activities such as deconstruction of a building or removal of structures in the right-of-way of a road project. If you have any questions regarding asbestos regulatory applicability you may contact Marc McKenna (with the Bureau's Asbestos Section) at (803) 898-4270 or mckennmt@dhec.sc.gov.

The Bureau encourages the use of energy-efficient doors, water heaters and HVAC units, as well as the incorporation of weatherization measures to the extent practicable. Energy efficient features in homes provide air quality benefits to the community as well as making homes more affordable to live in.

All necessary environmental permits for the subject project must be obtained in accordance with applicable state and federal regulations. If you have not already done so, please contact the Bureau of Water at (803) 898-4300 and the Bureau of Land and Waste Management at (803) 898-2000 for input regarding those program areas' assessments of this proposed project.

Emissions from diesel equipment are regulated by federal standards. The Bureau would like to offer the following suggestions on how this project can help us stay in compliance with the NAAQS. More importantly, these strategies are beneficial to the health of citizens of South Carolina.

- Utilize alternatively fueled equipment.
- Utilize emission controls applicable to your equipment.
- Reduce idling time on equipment.
- Fugitive dust emissions should be minimized through good operating practices.

The Bureau can provide model clean construction contract language. A vendor may need to retrofit, repower or replace older and more polluting diesel construction equipment in order to satisfy clean construction requirements. These types of projects can be financed with Congestion Mitigation and Air Quality (CMAQ) funds, and are in fact a high priority for CMAQ funding. Please contact our office if assistance is needed.

Thank you for the opportunity to comment on this project. Should you have any further questions or comments concerning this matter, please do not hesitate to contact me at (803) 898-4122 or at robertln@dhec.sc.gov.

Sincerely.

L. Nelson Roberts, Jr., Manager

Air initiatives and Mobile Sources Section

Bureau of Air Quality

cc: Brian Baxley, Pee Dee EQC Florence Office, baxleybc@dhec.sc.gov

cc: Kelsey Timmerman, BEHS Beaufort Office, timmerka@dhec.sc.gov

cc: Melinda Washington, BEHS Orangeburg Office, washinmk@dhec.sc.gov

Exhibit D-3. Letter to SC DHEC Bureau of Air Quality, Division of Compliance Management



South Carolina Disaster Recovery Office Office of Resillence Benjamin I. Duncan II, Program Director 632 Rosewood Drive Columbia, South Carolina 29201 803.896.4068

803.771.2887 Fax

Date: January 26, 2021

To: Mr. Michael Shroup, Director
Division of Compliance Management
Bureau of Air Quality, DHEC
2600 Bull Street
Columbia, SC 29201

Re: South Carolina Office of Resilience, Disaster Recovery Office (SCDRO) Hurricane Florence Single-Family Housing Program

Dear Mr. Shroup:

The State of South Carolina received a Community Development Block Grant Disaster Recovery (CDBG-DR) allocation from Housing and Urban Development (HUD), under the 2018 and 2019 Supplemental Appropriations for Disaster Relief Acts in response to Hurricane Florence. In September 2018, South Carolina was impacted by hurricane storm surge, high winds, tornados and flash flooding from Hurricane Florence as it made landfall near Wrightsville Beach, North Carolina Sept. 14, 2018 as a Category 1 hurricane. After landfall, Florence stalled briefly and then began a slow southwestward track over South Carolina as it weakened to a tropical storm, bringing tropical storm force wind gusts and heavy rains to eastern parts of the state. Nearly half of the state of South Carolina experienced prolonged power outages, flooding and other obstacles in the days and weeks that followed Hurricane Florence; however, the storm's impacts were most acutely felt east of Interstate 95 and north of Interstate 26, where significant flooding, hurricane force winds, tornadoes and coastal storm surges claimed four lives and caused extensive damage to infrastructure, homes, and businesses; resulting in eight (8) counties being eligible for Individual Assistance under the Presidential disaster declaration FEMA DR-4394 issued September 16, 2018. To assist the most vulnerable populations in their recovery efforts, the State has developed a housing program to meet the housing needs as identified through the unmet needs assessment and is proposing to use CDBG-DR funds to implement the Hurricane Florence Single-Family Housing Program.

The South Carolina Office of Resilience, Disaster Recovery Office (SCDRO) is the responsible entity for completing the federally required environmental review in accordance with 24 CFR Part 58. To that end, SCDRO is preparing a Tiered Environmental Review in accordance with the National Environmental Policy Act (NEPA) requirements, and as a means of establishing and documenting the process that will be utilized to conduct site-specific environmental reviews, as individual project locations are identified. Pursuant to this process, we are notifying your agency of the intended purpose and proposed activities to be undertaken by the Hurricane Florence Single-Family Housing Program, so that you may review and provide feedback on the process SCDRO is proposing to meet Clean Air Act (particularly 176(c) & (d)) and CFR Parts 6, 51, and 93 standards/requirements.

The Housing Program's goal is to provide housing that is safe, sanitary and secure. SCDRO will accomplish this goal through the housing program, focusing on single family home repair / rehabilitation of stick-built and manufactured housing units, reconstruction of stick-built homes, replacement of manufactured homes, and strategic buyouts (further described below). SCDRO will prioritize assistance based on social vulnerability factors as outlined in the South Carolina Hurricane Florence Action Plan. The Program will assist owners of single-family properties in the eight (8) disaster declared counties: Chesterfield, Darlington, Dillon, Florence, Georgetown, Horry, Marlboro and Marion. While the program strives to fund as many eligible projects as funding will allow, current estimates indicate that the program will fund approximately 500 single-family repair / replacement / reconstruction projects, 15 rental repair projects and 50 homeowner buyouts across all eight (8) counties.

Housing Program Activities*

- 1. Repair/Rehabilitation of existing single-family housing (stick-built or manufactured)
- 2. Replacement of damaged Manufactured Housing Units (MHUs) deemed unrepairable
- 3. Reconstruction of stick-built single-family homes deemed unrepairable
- 4. Limited Relocation Assistance (to be considered on a case-by-case basis)
- 5. Repair of stick-built single-family (1-4 unit) rental properties
- Acquisition/Buyout and conversion to green space

*During the execution of these activities, as needed and appropriate, there will be the identification of opportunities for mitigation enhancement measures, improvement of resilience, ancillary improvements such as elevation and access ramps, and assistance to applicants in completing program applications.

For the purposes of performing the required CDBG-DR environmental review, each single-family project (program activity) will be categorized as one of the following Proposed Actions:

Proposed Action 1: 'Rehabilitation' – Repair / rehabilitation of an existing stick-built, single-family structure (rental or owner-occupied) on a previously disturbed parcel. All activities will be limited to the existing footprint of the extant structure and associated utilities.

Proposed Action 2: 'Rehabilitation and Elevation' – Repair / rehabilitation and elevation of an existing stick-built, single-family structure on a previously disturbed parcel, as required by NFIP and program guidelines.

Proposed Action 3: 'MHU Replacement' – Replacement of an existing manufactured home on a previously disturbed parcel. MHU will be demolished/removed and a new MHU installed in the same location, within the disturbed area associated with the damaged structure.

Proposed Action 4: 'MHU Replacement and Elevation' – Replacement and elevation/structural reinforcement of an existing manufactured home on a previously disturbed parcel. MHU will be demolished/removed and a new MHU installed in the same location, within the disturbed area associated with the damaged structure. The new MHU will be elevated and/or installed with appropriate structural reinforcement, as required by NFIP and program guidelines.

Proposed Action 5: 'Stick-Built Reconstruction' — Reconstruction of an existing stick-built, single-family structure on a previously disturbed parcel. The damaged structure will be demolished, and a new structure will be constructed in the same location, within the disturbed area of the parcel associated with the damaged structure.

Proposed Action 6: 'Stick-Built Reconstruction and Elevation' – Reconstruction and elevation of an existing stick-built, single-family structure on a previously disturbed parcel. As required by NFIP or program guidelines, the new structure may be elevated. The damaged structure will be demolished, and a new elevated structure will be constructed in the same location, within the disturbed area of the parcel associated with the damaged structure. The structure will be elevated in accordance with NFIP and program guidelines.

Proposed Action 7: 'Acquisition/Buyout' = Acquisition/Buyout of damaged single-family properties within the 100-year floodplain. Once acquired and once all utilities have been secured, damaged structure(s) will be demolished, and the site will be cleared of all debris. Properties will then be converted to green space in perpetuity. This activity will be limited to properties located in the most impacted and distressed counties: Dillon, Horry, and Marion.

Review Process

The review for the Clean Air Act and Air Quality is concluded at the Tier I Broad Review level. There are no Clean Air Act compliance requirements or Air Quality issues in any of the eight (8) program counties which would require review at the site-specific level; therefore, the site-specific review checklist will document that the review was concluded at the Tier I level. There are no nonattainment or 'maintenance 'areas in the eight (8) county program area; therefore, conformance to the State Implementation Plan (SIP) is not required. The Bureau of Air Quality, Division of Air Assessment, Innovations, & Regulation was contacted on May 8, 2018 regarding project

compliance. In a response dated May 18, 2018, the Bureau indicated there were two criteria pollutants of concern in South Carolina (Ozone and Particulate Matter 2.5) and offered suggestions for reducing emissions from diesel equipment, as a way to help the state stay in compliance with NAAQS. These suggestions were incorporated into the Mitigation Measures section to be applied to all project activities. The General Conformity Rule requires that the direct and indirect air emissions from an action be below the de minimis levels. Proposed project activities include rehabilitation, reconstruction, and replacement of single family (1-4 unit) properties at scattered sites throughout the project area (Proposed Actions I through 6) and Acquisition / Buyout (Proposed Action 7). Emissions associated with the proposed actions are limited to the use of residential and small construction equipment and are estimated to be well below the threshold when compared to the federal General Conformity Rule de minimis thresholds, and therefore, in compliance with the Clean Air Act.

To expedite environmental review while complying with Part 58 and other applicable laws and regulations, we appreciate your feedback or concurrence with the proposed approach as outlined above. I am available at your convenience should you have any questions or require additional information at 803-822-9580 or eric.fosmire@admin.sc.gov.

Sincerely,

Eric Fosmire

Legal Director, South Carolina Disaster Recovery Office

The South Carolina Office of Resilience

632 Rosewood Drive, Columbia, SC 29201

CC: Benjamin İ. Duncan II, SCDRO Karyn Desselle, HORNE LLP Lauren Poche, HORNE LLP Daniel Paul, HORNE LLP

E. Coastal Zone Management

Coastal Zone Management Act, Sections 307(c) &(d)

Regulatory Agencies Consulted

SC DHEC Office of Ocean and Coastal Resource Management, Coastal Zone Consistency Section

Regulatory Background and Broad Review Determination

The South Carolina Coastal Management Program was established under the guidelines of the national Coastal Zone Management Act (1972) as a state-federal partnership to comprehensively manage coastal resources. The South Carolina Coastal Zone Management Act was authorized in 1977 under SC's Coastal Tidelands and Wetlands Act (CTWA) with the goal of achieving a balance between the appropriate use, development, and conservation of coastal resources in the best interest of all citizens of the state. DHEC's Office of Ocean and Coastal Resource Management is the designated state coastal management agency and is responsible for the implementation of the state's Coastal Management Program. Implementation includes the direct regulation of impacts to coastal resources within the critical areas of the state including coastal waters, tidelands, beaches, and beach dune systems; and indirect certification authority over federal actions and state permit decisions within the eight coastal counties.

The South Carolina Coastal Zone is defined in Section 3(B) of the South Carolina Coastal Management Act of 1977 as: All coastal waters and submerged lands seaward to the State's jurisdictional limits and all lands and waters in the counties of the State which contain any one or more of the critical areas. These counties are Beaufort, Berkley, Charleston, Colleton, Dorchester, Horry, Jasper, and Georgetown. The critical areas are defined in Section 3(J) as: coastal waters, tide-lands, beaches and primary ocean-front sand dunes.

A letter was sent to the SC Department of Health and Environmental Control, Coastal Zone Consistency Section of Ocean & Coastal Resource Management on May 8, 2018 regarding housing program activities related to Hurricane Matthew (see Exhibit E-1). On June 26, 2018, the Department responded indicating that while the project activities described were not likely to affect coastal resources, a Coastal Zone Consistency Determination pursuant to 15 CFR 930, Subpart F — Consistency for Federal Assistance to State and Local Governments, would be needed for projects subject to regulation under the SC Coastal Zone Management Program (see Exhibit E-2). On January 26, 2021, the Coastal Zone Consistency Section was contacted regarding project compliance for activities related to Hurricane Florence (see Exhibit E-3) and provided a copy of the Early Floodplain Notice (see Exhibit C-2). On March 2, 2021, the resource agency was provided with the combined Final Floodplain Notice, and Finding of No Significant Impact and Intent to Request Release of Funds (Exhibit C-3). In a response received March 3, 2021, the Section Manager stated that no review by their program would be required because project activities are located outside of the coastal zone for South Carolina (see Exhibit E-4).

The project area is not within the South Carolina Coastal Zone and is therefore, not subject to the Coastal Zone Plan (see Map E-1). The review of Coastal Zone Management is concluded.

Site Specific Review Process

Marlboro County is not within the South Carolina Coastal Zone; therefore, review at the site-specific level is not required. The site-specific review checklist will document that the review was concluded at the Tier I level.

Exhibit E-1. Letter to SC DHEC, Office of Ocean and Coastal Resource Management, Coastal Zone Consistency Section for Hurricane Matthew

ARDURBA

May 8, 2018

Curtis M. Joyner Manager, Coastal Zone Consistency Section, SCDHEC OCRM 1362 McMillan Avenue, Suite 400 Charleston, SC 29405 843-953-0205 Joynercm@dhec.sc.gov

RE: South Carolina Department of Commerce, Disaster Recovery Office (SCDRO) - Rehabilitation & Reconstruction of Single-Family Homes and Replacement of Manufactured Housing Units – **Hurricane Matthew** - **B-16-DL-45-0001. Coastal Zone Management Act Consultation**.

Dear Mr. Joyner:

Hurricane Matthew ravaged the coastal communities of South Carolina. Hurricane Matthew made landfall near McClellanville, a small fishing community in Charleston County, as a category one hurricane on October 8, 2016. Neighborhoods were left in ruins as the storm cut a path of destruction through South Carolina. A large portion of South Carolina was under a State of Emergency for the second time in as many years. Wind damage from the storm demolished homes across the coastal counties of the state. Entire neighborhoods were underwater over forty miles inland. 833,000 homes were without electricity, 400,000 people evacuated from their homes in advance of the storm. Despite this, four South Carolina residents lost their lives. Hundreds more lost their homes.

South Carolina is proposing to use CDBG-DR funds to assist homeowners in the following disaster declared counties: Dillon, Marlboro, Chesterfield, Beaufort, Jasper, Barnwell, Allendale, and Hampton, in achieving safe and code compliant housing that meets minimum property standards through rehabilitation, reconstruction and replacement of manufactured homes. The remaining Hurricane Matthew disaster declared counties were covered in the Broad Reviews completed for the 2015 Flood Declaration.

The South Carolina Department of Commerce, Disaster Recovery Office (SCDRO) is the responsible entity for completing the federally required environmental review in accordance with 24 CFR Part 58. SCDRO has retained the Ardurra Group to assist with the environmental review. For the NEPA review of the rehabilitation, reconstruction, and replacement of manufactured homes, SCDRO intends to perform a tiered review to obtain programmatic clearances on those NEPA elements for which no impact is anticipated to occur and establish programmatic guidelines and standards for site specific reviews in areas of potential impact. To expedite environmental review while complying with Part 58 and other applicable laws and regulations, your determination of no affect or input on the need for individual consultation concerning compliance is sought for the following types of projects:

Ardurra Group, LLC 632 Rosewood Drive

Columbia, SC 29201



- Rehabilitation & Reconstruction of Single-Family Homes o The reconstruction work will not
 expand the original footprint of the structure if possible. If lot restrictions apply and the
 footprint must be expanded, the footprint will not be increased in a floodplain or a wetland.
- Replacement of Damaged Manufactured Housing Units (MHU) Deemed Unrepairable
 Through a Feasibility Review o The replacement of damaged MHUs will be replaced
 on the original site.

If you have any questions or need additional information please contact Kristine Sinkez, Program Manager, at 347-366-1397 or ksinkez@ardurragroup.com or Robert Krause, Historic Preservation Specialist at 347-352-7807 or KKrause@ardurragroup.com.

Sincerely,

Robert E. Krause

Robert Krause, PhD Historic Preservation Specialist

> Ardurra Group, LLC 632 Rosewood Drive Columbia, SC 29201

Exhibit E-2. Response from SC DHEC, Office of Ocean and Coastal Resource Management, Coastal Zone Consistency Section for Hurricane Matthew

Angela Dahlgren

To: Robert Krause

Subject: RE: SCDRO CDBG request Hurricane Matthew CZC consultation

From: Joyner, Curtis [mailto:JOYNERCM@dhec.sc.gov]

Sent: Tuesday, June 26, 2018 9:16 AM

To: Kristine Sinkez <ksinkez@ardurragroup.com>; Robert Krause <RKrause@ardurragroup.com>

Cc: Stout, Christopher <stoutcm@dhec.sc.gov>; Martin, Holli <martinhd@dhec.sc.gov>

Subject: SCDRO CDBG request Hurricane Matthew CZC consultation

Robert and Kristine:

I have reviewed your consulation letter for the above referenced forthcoming CDBG funding request from the SC Department of Commerce, Disaster Recovery Office (SCDRO) and have determined the use of the funding will likely not affect coastal resources based upon minimal impact ranging from renovation or replacement of individual housing affected by Hurricane Matthew. More specifically, funding will be used for: "rehabilition & reconstruction of single family homes of which the reconstruction work will not expand the original footprint if possible. If lot restrictions and the footprint must be expanded, the footprint will not be increased ina floodplain or wetland. Additionally, replacement of damaged manufacturing housing units will be replaced on the original site."

To ensure full consistency with the SC Coastal Zone Management Program (SCCZMP), this consulation is meant to provide comments respective of a required Coastal Zone Consistency Determination pursuant to 15 CFR 930, Subpart F - Consistency for Federal Assistance to State and Local Governments. Please use this link for NOAA's Federal Consistency regulations:

https://www.law.cornell.edu/cfr/text/15/part-930/subpart-F#

When submitting the request, please ensure SCDRO is the actual requestor. The Ardurra Group must submit the request on the behalf of SCDRO and not serve as the applicant. Please submit the request to Holli Martin, CZC Section Program Coordinator who is copied on this email.

T	hanks and	pl	ease	let	Chri	s Stout	my	y replacement,	or	Holli	Martin	know	of	any	questio	ns.
---	-----------	----	------	-----	------	---------	----	----------------	----	-------	--------	------	----	-----	---------	-----

Curtis

Curtis M. Joyner

Manager, Coastal Zone Consistency Section, OCRM SC Department of Environmental Control 1362 McMillan Avenue, Suite 400 Charleston, S. C. 29405

p: 843-953-0205 e: joynercm@dhec.sc.gov Connect: www.scdhec.gov Facebook Twitter

Note: I will be retiring from SCDHEC June 29, 2018. Chris Stout will succeed me as Manager of the Coastal Zone Consistency Section with overlap starting June 1. Please bear with us during this transitional time.



Exhibit E-3. Letter to DHEC Office of Ocean and Coastal Resource Management, Coastal Zone Consistency Section for Hurricane Florence



South Carolina Disaster Recovery Office Office of Resilience

Benjamin I. Duncan II, Program Director 632 Rosewood Drive Columbia, South Carolina 29201 803.896.4068 803.771.2887 Fax

Date: January 26, 2021

To: Mr. Chris Stout, Manager

Coastal Zone Consistency Section

Ocean & Coastal Resource Management, DHEC

1362 McMillan Avenue, Suite 400

Charleston, SC 29405

Re: South Carolina Office of Resilience, Disaster Recovery Office (SCDRO) Hurricane Florence

Single-Family Housing Program

Dear Mr. Stout:

The State of South Carolina received a Community Development Block Grant Disaster Recovery (CDBG-DR) allocation from Housing and Urban Development (HUD), under the 2018 and 2019 Supplemental Appropriations for Disaster Relief Acts in response to Hurricane Florence. In September 2018, South Carolina was impacted by hurricane storm surge, high winds, tornados and flash flooding from Hurricane Florence as it made landfall near Wrightsville Beach, North Carolina Sept. 14, 2018 as a Category 1 hurricane. After landfall, Florence stalled briefly and then began a slow southwestward track over South Carolina as it weakened to a tropical storm, bringing tropical storm force wind gusts and heavy rains to eastern parts of the state. Nearly half of the state of South Carolina experienced prolonged power outages, flooding and other obstacles in the days and weeks that followed Hurricane Florence; however, the storm's impacts were most acutely felt east of Interstate 95 and north of Interstate 26, where significant flooding, hurricane force winds, tornadoes and coastal storm surges claimed four lives and caused extensive damage to infrastructure, homes, and businesses; resulting in eight (8) counties being eligible for Individual Assistance under the Presidential disaster declaration FEMA DR-4394 issued September 16, 2018. To assist the most vulnerable populations in their recovery efforts, the State has developed a housing program to meet the housing needs as identified through the unmet needs assessment and is proposing to use CDBG-DR funds to implement the Hurricane Florence Single-Family Housing Program.

The South Carolina Office of Resilience, Disaster Recovery Office (SCDRO) is the responsible entity for completing the federally required environmental review in accordance with 24 CFR Part 58. To that end, SCDRO is preparing a Tiered Environmental Review in accordance with the National Environmental Policy Act (NEPA) requirements, and as a means of establishing and documenting the process that will be utilized to conduct site-specific environmental reviews, as individual project locations are identified. Pursuant to this process, we are notifying your agency of the intended purpose and proposed activities to be undertaken by the Hurricane Florence Single-Family Housing Program, so that you may review and provide feedback on the process SCDRO is proposing to meet Coastal Zone Management Act sections 307(c) & (d) standards/requirements.

The Housing Program's goal is to provide housing that is safe, sanitary and secure. SCDRO will accomplish this goal through the housing program, focusing on single family home repair / rehabilitation of stick-built and manufactured housing units, reconstruction of stick-built homes, replacement of manufactured homes, and strategic buyouts (further described below). SCDRO will prioritize assistance based on social vulnerability factors as outlined in the South Carolina Hurricane Florence Action Plan. The Program will assist owners of single-family properties in the eight (8) disaster declared counties: Chesterfield, Darlington, Dillon, Florence, Georgetown, Horry, Marlboro and Marion. While the program strives to fund as many eligible projects as funding will allow, current estimates indicate that the program will fund approximately 500 single-family repair / replacement / reconstruction projects, 15 rental repair projects and 50 homeowner buyouts across all eight (8) counties.

Housing Program Activities*

- 1. Repair/Rehabilitation of existing single-family housing (stick-built or manufactured)
- 2. Replacement of damaged Manufactured Housing Units (MHUs) deemed unrepairable
- 3. Reconstruction of stick-built single-family homes deemed unrepairable
- 4. Limited Relocation Assistance (to be considered on a case-by-case basis)
- 5. Repair of stick-built single-family (1-4 unit) rental properties
- 6. Acquisition/Buyout and conversion to green space

*During the execution of these activities, as needed and appropriate, there will be the identification of opportunities for mitigation enhancement measures, improvement of resilience, ancillary improvements such as elevation and access ramps, and assistance to applicants in completing program applications.

For the purposes of performing the required CDBG-DR environmental review, each single-family project (program activity) will be categorized as one of the following Proposed Actions:

Proposed Action 1: 'Rehabilitation' - Repair / rehabilitation of an existing stick-built, single-family structure (rental or owner-occupied) on a previously disturbed parcel. All activities will be limited to the existing footprint of the extant structure and associated utilities.

Proposed Action 2: 'Rehabilitation and Elevation' – Repair / rehabilitation and elevation of an existing stick-built, single-family structure on a previously disturbed parcel, as required by NFIP and program guidelines.

Proposed Action 3: 'MHU Replacement' – Replacement of an existing manufactured home on a previously disturbed parcel. MHU will be demolished/removed and a new MHU installed in the same location, within the disturbed area associated with the damaged structure.

Proposed Action 4: 'MHU Replacement and Elevation' – Replacement and elevation/structural reinforcement of an existing manufactured home on a previously disturbed parcel. MHU will be demolished/removed and a new MHU installed in the same location, within the disturbed area associated with the damaged structure. The new MHU will be elevated and/or installed with appropriate structural reinforcement, as required by NFIP and program guidelines.

Proposed Action 5: 'Stick-Built Reconstruction' – Reconstruction of an existing stick-built, single-family structure on a previously disturbed parcel. The damaged structure will be demolished, and a new structure will be constructed in the same location, within the disturbed area of the parcel associated with the damaged structure.

Proposed Action 6: 'Stick-Built Reconstruction and Elevation' – Reconstruction and elevation of an existing stick-built, single-family structure on a previously disturbed parcel. As required by NFIP or program guidelines, the new structure may be elevated. The damaged structure will be demolished, and a new elevated structure will be constructed in the same location, within the disturbed area of the parcel associated with the damaged structure. The structure will be elevated in accordance with NFIP and program guidelines.

Proposed Action 7: 'Acquisition/Buyout' – Acquisition/Buyout of damaged single-family properties within the 100-year floodplain. Once acquired and once all utilities have been secured, damaged structure(s) will be demolished, and the site will be cleared of all debris. Properties will then be converted to green space in perpetuity. This activity will be limited to properties located in the most impacted and distressed counties: Dillon, Horry, and Marion.

Review Process

The South Carolina Coastal Zone is defined in Section 3(B) of the South Carolina Coastal Management Act of 1977 as: All coastal waters and submerged lands seaward to the State's jurisdictional limits and all lands and waters in the counties of the State which contain any one or more of the critical areas. The critical areas are defined in Section 3(J) as: coastal waters, tide-lands, beaches and primary ocean-front sand dunes. Two (2) program counties: Horry, and Georgetown are included on the county list. On June 26, 2018, your office responded to an email regarding housing program activities related to Hurricane Matthew. The response indicated that while the

project activities described were not likely to affect coastal resources, a Coastal Zone Consistency Determination pursuant to 15 CFR 930, Subpart F - Consistency for Federal Assistance to State and Local Governments, would be needed for projects subject to regulation under the SC Coastal Zone Management Program.

The remaining six (6) project counties are not within the South Carolina Coastal Zone and; therefore, are not subject to the Coastal Zone Plan.

To expedite environmental review while complying with Part 58 and other applicable laws and regulations, we appreciate your feedback or concurrence with the proposed approach as outlined above. I am available at your convenience should you have any questions or require additional information at 803-822-9580 or eric.fosmire@admin.sc.gov.

Sincerely,

Eric Fosmire

Legal Director, South Carolina Disaster Recovery Office

The South Carolina Office of Resilience 632 Rosewood Drive, Columbia, SC 29201

CC: Benjamin I. Duncan II, SCDRO Karyn Desselle, HORNE LLP Lauren Poche, HORNE LLP Daniel Paul, HORNE LLP

Exhibit E-4. Response from DHEC Office of Ocean and Coastal Resource Management, Coastal Zone Consistency Section for Hurricane Florence

Karyn Desselle

From: Stout, Christopher <stoutcm@dhec.sc.gov>
Sent: Wednesday, March 3, 2021 7:11 AM

To: Karyn Desselle

Cc Fosmire, Eric; Ben.Duncan@admin.sc.gov, Daniel Paul; Lauren Poche

Subject: RE: SCDRO - Notice of Final Floodplain, FONSI, NOI-RROF - Hurncane Florence Single-

Family Housing Program - Chesterfield and Marlboro Counties

Karyn

Thank you for providing the notice of the proposed activities associated with federal funding assistance as the result of impacts from Hurricane Florence. Because the activities are located outside of the coastal zone for South Carolina, a review by our program would not be required and we do not have any comments at this time.

If you have any questions, please feel free to contact me.

Regards

Chris

Christopher M. Stout

Manager, Coastal Zone Consistency Section S.C. Dept. of Health & Environmental Control

Office' (843) 953-0691 Midbile (843) 340-3112

connect, www.scohec.gov [scohec.gov] Facebook [facebook.com] [Twitter.twitter.com]



From: Karyn Desselle < Karyn. Desselle@hornellp.com>

Sent: Tuesday, March 2, 2021 6:34 PM

To: Stout, Christopher <stoutcm@dhec.sc.gov>

Cc: Fosmire, Eric <Eric.Fosmire@admin.sc.gov>; Ben.Duncan@admin.sc.gov; Daniel Paul <Daniel.Paul@hornellp.com>;: Lauren Poche <Lauren.Poche@hornellp.com>

Subject: SCDRO - Notice of Final Floodplain, FONSI, NOI-RROF - Hurricane Florence Single-Family Housing Program—Chesterfield and Marlboro Counties

*** Caution. This is an EXTERNAL email. DO NOT open attachments or click links from unknown senders or unexpected email.

Good afternoon,

Attached please find a letter summarizing the enclosed combined Final Floodplain, Finding of No Significant Impact and Notice of Intent to Request Release of Funds, which will publish on Wednesday, March 3, 2021 in the Morning News and The Link, for Marlboro and Chesterfield Counties, respectively. Please submit any responses or comments as per the process outlined within the notice.

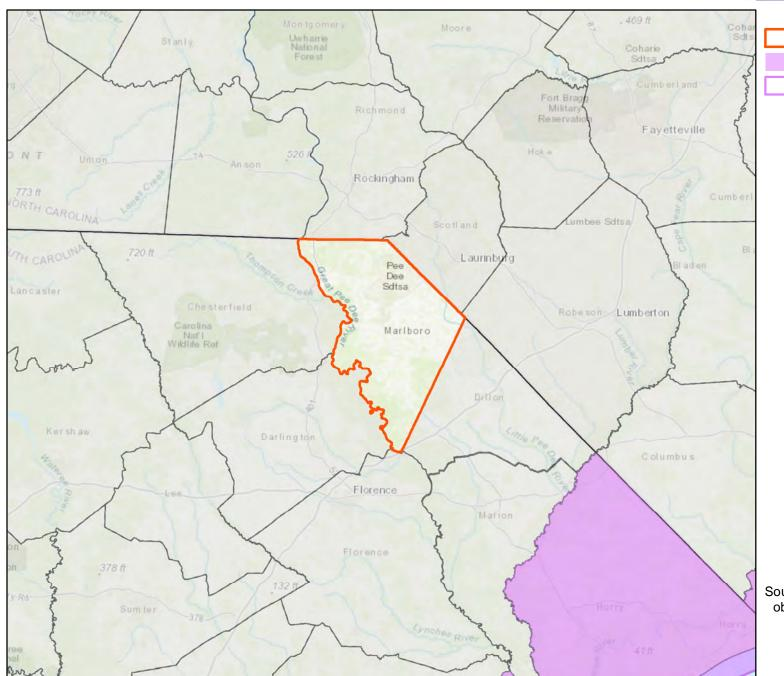
Karyn Desselle on behalf of,

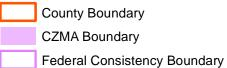
Eric G. Fosmire Legal Director | Disaster Recovery Office The South Carolina Office of Resilience

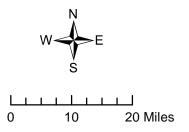
Map E-1. Coastal Zone Management - Marlboro County Hurricane Florence Single-Family Housing Program











Sources: Coastal Zone Management data obtained from the NOAA Data Catalog; ESRI Imagery Basemap service.

F. Contamination and Toxic Substances

Hazardous, Toxic or Radioactive Materials & Substances (24 CFR 58.5 (i)(2)(i))

Regulatory Agencies Consulted

DHEC Bureau of Land and Waste Management's Division of Compliance and Enforcement

Regulatory Background and Broad Review Determination

Pursuant to 24 CFR § 58.5(i)(2)(i) project sites must be free of hazardous materials that could affect occupant health and safety or restrict property usage. For projects involving single-family (housing with one to four units) documentation must be provided to show that the project site: is NOT listed on the Environmental Protection Agency Superfund National Priorities List, Comprehensive Environmental Response, Compensation, and Liability Act (CERCLA) List, or an equivalent state list; is NOT located within the recommended search radius of a toxic or solid waste landfill site or Superfund site or Brownfield; does NOT have a non-residential underground storage tank; and is NOT known or suspected to be contaminated by toxic chemicals or radioactive materials. Envirofacts, the EPA's environmental database, provides access to multiple environmental databases for facility information, including toxic chemical releases, water discharge permit compliance, hazardous waste handling processes, Superfund status, and air emission estimates. The EPA dataset* will be used to determine if there are any sites of concern with the potential to affect the future occupants of the property or restrict property usage.

Table F-1 EPA Source Databases

System	Retrieved	Posted	Update Frequency
Assessment, Cleanup and Redevelopment Exchange System (ACRES)	09/01/2020	09/10/2020	Updated Monthly
Biennial Reporting (BR)	10/05/2020	10/07/2020	Updated Monthly
Facility Registry System (FRS)	01/09/2021	01/09/2021	Updated Weekly
Greenhouse Gas Reporting Program (GHGRP)	11/09/2020	12/01/2020	2019 data is now available
Integrated Compliance Information System (ICIS)	08/30/2020	09/02/2020	Updated Monthly
Information Collection Rule (ICR)		05/17/2000	Final Data Update Complete.
Integrated Grants Management System (IGMS)	08/12/2020	08/12/2020	Updated Monthly
Locational Information	Weekly	Weekly	Updated Weekly
National Emissions Inventory (NEI)	05/14/2020	05/20/2020	N/A
Permit Compliance System (PCS)	11/11/2012	11/12/2012	Final Data Update Complete. *
Resource Conservation and Recovery Act Information (RCRAInfo)	10/05/2020	10/07/2020	Updated Monthly
RadNet, formerly Environmental Radiation Ambient Monitoring System	12/11/2020	12/15/2020	N/A

Safe Drinking Water Information System (SDWIS)	07/16/2020	07/29/2020	Updated Quarterly
Superfund Enterprise Management System (SEMS)	11/25/2019	12/04/2019	Updated Quarterly
TRI Explorer	10/14/2020	10/27/2020	2019 data is now available
Toxics Release Inventory (TRI)	10/14/2020	10/27/2020	TRI 2019 data is now available

^{*}SCDRO intends to utilize the most comprehensive and accurate data available. Therefore, in the event a Statewide dataset for any of the specified categories of hazardous sites, is identified in the future, that dataset will supersede the EPA data for the purposes of site-specific environmental review.

Table F-2 Standard Environmental Record Sources and Recommended Minimum Search Distance

Hazardous Site Category	Source			
3,000 feet				
☐ Municipal Solid Waste Landfills	EPA Envirofacts			
☐ Closed Municipal Landfills	EPA Envirofacts			
☐ Radioactive Site	EPA Envirofacts			
☐ Superfund Site (NPL, Delisted NPL, CERCLIS, CERCLIS NFRAP)	EPA Envirofacts			
2,640 feet (0.5 miles)	·			
☐ Industrial and Hazardous Waste Corrective Action (IHWCA)	EPA Envirofacts			
☐ Resource Conservation and Recovery Act CORRACTS	EPA Envirofacts			
500 feet				
☐ Brownfield sites	EPA Envirofacts			
☐ Resource Conservation and Recovery Act (RCRA) facilities (not generators)	EPA Envirofacts			
☐ Leaking Petroleum Storage Tanks (LPST)	EPA Envirofacts			
☐ Voluntary Cleanup Program (VCP)	EPA Envirofacts			
☐ Municipal Setting Designation (MSD)	EPA Envirofacts			
☐ Toxic Substances Control Act Site (TSCA)	EPA Envirofacts			
☐ Toxic Release Inventory (TRI)	EPA Envirofacts			
☐ Dry Cleaner Remediation Program (DCRP)	EPA Envirofacts			
☐ Innocent Owner/Operator Program (IOP)	EPA Envirofacts			
Property/Adjoining Properties				
☐ RCRA Generators (LQG, CELQG, SQG, CESQG)	EPA Envirofacts			
☐ Registered Petroleum Storage Tanks (PSTs)	EPA Envirofacts			

Pursuant to 24 CFR § 50.3(i)(4) or 58.5(i)(2)(iv) a site investigation will be conducted by a trained / qualified environmental professional (or professionals) using current techniques to assess for contamination.

Lead/Asbestos/Mold

In South Carolina, the USEPA administers the Renovation, Repair and Painting program, which establishes the requirements for projects involving residential buildings (owner-occupied and rental). All program activities must comply with applicable federal, state, and local laws and regulations regarding lead - based paint, including but not limited to: EPA's Repair, Renovation, and Painting (RRP) Rule (40 CFR 745.80(e)); HUD's lead-based paint regulations in 24 CFR 35(a)(b)(h)(j)(r); HUD's "Guidelines for the Evaluation and Control of Lead-Based Paint Hazards in Housing". Lead paint is a concern for all structures built prior to 1978.

South Carolina regulates the safe handling and treatment of asbestos containing building materials (ACBM) through compliance with Regulation 61-86.1, Standards of Performance for Asbestos Projects, Occupational Safety and Health Administration (OSHA) Asbestos Standard, 1926.1101 and National Emissions Standards for Hazardous Air Pollutants (NESHAPs) – Asbestos.

Contractors will provide notice to SC DHEC and secure proper permitting, if required to do so. Asbestos projects occurring at a private residential structure of four units or fewer may be exempt from the requirements of this regulation UNLESS the work is performed by a person or persons holding an asbestos abatement license. If the work is performed by an asbestos abatement licensed contractor/individual, all project activities are subject to the regulation. An owner/operator may contact the DHEC Asbestos Section to request that the Department determine whether a project is an asbestos project subject to the requirements of this regulation.

The EPA's National Emissions Standards for Hazardous Air Pollutants (including asbestos-containing materials) does not apply to residential buildings that have four or fewer dwelling units. However, program contractors will be required to meet all applicable OSHA guidelines when conducting CDBG-DR work, including the standard for demolition and renovation (40 CFR 61.145) and the standard for waste disposal for manufacturing, fabricating, demolition, renovation, and spraying operations (40 CFR 61.150).

Mold can also have an adverse effect on human health and is a problem commonly found in flooded houses, both visible on surface drywall and into the interior framework. Any storm-damaged structure that is rehabilitated can have mold present if steps are not taken to eliminate it during the repair.

The DHEC Bureau of Land and Waste Management's Division of Compliance and Enforcement was contacted for comment regarding project compliance for activities related to Hurricane Florence in a letter dated January 26, 2021 (see Exhibit F-1). No response was received.

Site Specific Review Process

A site investigation will be conducted by a qualified environmental professional (or professionals) using current techniques to assess for contamination and other potentially hazardous site conditions. See site-specific process for Lead-Based Paint, Asbestos, and Mold below.

A desktop review will be conducted to evaluate each site for the presence of environmental hazards on the subject property, or within the specified review distances as identified in a GIS query of Envirofacts or other pertinent dataset.

If potential toxics or hazards are identified, further assessment including completion of additional records reviews, contacting the regulatory agency for a letter of "No Further Action" (NFA) or other documentation of the status and extent of hazardous conditions. If toxics and hazards are not likely to be present at harmful levels, documentation demonstrating that the contaminants do not pose a threat to the health or safety of the site occupants or restrict property usage, will be added to the environmental review record.

If toxics and hazards are present (or likely present) at harmful levels, then the project may be rejected, the contaminants removed (remediated), or, institutional/engineering controls, when allowed by the program, implemented to prevent site users from coming into contact with the contaminants. Projects will only be allowed to proceed when adverse environmental impacts can be effectively mitigated to prevent the hazard from affecting the health and safety or project occupants. Appropriate documentation will be added to the environmental review record.

Lead-Based Paint

Reconstruction, replacement, and acquisition / buyout projects are exempt from lead-based paint testing or mitigation requirements. All rehabilitation projects involving houses built before 1978 will have a lead-based paint risk assessment performed by a certified risk assessor prior to any construction work commencing. The property owner will receive a Notice of Evaluation and Hazard Reduction Activities within 15 days of the issuance of the Risk Assessment Report in accordance with 24 CFR 35.125. If lead-based paint is identified, the safe work practice standards found at 24 CFR 35.1350; 40 CFR 745.85 will be incorporated into the builder's lead-hazard reduction, rehabilitation and renovation activity scope of work, which protects residents and the environment from exposure to, or contamination from lead-based paint, lead-based paint hazards and any waste generated from these activities (24 CFR 35.1345). A clearance testing report by a certified lead-based paint professional showing the hazard no longer exists must be provided upon completing the rehabilitation work. The contractor shall provide a Notice of Hazard Reduction Activity (Lead Based Paint Clearance Exam) not more than 15 calendar days after the hazard reduction activities (including paint stabilization) have been complete.

Asbestos

All renovation and reconstruction projects, with a structural date of construction prior to 1982, will be required to comply with applicable state and federal requirements. If asbestos containing materials are identified, all project activities must comply with OSHA's Asbestos Standard for Construction (29 CFR 1926.1101) and SC DHEC Regulation 61-86.1 (as applicable) for renovation and demolition/disposal involving such materials. All required permits will be obtained prior to the start of any construction activities. Following construction, all documentation pertaining to testing, abatement, removal, disposal and clearance must be provided to the program and added to the environmental compliance file.

Mold

Except for taking appropriate personal safety measures during hand-demolition, mold will not be a concern in houses that are demolished, reconstructed, or replaced. However, mold can present a significant health issue if steps are not taken to eliminate it during the repair. Mold will be assumed present in any rehabilitation project and identified in the site-specific checklist. Contractors must follow the EPA suggested guidelines

(https://www.epa.gov/indoor-air-quality-iaq/resources-flood-cleanup-and-indoor-air-quality), to ensure that upon completion of rehabilitation activities, residential structures are free of mold attributable to the disaster event.

The Tier II Site Specific Environmental Checklist will document the identification and assessment of: hazardous sites of concern within the specified recommended review distances; on-site environmental hazards; potential lead, asbestos and mold hazards. All pertinent project conditions, remediation/abatement requirements, mitigation measures and best management practices, necessary to protect the health and safety of the occupants, will be noted in the Tier II Site-Specific Environmental Review for each project.

Exhibit F-1. Letter to DHEC Bureau of Land and Waste Management Division of Compliance and Enforcement



South Carolina Disaster Recovery Office

Office of Resillence
Benjamin I. Duncan II, Program Director
632 Rosewood Drive
Columbia, South Carolina 29201
803.896.4068
803.771.2887 Fax

Date: January 26, 2021

To: Mr. Van Keisler, P.G., Director

Division of Compliance & Enforcement

Bureau of Land and Waste Management, DHEC

2600 Bull Street Columbia, SC 29201

Re: So

South Carolina Office of Resilience, Disaster Recovery Office (SCDRO) Hurricane Florence

Single-Family Housing Program

Dear Mr. Keisler:

The State of South Carolina received a Community Development Block Grant Disaster Recovery (CDBG-DR) allocation from Housing and Urban Development (HUD), under the 2018 and 2019 Supplemental Appropriations for Disaster Relief Acts in response to Hurricane Florence. In September 2018, South Carolina was impacted by hurricane storm surge, high winds, tornados and flash flooding from Hurricane Florence as it made landfall near Wrightsville Beach, North Carolina Sept. 14, 2018 as a Category 1 hurricane. After landfall, Florence stalled briefly and then began a slow southwestward track over South Carolina as it weakened to a tropical storm, bringing tropical storm force wind gusts and heavy rains to eastern parts of the state. Nearly half of the state of South Carolina experienced prolonged power outages, flooding and other obstacles in the days and weeks that followed Hurricane Florence; however, the storm's impacts were most acutely felt east of Interstate 95 and north of Interstate 26, where significant flooding, hurricane force winds, tornadoes and coastal storm surges claimed four lives and caused extensive damage to infrastructure, homes, and businesses; resulting in eight (8) counties being eligible for Individual Assistance under the Presidential disaster declaration FEMA DR-4394 issued September 16, 2018. To assist the most vulnerable populations in their recovery efforts, the State has developed a housing program to meet the housing needs as identified through the unmet needs assessment and is proposing to use CDBG-DR funds to implement the Hurricane Florence Single-Family Housing Program.

The South Carolina Office of Resilience, Disaster Recovery Office (SCDRO) is the responsible entity for completing the federally required environmental review in accordance with 24 CFR Part 58. To that end, SCDRO is preparing a Tiered Environmental Review in accordance with the National Environmental Policy Act (NEPA) requirements, and as a means of establishing and documenting the process that will be utilized to conduct site-specific environmental reviews, as individual project locations are identified. Pursuant to this process, we are notifying your agency of the intended purpose and proposed activities to be undertaken by the Hurricane Florence Single-Family Housing Program, so that you may review and provide feedback on the process SCDRO is proposing to meet 24 CFR Part 50.3(i) & 58.5(i)(2) standards/requirements.

The Housing Program's goal is to provide housing that is safe, sanitary and secure. SCDRO will accomplish this goal through the housing program, focusing on single family home repair / rehabilitation of stick-built and manufactured housing units, reconstruction of stick-built homes, replacement of manufactured homes, and strategic buyouts (further described below). SCDRO will prioritize assistance based on social vulnerability factors as outlined in the South Carolina Hurricane Florence Action Plan. The Program will assist owners of single-family properties in the eight (8) disaster declared counties: Chesterfield, Darlington, Dillon, Florence, Georgetown, Horry, Marlboro and Marion. While the program strives to fund as many eligible projects as funding will allow, current estimates indicate that the program will fund approximately 500 single-family repair / replacement / reconstruction projects, 15 rental repair projects and 50 homeowner buyouts across all eight (8) counties.

Housing Program Activities*

- 1. Repair/Rehabilitation of existing single-family housing (stick-built or manufactured)
- 2. Replacement of damaged Manufactured Housing Units (MHUs) deemed unrepairable
- 3. Reconstruction of stick-built single-family homes deemed unrepairable
- 4. Limited Relocation Assistance (to be considered on a case-by-case basis)
- 5. Repair of stick-built single-family (1-4 unit) rental properties
- 6. Acquisition/Buyout and conversion to green space

*During the execution of these activities, as needed and appropriate, there will be the identification of opportunities for mitigation enhancement measures, improvement of resilience, ancillary improvements such as elevation and access ramps, and assistance to applicants in completing program applications.

For the purposes of performing the required CDBG-DR environmental review, each single-family project (program activity) will be categorized as one of the following Proposed Actions:

Proposed Action 1: 'Rehabilitation' - Repair / rehabilitation of an existing stick-built, single-family structure (rental or owner-occupied) on a previously disturbed parcel. All activities will be limited to the existing footprint of the extant structure and associated utilities.

Proposed Action 2: 'Rehabilitation and Elevation' – Repair / rehabilitation and elevation of an existing stick-built, single-family structure on a previously disturbed parcel, as required by NFIP and program guidelines.

Proposed Action 3: 'MHU Replacement' - Replacement of an existing manufactured home on a previously disturbed parcel. MHU will be demolished/removed and a new MHU installed in the same location, within the disturbed area associated with the damaged structure.

Proposed Action 4: 'MHU Replacement and Elevation' – Replacement and elevation/structural reinforcement of an existing manufactured home on a previously disturbed parcel. MHU will be demolished/removed and a new MHU installed in the same location, within the disturbed area associated with the damaged structure. The new MHU will be elevated and/or installed with appropriate structural reinforcement, as required by NFIP and program guidelines.

Proposed Action 5: 'Stick-Built Reconstruction' — Reconstruction of an existing stick-built, single-family structure on a previously disturbed parcel. The damaged structure will be demolished, and a new structure will be constructed in the same location, within the disturbed area of the parcel associated with the damaged structure.

Proposed Action 6: 'Stick-Built Reconstruction and Elevation' – Reconstruction and elevation of an existing stick-built, single-family structure on a previously disturbed parcel. As required by NFIP or program guidelines, the new structure may be elevated. The damaged structure will be demolished, and a new elevated structure will be constructed in the same location, within the disturbed area of the parcel associated with the damaged structure. The structure will be elevated in accordance with NFIP and program guidelines.

Proposed Action 7: 'Acquisition/Buyout' – Acquisition/Buyout of damaged single-family properties within the 100-year floodplain. Once acquired and once all utilities have been secured, damaged structure(s) will be demolished, and the site will be cleared of all debris. Properties will then be converted to green space in perpetuity. This activity will be limited to properties located in the most impacted and distressed counties: Dillon, Horry, and Marion.

Review Process

HUD policy requires that the proposed site and adjacent areas be free of hazardous materials, contamination, toxic chemicals and gases, and radioactive substances, where a hazard could affect the health and safety of occupants of the property or conflict with the intended utilization of the property. Once individual project locations are identified, a desktop review will be conducted to evaluate each site for the presence of environmental hazards on the subject property, or within the specified review distances as identified in a GIS query of Envirofacts or other pertinent dataset. If potential toxics or hazards are identified, further assessment including completion of additional

records reviews, contacting the regulatory agency for a letter of "No Further Action" (NFA) or other documentation of the status and extent of hazardous conditions. If toxics and hazards are not likely to be present at harmful levels, documentation demonstrating that the contaminants do not pose a threat to the health or safety of the site occupants or restrict property usage, will be added to the environmental review record. If toxics and hazards are present (or likely present) at harmful levels, then the project may be rejected, the contaminants removed (remediated), or, institutional/engineering controls, when allowed by the program, implemented to prevent site users from coming into contact with the contaminants. Projects will only be allowed to proceed when adverse environmental impacts can be effectively mitigated to prevent the hazard from affecting the health and safety or project occupants. Appropriate documentation will be added to the environmental review record.

It is HUD policy that all occupied structures proposed for inclusion in HUD-funded programs be free of hazardous materials that could affect the health of the occupants. Structures to be reconstructed or rehabilitated (Proposed Actions 1, 2, 5, and 6) may include lead-based paint and materials containing asbestos. Reconstruction, replacement, and Acquisition / Buyout projects (Proposed Actions 3 through 7) are exempt from lead-based paint testing or mitigation requirements. All rehabilitation projects (Proposed Actions 1 and 2) involving houses built before 1978 will have a lead-based paint risk assessment performed by a certified risk assessor prior to any construction work commencing. The property owner will receive a Notice of Evaluation and Hazard Reduction Activities within 15 days of the issuance of the Risk Assessment Report in accordance with 24 CFR 35.125. If lead-based paint is identified, the safe work practice standards found at 24 CFR 35.1350, 40 CFR 745.85 will be incorporated into the builder's lead-hazard reduction, rehabilitation and renovation activity scope of work, which protects residents and the environment from exposure to, or contamination from lead-based paint, lead-based paint hazards and any waste generated from these activities (24 CFR 35.1345). A clearance testing report by a certified lead-based paint professional showing the hazard no longer exists must be provided upon completing the rehabilitation work. The contractor shall provide a Notice of Hazard Reduction Activity (Lead Based Paint Clearance Exam) not more than 15 calendar days after the hazard reduction activities (including paint stabilization) have been complete.

All renovation and reconstruction projects (Proposed Actions 1, 2, 5, and 6) will be required to comply with applicable state and federal asbestos requirements. If asbestos containing materials are identified, all project activities must comply with OSHA's Asbestos Standard for Construction (29 CFR 1926.1101) and SC DHEC Regulation 61-86.1 (as applicable) for renovation and demolition/disposal involving such materials. All required permits will be obtained prior to the start of any construction activities. Following construction, all documentation pertaining to testing, abatement, removal, disposal and clearance must be provided to the program and added to the environmental compliance file.

Except for taking appropriate personal safety measures during hand-demolition, mold will not be a concern in houses that are demolished, reconstructed, or replaced (Proposed Actions 3 through 7). However, mold can present a significant health issue if steps are not taken to eliminate it during the repair. Mold will be assumed present in any rehabilitation project (Proposed Actions 1 and 2) and identified in the site-specific checklist. Contractors should follow the EPA suggested guidelines (https://www.epa.gov/indoor-air-quality-iaq/resources-flood-cleanup-and-indoor-air-quality), to ensure that upon completion of rehabilitation activities, residential structures are free of mold attributable to the disaster event.

The Tier II Site Specific Environmental Checklist will document the identification and assessment of: hazardous sites of concern within the specified recommended review distances; on-site environmental hazards; potential lead, asbestos and mold hazards. All pertinent project conditions, remediation/abatement requirements, mitigation measures and best management practices, necessary to protect the health and safety of the occupants, will be noted in the Tier II Site-Specific Environmental Review for each project.

To expedite environmental review while complying with Part 58 and other applicable laws and regulations, we appreciate your feedback or concurrence with the proposed approach as outlined above. I am available at your convenience should you have any questions or require additional information at 803-822-9580 or eric.fosmire@admin.sc.gov.

Sincerely,

Eric Fosmire

Legal Director, South Carolina Disaster Recovery Office

The South Carolina Office of Resilience 632 Rosewood Drive, Columbia, SC 29201

CC: Benjamin I. Duncan II, SCDRO Karyn Desselle, HORNE LLP Lauren Poche, HORNE LLP Daniel Paul, HORNE LLP

G. Endangered Species

Endangered Species Act of 1973, 50 CFR 402; Migratory Bird Treaty Act of 1918 [16 USC 703-712];

Bald and Golden Eagle Act of 1940 [16 USC 668 - 668c]

Regulatory Agencies Consulted

U.S. Fish and Wildlife Service, South Carolina Ecological Services Field Office

Regulatory Background and Broad Review Determination

The Endangered Species Act (ESA) and its implementing regulations provide Federal agencies with a mandate to conserve State- and Federally listed, threatened and endangered (T&E) species and ensure that any action they authorize, fund, or carry out is not likely to jeopardize the continued existence of a listed species in the wild, or destroy or adversely modify its critical habitat. The U.S. Fish and Wildlife Service maintains the database of Federally listed species and critical habitat; and the South Carolina Natural Heritage Program, under the Department of Natural Resources, maintains the State's inventory of rare, threatened and endangered species. The Ecological Services Program of the U.S. Fish and Wildlife Service works collaboratively with other federal agencies, industries, and other stakeholders to achieve infrastructure development goals in ways that are sustainable and compatible with the conservation of fish, wildlife, and their habitats.

In response to receiving a significant volume of projects for review, that are considered routine and represent an insignificant impact to resources entrusted to the Service for conservation (minor construction, renovation or maintenance of property or equipment, change of use, funding or other activities that may have no discernable immediate or long-term effect upon protected species). The Service's South Carolina Ecological Services Field Office (SCESFO) developed blanket authorizations for activities that routinely have minimal or no effect upon trust resources, including certain projects undertaken by the Department of Housing and Urban Development (HUD). Under this guidance, if the proposed project meets the specifications or suggestions within the blanket authorization letter, the letter may be downloaded and used to satisfy appropriate requirements of the ESA. However, is it important to note that these letters do not represent formal biological opinions, and they do not provide incidental take authorization, nor do they allow for adverse modification of critical habitat.

The "<u>U.S. Fish and Wildlife Service Clearance to Proceed with U.S. Department of Commerce, U.S. Department of Housing and Urban Development, and U.S. Department of Agriculture Projects</u>" blanket authorization letter updated May 30, 2019 (see Exhibit G-1 and Map G-1), states "If the project description falls in one of the categories and the Federal agency, or their designee, determines there is <u>no effect or impact</u> to federally protected species or designated critical habitat, no further action is required under Section 7 of the ESA." The 'Description of DOC, HUD, and USDA Projects Covered' under the blanket authorization letter includes:

3. Construct, expand, maintain, remove, replace, or rehabilitate structures on developed or otherwise disturbed areas. Examples of developed or disturbed areas include paved, filled, graveled, routinely mowed vegetated grasses, agricultural fields, and pasturelands. Undeveloped areas are those sites where natural vegetation dominates.

The letter also provides guidance on the nationwide programmatic biological opinion (PBO) for the northern long-eared bat (Myotis septentrionalis, NLEB) issued January 5, 2016 and the final 4(d) rule published on January 14, 2016. Under the PBO and 4(d) rule, all incidental take of the NLEB is exempted from the ESA's take prohibitions under certain conditions. However, incidental take is prohibited within one quarter mile from known hibernacula and winter roost, or within 150 feet from a known maternity roost tree during the months of June and July.

Northern long-eared bats use their maternity roost trees and hibernacula repeatedly for many years. Unless a survey or other information indicates otherwise, if the habitat around a roost is intact and the tree is suitable, it would be reasonable to conclude that the tree is likely an occupied maternity roost during the pup season (June 1 - July 31). Similarly, it would be reasonable to assume that a hibernaculum remains occupied unless a survey or other information indicates otherwise. Therefore, if a northern long-eared bat roost tree or hibernacula is documented on or near the project area, any incidental take of bats will be exempted by the 4(d) rule by following these conservation measures:

- Do not conduct any activities within $\frac{1}{4}$ mile of known, occupied hibernacula;
- Do not cut or destroy a known, occupied roost tree from June 1 to July 31 (the pup season);
- Do not clear-cut (and similar harvest methods that cut most or essentially all trees from an area, e.g., seed tree, shelterwood, and coppice) within a ¼ mile of known, occupied roost trees from June 1 to July 31.

There are two (2) known hibernacula and one (1) known maternity roost in South Carolina, all of which are more than 0.25 miles outside of the project area (see Table G-1 and Map G-2).

Table G-1. Northern Long-Eared Bats – Known Locations

Hibernacula	Table Rock State Park	35.043748, -82.709153	Pickens County
Hibernacula	Stumphouse Tunnel	34.811032, -83.123822	Oconee County
Maternity Roost	Wooded Area	33.10744, -79.65790	Berkley County

To comply with section 7 of the ESA, the federal agency must analyze the proposed project for potential impacts to federally protected species and/or proposed or designated critical habitat. Using this analysis, the federal agency (or its designated non-federal representative), must make a determination of effect for federally protected species and/or proposed or designated critical habitat. For federally protected species, the federal agency must make one of the following determinations for the proposed project:

"No effect" is the appropriate conclusion if the proposed action will not affect listed species. With a "no effect" determination, the federal agency is not obligated to contact the Service for concurrence.

"May affect, not likely to adversely affect" is not likely to adversely affect is the appropriate conclusion when effects on listed species are expected to be discountable, insignificant, or completely beneficial. If a "may affect, not likely to adversely affect" determination is made, the federal agency must contact the Service for written concurrence.

"May affect, likely to adversely affect" is the appropriate conclusion if any adverse effect to listed species may occur as a direct or indirect result of the proposed action or its interrelated or interdependent actions. If a determination of "may affect, likely to adversely affect" is made, the federal agency must initiate formal consultation with the Service as outline in 50 CFR 402.

Projects that 'May affect' endangered or threatened species or critical habitats require consultation with the Service, in compliance with the procedure of Section 7 of the ESA.

The proposed project activities fall under category 3 of the blanket authorization letter. Additionally, regarding NLEB considerations, the three known hibernacula and maternity roost locations are more than 0.25 miles outside of the project area. Therefore, SCDRO has determined that the proposed project activities will have no effect or impact to federally protected species or designated critical habitat. As stated in the letter, these projects have been evaluated by the Service in accordance with ESA and NEPA, and no further action is required under section 7 of the ESA. In an e-mail correspondence dated January 25, 2021, SCESFO noted that the Service is not aware of any new NLEB hibernicula in South Carolina (see Exhibit G-2). The review for Endangered Species is concluded at the Tier I Broad Environmental Review level.

The SCESFO was sent a letter dated January 26, 2021 for comment regarding project compliance for activities related to Hurricane Florence (see Exhibit G-3). In a response dated January 28, 2021, the SCESFO concurred that the use of the blanket letter is appropriate for the intended program provided all requirements of the blanket letter are followed (see Exhibit G-4). Any deviation from the requirements may require additional consultation with their office.

Note: Obligations under the ESA must be reconsidered if: (1) new information reveals impacts of this identified action may affect any listed species or critical habitat in a manner not previously considered; (2) this action is subsequently modified in a manner which was not considered in this assessment; or (3) a new species is listed or critical habitat is designated that may be affected by the identified action.

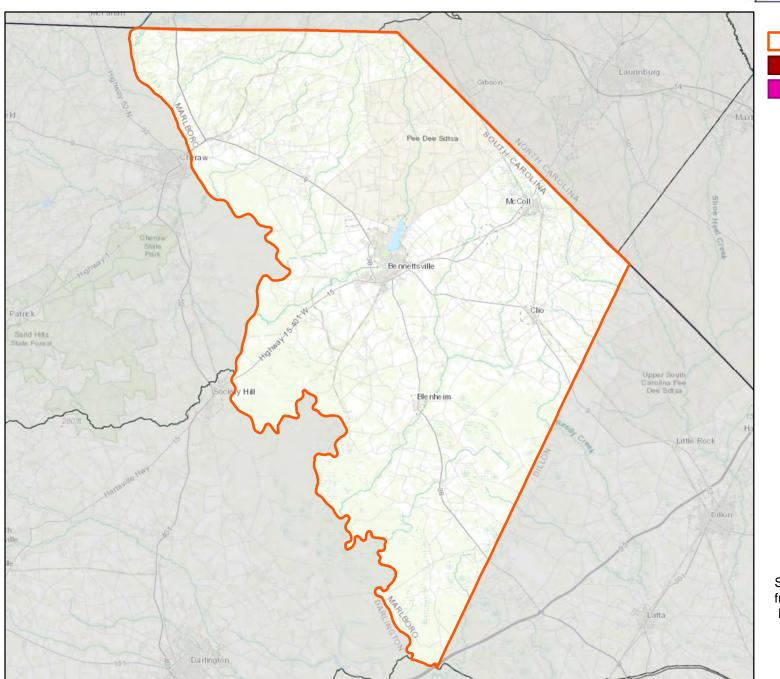
Site Specific Review Process

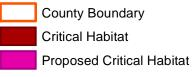
SCDRO has determined that the proposed project activities will have no effect or impact to federally protected species or designated critical habitat. No further action is required under section 7 of the ESA. The site-specific review checklist will document that the review was concluded at the Tier I level.

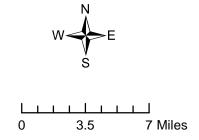
Map G-1. Critical Habitat - Marlboro County Hurricane Florence Single-Family Housing Program









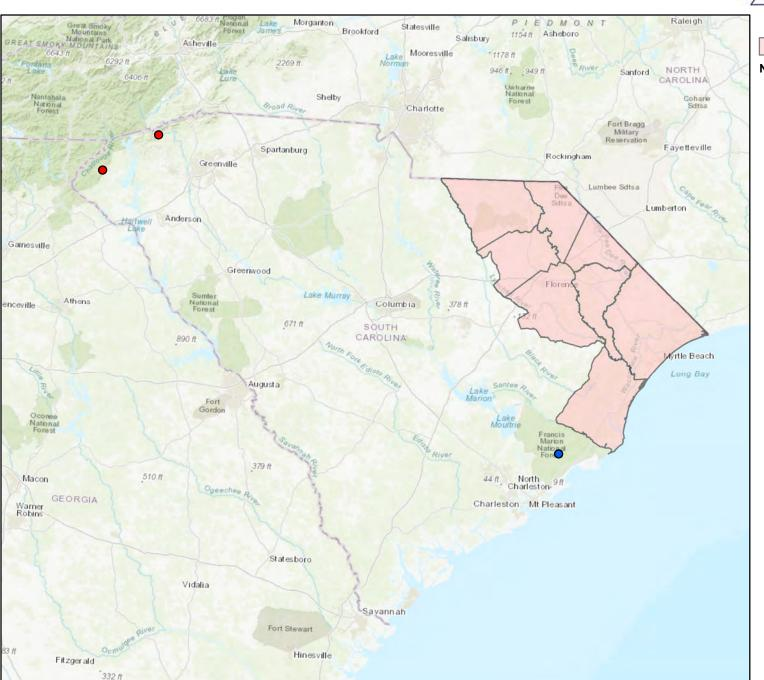


Sources: Critical Habitat data obtained from the US Fish and Wildlife Service; ESRI Imagery Basemap service.

Map G-2. Northern Long Eared Bat Critical Habitat Hurricane Florence Single-Family Housing Program



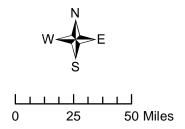




Study Area

Northern Long Eared Bat Critical Habitat

- Hibernacula
- Maternity Roost



Sources: Northern Long Eared Bat Habitat Data obtained from the US Fish and Wildlife Servicel; ESRI Imagery Basemap service.

Exhibit G-1. United States Fish and Wildlife Service Clearance to Proceed Letter



United States Department of the Interior FISH AND WILDLIFE SERVICE

176 Croghan Spur Road, Suite 200 Charleston, South Carolina 29407 May 30, 2019



U.S. Fish and Wildlife Service Clearance to Proceed with U.S.

Department of Commerce, U.S. Department of Housing and Urban Development, and U.S.

Department of Agriculture Projects

The U.S. Fish and Wildlife Service (Service) is one of two lead Federal Agencies mandated with the protection and conservation of Federal trust resources, including threatened and endangered species listed under the Endangered Species Act of 1973 (16 U.S.C. 1531 et seq.) (ESA). The U.S. Department of Commerce (DOC), U.S. Department of Housing and Urban Development (HUD), as well as the U.S. Department of Agriculture (USDA) allocate grant funds for rural development projects. Accordingly, obligations under the ESA and the National Environmental Policy Act (NEPA) require HUD and USDA to perform an environmental impact review prior to a project's approval. Primarily, these projects involve repair, maintenance, or reconstruction of existing facilities on previously developed land.

Many of the DOC, HUD, and USDA projects result in no adverse impacts to federally protected species. In determining if your project will have an effect on federally protected species or designated critical habitat under the jurisdiction of the Service, we provide this guidance, relative to the criteria listed below, applicable to many DOC, HUD, and USDA project requests. If the project description falls in one of the categories and the Federal agency, or their designee, determines there is no effect or impact to federally protected species or designated critical habitat, no further action is required under section 7 of the ESA. Please note this guidance applies only to projects in South Carolina.

Description of DOC, HUD, and USDA Projects Covered

The following types of projects have been evaluated by the Service in accordance with ESA and NEPA:

- Purchase machinery, equipment, and supplies for use in existing structures and buildings.
- Finance or refinance existing structures or properties. Transfer of loans where the original lending or mortgage institutions for existing projects are no longer holding the loans and the properties transfer via back loans.
- Construct, expand, maintain, remove, replace, or rehabilitate structures on developed or
 otherwise disturbed areas. Examples of developed or disturbed areas include paved,
 filled, graveled, routinely mowed vegetated grasses, agricultural fields, and pasturelands.
 Undeveloped areas are those sites where natural vegetation dominates.
- New, refurbished, or expanded parking lots and amenities associated with existing or proposed private, commercial, or industrial developments that do not expand into previously undeveloped areas.
- Implement streetscape beautification projects. Examples of these projects include the removal and replacement of existing sidewalks, curbing, or gutters; demolishing and

- disposing of existing curbing; installing irrigation systems for plants; installing or replacing streetlights, benches, or trashcans; and installing handicap sidewalk ramps or new sidewalks within city limits in right of ways.
- Repair, replace, or renovate existing wastewater treatment facilities, water supply facilities, and storm water facilities (such as drainage ditches and ponds) without expansion of the existing site boundary.
- Install or replace pipelines or transmission lines using trenchless technology (directional drilling) techniques. Trenchless technology eliminates the need to disturb the environment caused by excavating and backfilling trenches.
- Install or replace pipelines by trench and back fill within previously disturbed lands such
 as, but not limited to, maintained easements and transportation right of ways <u>provided a</u>
 protected species survey is performed and no protected species are found on the site.

The Service recommends that project proponents indicate which of the criteria are applicable to the project when submitting to the appropriate permitting agency.

Northern Long-eared Bat Consideration

The Service issued a nationwide programmatic biological opinion (PBO) for the northern long-eared bat (Myotis septentrionalis, NLEB) on January 5, 2016. The PBO was issued pursuant to section 7(a)(2) of the ESA to address impacts that Federal actions may have on this species. In addition, the Service published a final 4(d) rule on January 14, 2016, which details special consultation provisions for Federal actions that may affect the NLEB. Briefly, the PBO and the 4(d) rule allow for "incidental" take of the NLEB throughout its range under certain conditions. Take is defined in section 3 of the ESA as to harass, harm, pursue, hunt, shoot, wound, kill, trap, capture or collect, or to attempt to engage in any such conduct. Further, incidental take is defined as take that results from, but is not the purpose of, carrying out an otherwise lawful activity. Under the PBO and 4(d) rule, all incidental take of the NLEB is exempted from the ESA's take prohibitions under certain conditions. However, incidental take is prohibited within one quarter mile from known hibernacula and winter roost, or within 150 feet from a known maternity roost tree during the months of June and July.

In consideration of known hibernacula, winter roosts, and maternity roost tree locations in South Carolina, this letter hereby offers blanket concurrence for a may affect, but is not likely to adversely affect determination for the NLEB if the proposed work occurs more than one quarter mile from known hibernacula, winter roosts, or is further than 150 feet from a known maternity roost trees. If an activity falls within one-quarter mile of hibernacula or winter roost or within 150 feet of a maternity roost tree additional consultation with the Service will be required. As a conservation measure for all projects it is recommended that all tree clearing activities be conducted during the NLEB inactive season of November 15th to March 31st of any given year.

Clearance to Proceed

For all of the above listed projects that meet the criteria, have no effect or impact upon federally protected species or designated critical habitat, and, if applicable, meet the requirements of the NLEB 4(d) rule no further coordination with the Service is necessary. This letter may be

downloaded and serve as the Service's concurrence letter for your project. <u>The protected species survey or assessment conducted for the property should be included with this letter when submitting the project to Federal permitting agencies.</u>

Please note that obligations under the ESA must be reconsidered if: (1) new information reveals impacts of this identified action may affect any listed species or critical habitat in a manner not previously considered; (2) this action is subsequently modified in a manner which was not considered in this assessment; or (3) a new species is listed or critical habitat is designated that may be affected by the identified action.

The Service recommends that project proponents contact the South Carolina Department of Natural Resources regarding potential impacts to State protected species. If the proposed project will impact streams and/or wetlands, please contact the U.S. Army Corps of Engineers, Charleston District. The Service appreciates your cooperation in the protection of federally listed species and their habitats in South Carolina.

Sincerely

Thomas D. McCoy Field Supervisor

Exhibit G-2. E-mail Correspondence with the SCESFO Deputy Field Supervisor

Karyn Desselle

From: Caldwell, Mark <mark_caldwell@fws.gov>
Sent: Monday, January 25, 2021 7:35 AM

To: Karyn Desselle Cc: Wolf, Morgan

Subject: RE: [EXTERNAL] NLEB Maternity Roosts and Hibernacula in SC

Karyn,

Good morning and thank you for your request. The Service is not aware of any new NLEB hibernacula in SC. There are only the two that you have noted. Bats have been captured in various locations but the only maternity roost noted is the one Berkeley County.

Mark

Mark A. Caldwell
Deputy Field Supervisor
US Fish and Wildlife Service
South Atlantic-Gulf Region
South Carolina Ecological Services
176 Croghan Spur Road, Suite 200
Charleston, SC 29407
843-300-0426 (direct line)
843-870-0041 (cell)
843-300-0189 – facsimile

This email correspondence and any attachments to and from this sender is subject to the Freedom of Information Act and may be disclosed to third parties.

From: Karyn Desselle < Karyn Desselle@hornellp.com>

Sent: Friday, January 22, 2021 5:50 PM
To: Caldwell, Mark < mark caldwell@fws.gov>

Subject: [EXTERNAL] NLEB Maternity Roosts and Hibernacula in SC

This email has been received from outside of DOI - Use caution before clicking on links, opening attachments, or responding.

Good afternoon Mark,

It's been a while but we spoke in January 2019, regarding the locations of NLEB maternity roosts and hibernacula in SC, for the purposes of conducting environmental reviews for the HUD CDBG-DR funded Housing Program for the South

Carolina Disaster Recovery Office (now under the Office of Resilience). At that time, you provided the locations below. With the release of new information showing increases in the range of the species, we wanted to see if there have been any changes in hibernacula and maternity roost locations?

0.25 Mi Buffer - Pickens County hibernacula at Table Rock State Park : 35.043748, -82.709153 0.25 Mi Buffer - Oconee County hibernacula at Stumphouse Tunnel; 34.811032, -83.123822

150 ft Buffer - Berkeley County maternity roost - located approximately at 33.10744, -79.65790.

Also, we will be sending out a few programmatic notices over the next few weeks/months, should we send those to charleston_regulatory@fws.gov or to your attention, or someone else? Thanks in advance!

Best Regards,

Karyn Desselle

Manager, Government Services | HORNE

0: 225.755.9798 D: 225.341.6169 M: 225.931.7052

10000 Perkins Rowe, Suite 610 Bldg G, Baton Rouge, LA 70810

homelip.com [gcc02.safelinks.protection.outlook.com] Linkedin [gcc02.safelinks.protection.outlook.com] Twitter [gcc02.safelinks.protection.outlook.com] Blog [gcc02.safelinks.protection.outlook.com]

Exhibit G-3. Letter to South Carolina Ecological Services Field Office



South Carolina Disaster Recovery Office

Office of Resilience Benjamin I. Duncan II, Program Director 632 Rosewood Drive

Columbia, South Carolina 29201 803.896.4068 803.771.2887 Fax

Date: January 26, 2021

To: Mr. Mark A. Caldwell, Deputy Field Supervisor

U.S. Fish and Wildlife Service South Carolina Ecological Services 176 Croghan Spur Road, Suite 200

Charleston, SC 29407

Re: South Carolina Office of Resilience, Disaster Recovery Office (SCDRO) Hurricane Florence

Single-Family Housing Program

Dear Mr. Caldwell:

The State of South Carolina received a Community Development Block Grant Disaster Recovery (CDBG-DR) allocation from Housing and Urban Development (HUD), under the 2018 and 2019 Supplemental Appropriations for Disaster Relief Acts in response to Hurricane Florence. In September 2018, South Carolina was impacted by hurricane storm surge, high winds, tornados and flash flooding from Hurricane Florence as it made landfall near Wrightsville Beach, North Carolina Sept. 14, 2018 as a Category 1 hurricane. After landfall, Florence stalled briefly and then began a slow southwestward track over South Carolina as it weakened to a tropical storm, bringing tropical storm force wind gusts and heavy rains to eastern parts of the state. Nearly half of the state of South Carolina experienced prolonged power outages, flooding and other obstacles in the days and weeks that followed Hurricane Florence; however, the storm's impacts were most acutely felt east of Interstate 95 and north of Interstate 26, where significant flooding, hurricane force winds, tornadoes and coastal storm surges claimed four lives and caused extensive damage to infrastructure, homes, and businesses; resulting in eight (8) counties being eligible for Individual Assistance under the Presidential disaster declaration FEMA DR-4394 issued September 16, 2018. To assist the most vulnerable populations in their recovery efforts, the State has developed a housing program to meet the housing needs as identified through the unmet needs assessment and is proposing to use CDBG-DR funds to implement the Hurricane Florence Single-Family Housing Program.

The South Carolina Office of Resilience, Disaster Recovery Office (SCDRO) is the responsible entity for completing the federally required environmental review in accordance with 24 CFR Part 58. To that end, SCDRO is preparing a Tiered Environmental Review in accordance with the National Environmental Policy Act (NEPA) requirements, and as a means of establishing and documenting the process that will be utilized to conduct site-specific environmental reviews, as individual project locations are identified. Pursuant to this process, we are notifying your agency of the intended purpose and proposed activities to be undertaken by the Hurricane Florence Single-Family Housing Program, so that you may review and provide feedback on the process SCDRO is proposing to meet Endangered Species Act of 1973 (section 7) and 50 CFR Part 402 standards/requirements.

The Housing Program's goal is to provide housing that is safe, sanitary and secure. SCDRO will accomplish this goal through the housing program, focusing on single family home repair / rehabilitation of stick-built and manufactured housing units, reconstruction of stick-built homes, replacement of manufactured homes, and strategic buyouts (further described below). SCDRO will prioritize assistance based on social vulnerability factors as outlined in the South Carolina Hurricane Florence Action Plan. The Program will assist owners of single-family properties in the eight (8) disaster declared counties: Chesterfield, Darlington, Dillon, Florence, Georgetown, Horry, Marlboro and Marion. While the program strives to fund as many eligible projects as funding will allow, current estimates indicate that the program will fund approximately 500 single-family repair / replacement / reconstruction projects, 15 rental repair projects and 50 homeowner buyouts across all eight (8) counties.

Housing Program Activities*

- 1. Repair/Rehabilitation of existing single-family housing (stick-built or manufactured)
- 2. Replacement of damaged Manufactured Housing Units (MHUs) deemed unrepairable
- 3. Reconstruction of stick-built single-family homes deemed unrepairable
- 4. Limited Relocation Assistance (to be considered on a case-by-case basis)
- 5. Repair of stick-built single-family (1-4 unit) rental properties
- 6. Acquisition/Buyout and conversion to green space

*During the execution of these activities, as needed and appropriate, there will be the identification of opportunities for mitigation enhancement measures, improvement of resilience, ancillary improvements such as elevation and access ramps, and assistance to applicants in completing program applications.

For the purposes of performing the required CDBG-DR environmental review, each single-family project (program activity) will be categorized as one of the following Proposed Actions:

Proposed Action 1: 'Rehabilitation' - Repair / rehabilitation of an existing stick-built, single-family structure (rental or owner-occupied) on a previously disturbed parcel. All activities will be limited to the existing footprint of the extant structure and associated utilities.

Proposed Action 2: 'Rehabilitation and Elevation' – Repair / rehabilitation and elevation of an existing stick-built, single-family structure on a previously disturbed parcel, as required by NFIP and program guidelines.

Proposed Action 3: 'MHU Replacement' - Replacement of an existing manufactured home on a previously disturbed parcel. MHU will be demolished/removed and a new MHU installed in the same location, within the disturbed area associated with the damaged structure.

Proposed Action 4: 'MHU Replacement and Elevation' – Replacement and elevation/structural reinforcement of an existing manufactured home on a previously disturbed parcel. MHU will be demolished/removed and a new MHU installed in the same location, within the disturbed area associated with the damaged structure. The new MHU will be elevated and/or installed with appropriate structural reinforcement, as required by NFIP and program guidelines.

Proposed Action 5: 'Stick-Built Reconstruction' — Reconstruction of an existing stick-built, single-family structure on a previously disturbed parcel. The damaged structure will be demolished, and a new structure will be constructed in the same location, within the disturbed area of the parcel associated with the damaged structure.

Proposed Action 6: 'Stick-Built Reconstruction and Elevation' – Reconstruction and elevation of an existing stick-built, single-family structure on a previously disturbed parcel. As required by NFIP or program guidelines, the new structure may be elevated. The damaged structure will be demolished, and a new elevated structure will be constructed in the same location, within the disturbed area of the parcel associated with the damaged structure. The structure will be elevated in accordance with NFIP and program guidelines.

Proposed Action 7: 'Acquisition/Buyout' – Acquisition/Buyout of damaged single-family properties within the 100-year floodplain. Once acquired and once all utilities have been secured, damaged structure(s) will be demolished, and the site will be cleared of all debris. Properties will then be converted to green space in perpetuity. This activity will be limited to properties located in the most impacted and distressed counties: Dillon, Horry, and Marion.

Review Process

The Endangered Species Act (ESA) and its implementing regulations provide Federal agencies with a mandate to conserve State- and Federally listed, threatened and endangered (T&E) species and ensure that any action they authorize, fund, or carry out is not likely to jeopardize the continued existence of a listed species in the wild, or destroy or adversely modify its critical habitat. The Service's South Carolina Ecological Services Field Office (SCESFO) developed blanket authorizations for activities that routinely have minimal or no effect upon trust resources, including certain projects undertaken by the Department of Housing and Urban Development (HUD).

The "U.S. Fish and Wildlife Service Clearance to Proceed with U.S. Department of Commerce, U.S. Department of Housing and Urban Development, and U.S. Department of Agriculture Projects" blanket authorization letter updated May 30, 2019, states "If the project description falls in one of the categories and the Federal agency, or their designee, determines there is no effect or impact to federally protected species or designated critical habitat, no further action is required under Section 7 of the ESA." The 'Description of DOC, HUD, and USDA Projects Covered' under the blanket authorization letter includes: Construct, expand, maintain, remove, replace, or rehabilitate structures on developed or otherwise disturbed areas. Examples of developed or disturbed areas include paved, filled, graveled, routinely mowed vegetated grasses, agricultural fields, and pasturelands. Undeveloped areas are those sites where natural vegetation dominates. The letter also provides guidance on the nationwide programmatic biological opinion (PBO) and the final 4(d) rule for the northern long-eared bat (Myotis septentrionalis, NLEB). Under the PBO and 4(d) rule, all incidental take of the NLEB is exempted from the ESA's take prohibitions under certain conditions. However, incidental take is prohibited within one quarter mile from known hibernacula and winter roost, or within 150 feet from a known maternity roost tree during the months of June and July. There are two (2) known hibernacula and one (1) known maternity roost in South Carolina. The proposed project activities fall under category 3 of the blanket authorization letter.

To expedite environmental review while complying with Part 58 and other applicable laws and regulations, we appreciate your feedback or concurrence with the proposed approach as outlined above. I am available at your convenience should you have any questions or require additional information at 803-822-9580 or eric.fosmire@admin.sc.gov.

Sincerely,

Eric Fosmire

Legal Director, South Carolina Disaster Recovery Office

The South Carolina Office of Resilience 632 Rosewood Drive, Columbia, SC 29201

CC: Benjamin I. Duncan II, SCDRO Karyn Desselle, HORNE LLP Lauren Poche, HORNE LLP Daniel Paul, HORNE LLP

Exhibit G-4. SCESFO Hurricane Florence Activities Concurrence Letter



United States Department of the Interior

FISH AND WILDLIFE SERVICE

176 Croghan Spur Road, Suite 200 Charleston, South Carolina 29407



January 28, 2021

Mr. Eric Fosmire, Legal Director South Carolina Disaster Recovery Office The South Carolina Office of Resilience 632 Rosewood Drive Columbia, South Carolina 29201

Re: Environmental Review for Housing Program, Multiple Counties, South Carolina FWS Log# 2021-I-0325

Dear Mr. Fosmire:

The U.S. Fish and Wildlife Service (Service) has received the South Carolina Disaster Recovery Office (SCDRO) letter for the proposed housing program in various counties of South Carolina. The SCDRO has received an allocation from the Department of Housing and Urban Development (HUD) for disaster relief operations following Hurricane Florence, which impacted South Carolina in September 2018. Allocations will be used provide safe housing for those impacted by the hurricane. The program strives to fund over 500 single-family projects, rental repair, and homeowner buyouts across Chesterfield, Darlington, Dillon, Florence, Georgetown, Horry, Marlboro, and Marion Counties in SC. Pursuant to section 7 of the Endangered Species Act (16 U.S.C. 1531 eq. seq.)(ESA). SCDRO requires concurrence regarding potential impacts these activities may have upon federally protected species.

The SCDRO has determined activities under the safe housing program will have minimal or no effect upon federally protected threatened and endangered species or federally designated critical habitat and is seeking the Service's concurrence on the use of the Depart of Commerce, HUD, and US Department of Agriculture Rural Developments Blanket Clearance letter. We agree that use of this blanket letter is appropriate for the intended program provided all requirements of blanket letter are followed. Any deviation from the requirements may require additional consultation with this office.

In addition, obligations under the ESA must be reconsidered if: (1) new information reveals impacts of this identified action may affect any federally listed species or critical habitat in a manner not previously considered; (2) this action is subsequently modified in a manner, which was not considered in this assessment, or (3) a new species is listed or critical habitat is designated that may be affected by the identified action.

The Service recommends SCDRO consider species that have been petitioned for listing under the ESA as well as Candidate Species that may be in the project area. These species are collectively referred to as "At-Risk Species" (ARS). Although there are no Federal protections afforded to

ARS incorporating proactive measures to avoid or minimize harm to ARS may improve their status and assist with precluding the need to list these species. Additional information on ARS can be found at:

http://www.fws.gov/southeast/candidateconservation

The Service recommends that SCDRO contact the SC Department of Natural Resources for potential impacts to state listed species. Please contact the US Army Corps of Engineers – Charleston District regarding potential impacts to wetland resources. If you have any questions on this correspondence, please contact Mark Caldwell at (843) 300-0426 or by email: mark-caldwell@fws.gov and reference FWS log # 2021-I-0325.

Sincerely,

Thomas D. McCoy
Thomas D. McCoy
Field Supervisor

TDM/MAC

H. Explosive and Flammable Hazards

24 CFR 51(c)

Regulatory Agencies Consulted

All agency coordination will be conducted on a case-by-case basis.

Regulatory Background and Broad Review Determination

There are inherent potential dangers associated with locating HUD-assisted projects near hazardous facilities which store, handle, or process hazardous substances of a flammable or explosive nature. Project sites located too close to facilities handling, storing or processing conventional fuels, hazardous gases or chemicals of an explosive or flammable nature may expose occupants or end-users of a project to the risk of injury in the event of a fire or an explosion. To address this risk, regulations at 24 CFR Part 51 Subpart C require "HUD-assisted projects" to be separated from these facilities by a distance that is based on the contents and volume of the aboveground storage tank, or to implement mitigation measures.

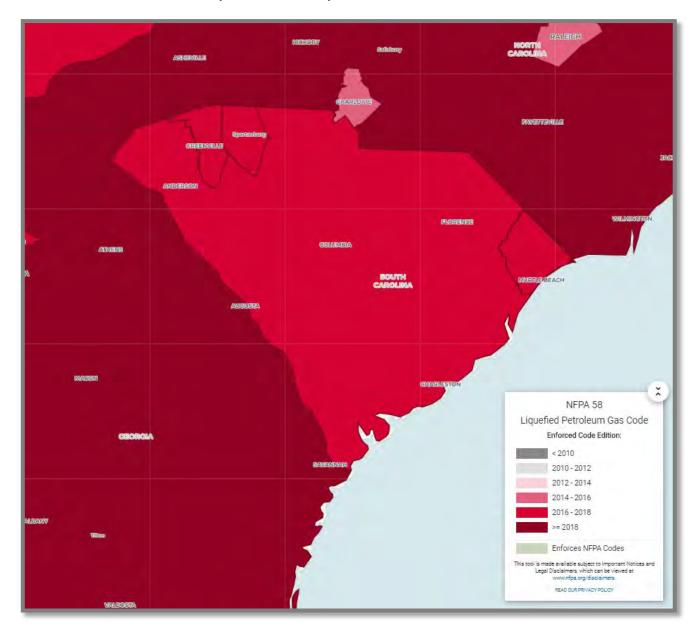
The definition of "HUD-assisted project" at 24 CFR 51.201 is predicated on whether the project increases the number of people exposed to hazardous operations. Therefore, activities to reconstruct, rehabilitate, or replace housing that existed prior to the disaster, where the number of dwelling units is not increased, and the activities are limited to the general area of the pre-existing footprint, are not required to apply the acceptable separation distance (ASD) standards in 24 CFR Part 51C. An ASD analysis is required if the number of dwelling units increases and / or the building footprint changes substantially, potentially bringing the structure (and number of residents) closer to an aboveground tank containing a flammable or explosive substance.

HUD has updated the definition of "hazard" in 24 CFR 51.201 to exclude from mandatory separation distance requirements in 24 CFR part 51, subpart C all containers that are 1,000 gallons or less in water volume capacity and comply with the National Fire Protection Association Code 58, in the 2017 edition (NFPA 58 (2017)). Therefore, the following categories of containers are not covered by 24 CFR Part 51 Subpart C requirements, in spite of the fact that they store or handle covered gases or liquids:

- Stationary aboveground containers that store natural gas and have floating tops
- Underground storage containers, mobile conveyances (tank trucks, barges, railroad tank cars), and pipelines, such as high-pressure natural gas transmission pipelines or liquid petroleum pipelines
- Aboveground storage tanks that are ancillary to a one-to-four-unit single-family FHA-insured property
- Aboveground storage tanks containing liquified petroleum gas ("LPG" or propane) when they are 1,000 gallons or less in volume and comply with the National Fire Protection Association (NFPA) Code 58, version 2017 (NFPA 58 (2017)).

In these jurisdictions, citation to the NFPA website (codefinder.nfpa.org) referencing the applicable state or local code is sufficient to document that any tank in that jurisdiction containing propane of 1,000 gallons or less water volume is excepted from coverage under 24 CFR part 51, subpart C. As verified by NFPA Code

<u>Finder</u>, with the exception of a single reference by IFGC in the City of Columbia to NFPA (2014), the entire State of South Carolina, including the project area, has adopted and is in compliance with NFPA 58 (2017) (see Map H-1). The City of Columbia is outside of the project area for the program.



Map H-1. NFPA 58 Liquefied Petroleum Gas Code

Site Specific Review Process

Projects involving reconstruction, rehabilitation, or replacement of housing that existed prior to the disaster, where the number of dwelling units is not increased and the activities are limited to the general area of the pre-existing footprint, will not require further review for above ground storage tanks.

Projects involving a relocation of an MHU to a new location on the same property or to a different previously developed property will require further review. An ASD analysis using HUD's <u>ASD Calculator</u> will be performed for all ASTs identified within 1 mile of the project site, through site reconnaissance, detailed review of recent aerial imagery and contacting local agencies with an interest in tracking the locations of ASTs within a specific community. If the AST meets or exceeds the acceptable separation distance from the project site, or the risk of exposure to blast overpressure and thermal radiation can be sufficient mitigated through the presence of natural barriers, existing man-made barriers, or reconfiguring or relocating the project site, the project may proceed. The Tier II Sit-Specific Review Checklist will document the determination, to include the ASD analysis and any mitigating factors, as required.

If the acceptable separation distance is not met, and mitigating factors are insufficient to prevent exposure to blast overpressure and thermal radiation, the project cannot proceed.

I. Farmland Protection

Farmland Protection Policy Act of 1981, particularly sections 1504(b) and 1541; 7 CFR 658

Regulatory Agencies Consulted

U.S. Department of Agriculture, South Carolina Natural Resources Conservation Service (NRCS)

Regulatory Background and Broad Review Determination

The Farmland Protection Policy Act (FPPA) of 1981 (7 USC 4201 et seq.) regulates Federal actions with the potential to convert farmland to non-agricultural uses. The purpose of the Act, as regulated in 7 CFR 658, is "to minimize the extent to which Federal programs contribute to the unnecessary and irreversible conversion of farmland to nonagricultural uses."

"Farmland", in accordance with 7 CFR 658.2(a), is defined as "prime or unique farmlands as defined in section 1540(c)(1) of the Act or farmland that is determined by the appropriate ... government agency ... to be farmland of statewide or local importance." The definition further explains that farmland does not include land already in or committed to urban development or water storage, and that farmland already in urban development includes all land with a density of 30 structures per 40-acre area.

Pursuant to 7 CFR § 658.3(c) the Farmland Protection Policy Act (FPPA) does not apply to the purchase, maintenance, renovation or replacement of existing structures and sites converted prior to application for HUD funding, including actions related to the construction of minor new ancillary structures, such as garages or sheds.

Hence, the regulations to protect Farmlands do not apply to projects involving rehabilitation, reconstruction, acquisition/buyout (demolition of an existing structure), replacement of existing homes, and relocation of replacement MHUs onto previously developed lots where all existing utility connections and systems are in place, as these properties were previously converted to non-agricultural use when the initial development occurred (see Map I-1).

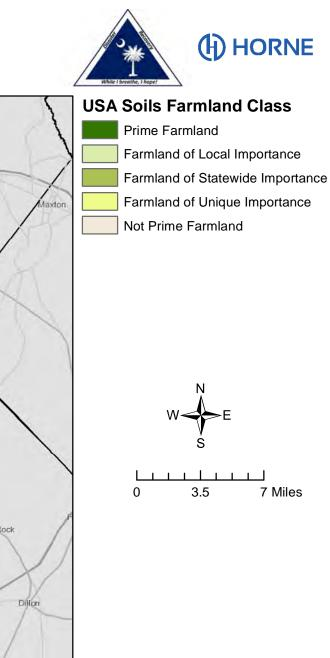
Additionally, the SC NRCS was contacted on May 8, 2018 regarding Hurricane Matthew housing program activities (see Exhibit I-1). A response was received on June 1, 2018 stating that, "The project [...] is in an area already in urban development or is in existing right-of-ways. There is no significant impact on Prime or Statewide Important Farmlands" (see Exhibit I-2). The SC NRCS was contacted for comment regarding project compliance for activities related to Hurricane Florence in a letter dated January 26, 2021 (see Exhibit I-3). In a response dated February 11, 2021, NRCS stated, "The proposed site may involve areas of Prime Farmland; however, we consider the location to be 'land committed to urban development' due to its previous development as residential areas. Due to this reason, this project is exempt from provisions of FPPA and no further consideration from protection is required. However, the Natural Resource Conservation Service (NRCS) strongly encourages the use of acceptable erosion control methods during the construction of this project." (see Exhibit I-4) Erosion control measures have been incorporated into the mitigation measures applicable to all project types.

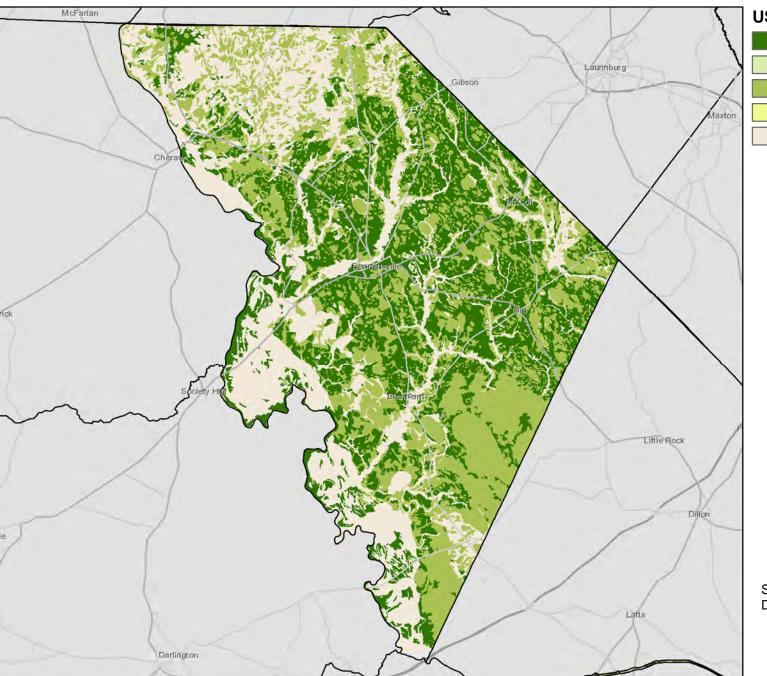
The Farmland Protection review is concluded at the Tier I Broad Environmental Review Level.

Site Specific Review Process

FPPA does not apply to the proposed project activities. The Tier II Site-Specific Review Checklist will document that the review was concluded at the Tier I level.

Map I-1. Prime Farmland - Marlboro County
Hurricane Florence Single-Family Housing Program





Sources: NRCS Farmland and Soils Data compiled by ESRI Living Atlas; ESRI Imagery Basemap service.

Exhibit I-1. Letter to USDA South Carolina Natural Resource Conservation Service



May 8, 2018

Ms. Ann English
State Conservationist
USDA Strom Thurmond Federal Building
1835 Assembly Street, Room 985 Columbia,
SC 29201
ann.english@sc.usda.gov

RF: South Carolina Department of Commerce, Disaster Recovery Office (SCDRO) - Rehabilitation & Reconstruction of Single-Family Homes and Replacement of Manufactured Housing Units – **Hurricane Matthew - B-16-DL-45-0001. Farmland Protection Policy Act Consultation.**

Dear Ms. English:

Hurricane Matthew ravaged the coastal communities of South Carolina, Hurricane Matthew made landfall near McClellanville, a small fishing community in Charleston County, as a category one hurricane on October 8, 2016. Neighborhoods were left in ruins as the storm cut a path of destruction through South Carolina. A large portion of South Carolina was under a State of Emergency for the second time in as many years. Wind damage from the storm demolished homes across the coastal counties of the state. Entire neighborhoods were underwater over forty miles inland. 833,000 homes were without electricity, 400,000 people evacuated from their homes in advance of the storm. Despite this, four South Carolina residents lost their lives. Hundreds more lost their homes.

South Carolina is proposing to use CDBG-DR funds to assist homeowners in the following disaster declared counties: Dillon, Marlboro, Chesterfield, Beaufort, Jasper, Barnwell, Allendale, and Hampton, in achieving safe and code compliant housing that meets minimum property standards through rehabilitation, reconstruction and replacement of manufactured homes. The remaining Hurricane Matthew disaster declared counties were covered in the Broad Reviews completed for the 2015 Flood Declaration.

The South Carolina Department of Commerce, Disaster Recovery Office (SCDRO) is the responsible entity for completing the federally required environmental review in accordance with 24 CFR Part 58. SCDRO has retained the Ardurra Group to assist with the environmental review. For the NEPA review of the rehabilitation, reconstruction, and replacement of manufactured homes, SCDRO intends to perform a tiered review to obtain programmatic clearances on those NEPA elements for which no impact is anticipated to occur and establish programmatic guidelines and standards for site specific reviews in areas of potential impact. To expedite environmental review while complying with Part 58 and other applicable laws and regulations, your determination of no affect or input on the need for individual consultation concerning compliance is sought for the following types of projects:

Ardufra Group, LLC

632 Rosewood Drive Columbia, SC 29201



- Rehabilitation & Reconstruction of Single-Family Homes
 o The reconstruction work will not
 expand the original footprint of the structure if possible. If lot restrictions apply and the
 footprint must be expanded, the footprint will not be increased in a floodplain or a wetland.
- Replacement of Damaged Manufactured Housing Units (MHU) Deemed Unrepairable
 Through a Feasibility Review o The replacement of damaged MHUs will be replaced
 on the original site.

If you have any questions or need additional information please contact Kristine Sinkez, Program Manager, at 347-366-1397 or ksinkez@ardurragroup.com or Robert Krause, Historic Preservation Specialist, at 347-352-7807 or RKrause@ardurragroup.com.

Sincerely,

Robert Krause, PhD

Pokert E. Krause

Historic Preservation Specialist

Exhibit I-2. Response from SC NRCS Regarding Hurricane Matthew Housing Program Activities



United States Department of Agriculture

Robert Krause, PhD Ardurra Group, LLC 632 Rosewood Drive Columbia, SC 29201 JUN 0 1 2018

RE: Hurricane Matthew - B-16-DL-45-0001

Rehabilitation & Reconstruction of Single-Family Homes and Replacement of Manufactured Housing Units for disaster declared counties: Dillon, Marlboro, Chesterfield, Beaufort, Jasper, Barnwell, Allendale, and Hampton

Dear Mr. Krause:

The project listed above is in an area already in urban development or is in existing right-ofways. There is no significant impact on Prime or Statewide Important Farmlands.

For future reference, NRCS policy and procedures on prime and unique farmlands are published in the Code of Federal Regulations 7CFR657. The website is: http://www.access.gpo.gov/nara/cfr/waisidx_00/7cfr657_00.html. Detailed information can be found in Section 657.5 on this website.

If you have any questions, please contact Kamara Holmes, State Soil Scientist at kamara.holmes@sc.usda.gov or (803) 253-3896.

Sincerely,

State Conservationist

cc:

Kamara Holmes, State Soil Scientist, NRCS, Columbia, SC

Natural Resources Conservation Service 1835 Assembly Street, Room 950 Columbia, South Carolina 29201 (803) 253-3935 Fax: (855) 565-9308 Helping People Help the Land An Equal Opportunity Provider and Employer

Exhibit I-3. Letter to USDA SC NRCS Regarding Hurricane Florence Housing Program Activities



South Carolina Disaster Recovery Office Office of Resilience Benjamin I. Duncan II, Program Director 632 Rosewood Drive Columbia, South Carolina 29201 803,896,4068 803,771,2887 Fax

Date: January 26, 2021

To: Ms. Ann English, State Conservationist United States Department of Agriculture Strom Thurmond Federal Building 1835 Assembly Street, Room 950

Columbia, SC 29201

Re: South Carolina Office of Resilience, Disaster Recovery Office (SCDRO) Hurricane Florence Single-Family Housing Program

Dear Ms. English:

The State of South Carolina received a Community Development Block Grant Disaster Recovery (CDBG-DR) allocation from Housing and Urban Development (HUD), under the 2018 and 2019 Supplemental Appropriations for Disaster Relief Acts in response to Hurricane Florence. In September 2018, South Carolina was impacted by hurricane storm surge, high winds, tornados and flash flooding from Hurricane Florence as it made landfall near Wrightsville Beach, North Carolina Sept. 14, 2018 as a Category 1 hurricane. After landfall, Florence stalled briefly and then began a slow southwestward track over South Carolina as it weakened to a tropical storm, bringing tropical storm force wind gusts and heavy rains to eastern parts of the state. Nearly half of the state of South Carolina experienced prolonged power outages, flooding and other obstacles in the days and weeks that followed Hurricane Florence; however, the storm's impacts were most acutely felt east of Interstate 95 and north of Interstate 26, where significant flooding, hurricane force winds, tornadoes and coastal storm surges claimed four lives and caused extensive damage to infrastructure, homes, and businesses; resulting in eight (8) counties being eligible for Individual Assistance under the Presidential disaster declaration FEMA DR-4394 issued September 16, 2018. To assist the most vulnerable populations in their recovery efforts, the State has developed a housing program to meet the housing needs as identified through the unmet needs assessment and is proposing to use CDBG-DR funds to implement the Hurricane Florence Single-Family Housing Program.

The South Carolina Office of Resilience, Disaster Recovery Office (SCDRO) is the responsible entity for completing the federally required environmental review in accordance with 24 CFR Part 58. To that end, SCDRO is preparing a Tiered Environmental Review in accordance with the National Environmental Policy Act (NEPA) requirements, and as a means of establishing and documenting the process that will be utilized to conduct site-specific environmental reviews, as individual project locations are identified. Pursuant to this process, we are notifying your agency of the intended purpose and proposed activities to be undertaken by the Hurricane Florence Single-Family Housing Program, so that you may review and provide feedback on the process SCDRO is proposing to meet Farmlands Protection Policy Act of 1981 (1504(b) and 1541) and 7 CFR Part 658 standards/requirements.

The Housing Program's goal is to provide housing that is safe, sanitary and secure. SCDRO will accomplish this goal through the housing program, focusing on single family home repair / rehabilitation of stick-built and manufactured housing units, reconstruction of stick-built homes, replacement of manufactured homes, and strategic buyouts (further described below). SCDRO will prioritize assistance based on social vulnerability factors as outlined in the South Carolina Hurricane Florence Action Plan. The Program will assist owners of single-family properties in the eight (8) disaster declared counties: Chesterfield, Darlington, Dillon, Florence, Georgetown, Horry, Marlboro

and Marion. While the program strives to fund as many eligible projects as funding will allow, current estimates indicate that the program will fund approximately 500 single-family repair / replacement / reconstruction projects, 15 rental repair projects and 50 homeowner buyouts across all eight (8) counties.

Housing Program Activities*

- 1. Repair/Rehabilitation of existing single-family housing (stick-built or manufactured)
- 2. Replacement of damaged Manufactured Housing Units (MHUs) deemed unrepairable
- Reconstruction of stick-built single-family homes deemed unrepairable
- 4. Limited Relocation Assistance (to be considered on a case-by-case basis)
- 5. Repair of stick-built single-family (1-4 unit) rental properties
- 6. Acquisition/Buyout and conversion to green space

*During the execution of these activities, as needed and appropriate, there will be the identification of opportunities for mitigation enhancement measures, improvement of resilience, ancillary improvements such as elevation and access ramps, and assistance to applicants in completing program applications.

For the purposes of performing the required CDBG-DR environmental review, each single-family project (program activity) will be categorized as one of the following Proposed Actions:

Proposed Action 1: 'Rehabilitation' - Repair / rehabilitation of an existing stick-built, single-family structure (rental or owner-occupied) on a previously disturbed parcel. All activities will be limited to the existing footprint of the extant structure and associated utilities.

Proposed Action 2: 'Rehabilitation and Elevation' – Repair / rehabilitation and elevation of an existing stick-built, single-family structure on a previously disturbed parcel, as required by NFIP and program guidelines.

Proposed Action 3: 'MHU Replacement' – Replacement of an existing manufactured home on a previously disturbed parcel. MHU will be demolished/removed and a new MHU installed in the same location, within the disturbed area associated with the damaged structure.

Proposed Action 4: 'MHU Replacement and Elevation' – Replacement and elevation/structural reinforcement of an existing manufactured home on a previously disturbed parcel. MHU will be demolished/removed and a new MHU installed in the same location, within the disturbed area associated with the damaged structure. The new MHU will be elevated and/or installed with appropriate structural reinforcement, as required by NFIP and program guidelines.

Proposed Action 5: 'Stick-Built Reconstruction' — Reconstruction of an existing stick-built, single-family structure on a previously disturbed parcel. The damaged structure will be demolished, and a new structure will be constructed in the same location, within the disturbed area of the parcel associated with the damaged structure.

Proposed Action 6: 'Stick-Built Reconstruction and Elevation' – Reconstruction and elevation of an existing stick-built, single-family structure on a previously disturbed parcel. As required by NFIP or program guidelines, the new structure may be elevated. The damaged structure will be demolished, and a new elevated structure will be constructed in the same location, within the disturbed area of the parcel associated with the damaged structure. The structure will be elevated in accordance with NFIP and program guidelines.

Proposed Action 7: 'Acquisition/Buyout' - Acquisition/Buyout of damaged single-family properties within the 100-year floodplain. Once acquired and once all utilities have been secured, damaged structure(s) will be demolished, and the site will be cleared of all debris. Properties will then be converted to green space in perpetuity. This activity will be limited to properties located in the most impacted and distressed counties. Dillon, Horry, and Marion.

Review Process

Pursuant to 7 CFR § 658.3(c) the Farmland Protection Policy Act (FPPA) does not apply to the purchase, maintenance, renovation or replacement of existing structures and sites converted prior to application for HUD funding, including actions related to the construction of minor new ancillary structures, such as garages or sheds. Hence, the regulations to protect Farmlands do not apply to projects involving rehabilitation, reconstruction, acquisition/buyout (demolition of an existing structure), replacement of existing homes, and relocation of replacement MHUs onto previously developed lots where all existing utility connections and systems are in place, as these properties were previously converted to non-agricultural use when the initial development occurred (Proposed Actions 1 through 7). Additionally, the SC NRCS was contacted on May 8, 2018 regarding Hurricane Matthew housing program activities. A response was received on June 1, 2018 stating that, "the project is in an area already in urban development or is in existing right-of-ways. There is no significant impact on Prime or Statewide Important Farmlands." Compliance is achieved at the Tier I Broad Review Level.

To expedite environmental review while complying with Part 58 and other applicable laws and regulations, we appreciate your feedback or concurrence with the proposed approach as outlined above. I am available at your convenience should you have any questions or require additional information at 803-822-9580 or eric.fosmire@admin.sc.gov.

Sincerely,

Eric Fosmire

Legal Director, South Carolina Disaster Recovery Office

The South Carolina Office of Resilience 632 Rosewood Drive, Columbia, SC 29201

CC: Benjamin I. Duncan II, SCDRO Karyn Desselle, HORNE LLP Lauren Poche, HORNE LLP Daniel Paul, HORNE LLP

Exhibit I-4. Concurrence Letter from USDA SC NRCS for Hurricane Florence Housing Program Activities



United States Department of Agriculture

Benjamin I. Duncan II, Program Director South Carolina Disaster Recovery Office Office of Resilience 632 Rosewood Drive Columbia, SC 29201

FEB 1 1 2021

Dear Mr. Duncan:

RE: South Carolina Office of Resilience, Disaster Recovery Office (SCDRO) Hurricane Florence Single-Family Housing Program

I have reviewed the information provided in your correspondence dated January 26, 2021, concerning the repair/rehabilitation of stick-built and manufactured housing units, reconstruction of stick-built homes, and replacement of manufactured homes located in Chesterfield, Darlington, Dillon, Florence, Georgetown, Horry, Marlboro, and Marion Counties in South Carolina. This review is part of the National Environmental Policy Act (NEPA) evaluation for the U.S Department of Housing and Urban Development (HUD). I have evaluated the proposed sites as required by the Farmland Protection Policy Act (FPPA).

The proposed site may involve areas of Prime Farmland; however, we consider the location to be "land committed to urban development" due to its previous development as residential areas. Due to this reason, this project is exempt from provisions of FPPA and no further consideration from protection is necessary. However, the Natural Resources Conservation Service (NRCS) strongly encourages the use of acceptable erosion control methods during the construction of this project.

For future reference, NRCS policy and procedures on prime and unique farmlands are published in the Code of Federal Regulations 7CFR657. The website is: https://www.ecfr.gov/cgi-bin/text-idx?SID=a5afcfaf7f6185ee7c835d365b1d478c&mc=true&tpl=/ecfrbrowse/Title07/7tab_02.tpl. Detailed information can be found in Section 657.5 on this website.

If you have any questions, please Kristine Ryan, State Soil Scientist at Kristine Ryan@usda.gov or (803) 253-3896.

Sincerely,

ANN ENGLISH State Conservationist

cc: Kristine Ryan, State Soil Scientist, NRCS, Columbia, SC

Natural Resources Conservation Service 1835 Assembly Street, Room 950 Columbia, South Carolina 29201 (803) 253-3935 Helping People Help the Land An Equal Opportunity Provider and Employer

J. Historic Preservation

National Historic Preservation Act of 1966, particularly sections 106 and 110; 36 CFR Part 800

Regulatory Agencies Consulted

South Carolina Department of Archives and History State Historic Preservation Officer Catawba Indian Nation Tribal Historic Preservation Officer

Regulatory Background and Broad Review Determination

Section 106 of the National Historic Preservation Act of 1966 (NHPA), as amended, requires the lead federal agency with jurisdiction over a federally funded or federally-licensed activity to consider impacts to historic properties before approving a project. The implementing regulation of Section 106, issued by the Advisory Council on Historic Preservation (ACHP), is 36 CFR 800. If the project requires Section 106 approval, it is called an undertaking. The historic preservation review process mandated by Section 106 is outlined in regulations issued by the Advisory Council on Historic Preservation. Revised regulations, "Protection of Historic Properties" (36 CFR 800), became effective August 5, 2004 (https://www.achp.gov/protecting-historic-properties). Resources for evaluation include: the National Register database, existing state and local inventories, local historical and preservation organizations, and local planning departments to identify properties that are listed in or eligible for the National Register.

The NHPA regulation establishes the process to identify cultural resources that may be impacted by the undertaking and evaluate their eligibility for listing on the National Register of Historic Places (NRHP). It further requires assessing the effects of an undertaking on historic properties, and specifies the consultation methods to avoid, reduce, or mitigate any adverse effects to historic properties. Adverse effects include, but are not limited to, destruction or alteration of all or part of a property; isolation from or alteration of its surrounding environment; introduction of visual, audible, or atmospheric elements that are out of character with the property or that alter its setting; transfer or sale of a federally owned property without adequate conditions or restrictions regarding preservation, maintenance, or use; and neglect of a property resulting in its deterioration or destruction.

A historic property is defined as any building, district, structure, archaeological site, or object that is either listed, or eligible for listing, in the NRHP. Under this regulatory definition, other cultural resources can be present within a project's Area of Potential Effect but are not considered historic properties if they do not meet the NRHP eligibility requirements. To be considered eligible for the NRHP, a property must meet one of the four following criteria (36 CFR 60.4): (a) they are associated with events that have made a significant contribution to the broad patterns of our history; (b) they are associated with the lives of persons significant in our past; (c) they embody the distinctive characteristics of a type, period, or method of construction, or that represent the work of a master, or that possess high artistic values, or that represent a significant and distinguishable entity whose components may lack individual distinction; or (d) they have yielded, or may be likely to yield, information important in prehistory or history.

South Carolina has more than 1,400 listings in the National Register of Historic Places, including more than 160 historic districts, with new listings added every year (see Table J-1 and Map J-1).

Table J1. South Carolina Historic Resources

	BUILDING	DISTRICT	OBJECT	SITE	STRUCTURE
SOUTH CAROLINA	1080	297	3	163	69

	BUILDING	DISTRICT	SITE	STRUCTURE
CHESTERFIELD	6	2	1	
DARLINGTON	37	12	3	
DILLON	13	4		1
FLORENCE	19	6	4	
GEORGETOWN	20	12	3	5
HORRY	25	7	2	1
MARION	11	3		
MARLBORO	8	4		

The South Carolina Department of Archives and History was contacted for comment regarding project compliance for activities related to Hurricane Matthew in a letter dated October 11, 2016 (see Exhibit J-1). In an email dated October 18, 2016, the following clarifications and guidance was provided (see Exhibit J-2), "Rehabilitation and Reconstruction of Single-Family Homes: Rehabs of buildings less than 45 years old would be excluded per I.B.1 of the FEMA PA. Otherwise, other specific rehab activities can be excluded primarily under II.'s Tier Two Allowances, regardless of building age. Demolition and/or Reconstruction to buildings less than 45 years old would be excluded per II.B.11. If a building is well over 45 years old and its activities (rehab, demolition and/or reconstruction) are not excluded from review per the Allowances then standard Section 106 consultation is recommended."

"Replacement of MHU's: These would also be addressed by the above citations. However, while the FEMA PA does not specifically address MHU's (i.e. mobile homes), our office has no concerns with repairs to, or demolition or replacement of any MHU, regardless of age. Consultation with our office for MHU projects is not necessary."

Follow-up letters seeking additional comments regarding project compliance for activities related to Hurricane Florence were sent to both the South Carolina Department of Archives and History State Historic Preservation Officer (SHPO) and the Catawba Indian Nation Tribal Historic Preservation Officer on January 26, 2021 (see Exhibits J-3 and J-5 respectively). The SC SHPO responded on 2/8/2021 concurring with the consultation approach outlined in the January 26, 2021 letter (see Exhibit J-4). No response was received from the THPO.

The HUD Addendum to the South Carolina Programmatic Agreement (PA) among the Federal Emergency Management Agency, The South Carolina State Historic Preservation Officer, The South Carolina Emergency Management Division, and Tribes Participating as Invited Signatories to include the South Carolina Disaster

Recovery Office and Participating South Carolina Units of General Local Government, was executed on November 16, 2016 (see Exhibit J-6). This document follows the process defined therein.

Site Specific Review Process

All projects have the potential to adversely affect historic properties through inappropriate alterations to:

- 1. the applicant building itself (if listed or eligible for listing on the National Register of Historic Places [NRHP]);
- 2. a NRHP-listed or NRHP-eligible district if the work site is within its boundaries; and/or
- 3. an archaeology site that is NRHP-listed or NRHP-eligible, or that is significant to a Native American Tribe.

Above-ground (architectural history) and below-ground (archaeology) assessments have different review requirements. They shall be assessed separately by appropriate professionals, overseen by an archaeologist and architectural historian that each meet their respective qualifications as listed by the Secretary of the Interior (SOI) (https://www.nps.gov/history/local-law/arch_stnds_9.htm).

The storm-damaged house will be confirmed to be greater or less than 45 years of age through property records, aerial imagery, and by a Secretary-of-Interior qualified architectural historian. It will also be verified if the proposed site is within or adjacent to a NRHP-listed or a NRHP-eligible historic district (including local districts and any defined potential future historic districts).

If the proposed activities meet the first tier PA allowance(s), this will be recorded on the SSC and the historic preservation review is concluded for both archaeology and architectural history.

If the proposed activity does not meet the first-tier allowances, an SOI-qualified architectural historian/archaeologist, as appropriate, will further evaluate whether it is already NRHP-listed or is potentially eligible for listing as a NRHP property at the individual level. If not, and all project activities comply with the second-tier allowances in the PA, these shall be identified on the SSC and the architectural review shall be completed by the SOI-qualified architectural historian/archaeologist, as appropriate. If the activities do not conform to the second-tier allowances in the PA, a South Carolina Section 106 Project Review Form will be completed and submitted to the SC SHPO for their review and response, within the designated review period. All agency correspondence will be placed into the ERR and any required mitigation measures will be entered onto the SSC.

If that review indicates that the building is NRHP-listed or potentially individually NRHP-eligible, is located within any designated historic district (local, NRHP-eligible, or NRHP-listed) or the pre-storm residence is of historic-age and project activities do not meet PA allowances, then a memorandum or letter report South Carolina Section 106 Project Review Form with appropriate photographs and maps will be prepared by the SOI-qualified architectural historian/archaeologist. This document will also identify whether the proposed program activity will result in a Section 106 determination of "No Adverse Effect" or "Adverse Effect" to the district, including contributing buildings within the viewshed of the proposed activity. When needed, the form will include recommendations conditions for No Adverse Effect determinations or proposed mitigation measures for findings of "Adverse Effect". The form will then be submitted to the SC SHPO for their review and

response, within the designated review period. All agency correspondence will be placed into the ERR and any required mitigation measures will be entered onto the SSC.

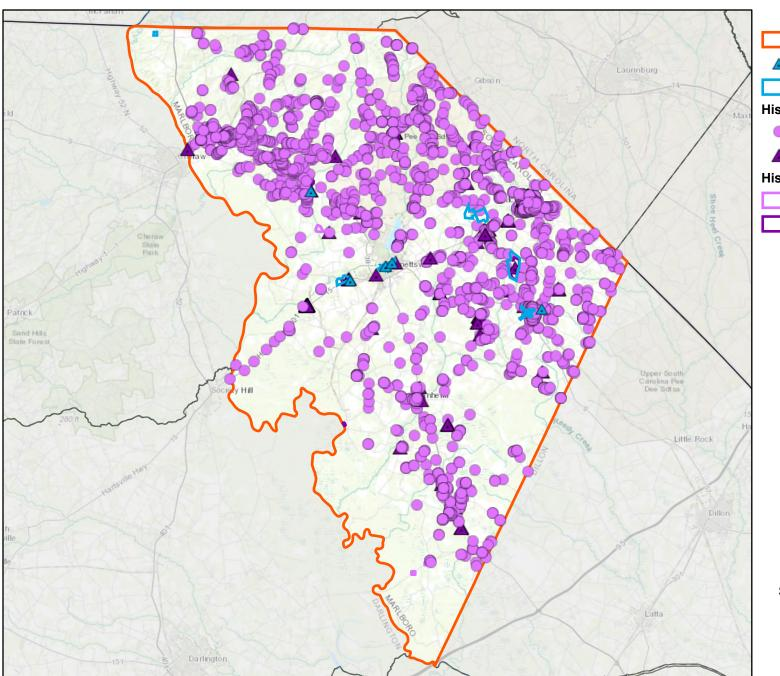
Native American Tribal Consultation

Consultation with the tribes participating as invited signatories will occur when proposed activities touch or are within the boundaries of a known prehistoric site, are located on tribal lands, or unanticipated discoveries occur that include but are not limited to human remains and funerary objects. The consultation documents will be prepared by an SOI-qualified archaeologist and sent by the SCDRO to the designated tribal contacts.

Map J-1. Historic Preservation - Marlboro County Hurricane Florence Single-Family Housing Program







County Boundary

NRHP Structures

NRHP Areas

Historic Structures

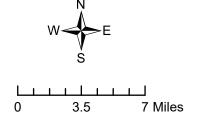
Not Eligible/Requires Evaluation

▲ Eligible

Historic Areas

Not Eligible/Requires Evaluation

Significant Resource



Sources: Historic Preservation Data obtained from the State of North Carolina GIS Portal; ESRI Imagery Basemap service.

Exhibit J-1. Letter to SC Department of Archives and History Regarding Hurricane Matthew Related Activities



Colore Value Devote Management Billion A Manhammat Dr. Colore S. (2015) (1) 20:559 S. Lin (4) 20:559 S. Lin (4) 20:559 S. Lin (4) 20:559 S. Lin (4) 20:559 S. Lin (5) 20:559 S. Lin (6) 20:559 S. Lin (6) 20:559 S. Lin (7) 20:559 S. Lin (7) 20:559 S. Lin (8) 20:559 S. L

Oct. 11th 2016

Dr. W. Eric Emerson
SHPO DEPARTMENT OF ARCHIVES & HISTORY
8301 PARKLANE ROAD COLUMBIA, SC 29223-4905
Email: eemerson@scdah.state.us Phone: 803.896.6167

RE: South Carolina Department of Commerce, Disaster Recovery Office (SCDRO) - Rehabilitation & Reconstruction of Single-Family Homes and Replacement of Manufactured Housing Unit's

Dear Dr. Emerson:

The state of South Carolina was included into the Community Development Block Grant Disaster Recovery (CDBG-DR) program on December 18, 2015. In October 2015, South Carolina received unprecedented and historical rainfall and flooding. This heavy rainfall of over 20 inches across the state came from an upper atmospheric low-pressure system that funneled tropical moisture from Hurricane Joaquin. Heavy rainfall occurred across South Carolina during October 1–5, 2015, the storm caused major flooding from the central to the coastal areas of South Carolina to compute streamflow from monitored river stage. The floods caused loss of life and extensive damage to many dams, bridges, roads, homes, and businesses. South Carolina is proposing to use CDBG-DR funds to assist homeowners in the following disaster declared counties: Bamberg, Berkeley, Colhoun, Charleston, Clarendon, Colleton, Darlington, Dorchester, Fairfield, Florence, Georgetown, Greenwood, Greenville, Horry, Kershaw, Lee, Marion, Newberry, Orangeburg, Spartanburg, Sumter and Williamsburg, in achieving safe and code compliant housing that meets minimum property standards through rehabilitation, reconstruction and replacement of manufactured homes.

The South Carolina Department of Commerce, Disaster Recovery Office (SCDRO) is the responsible entity for completing the federally required environmental review in accordance with 24 CFR Part 58. SCDRO has retained the Ardurra Group to assist with the environmental review. For the NEPA review of the rehabilitation, reconstruction, and replacement of manufactured homes, SCDRO intends to perform a tiered review to obtain programmatic clearances on those NEPA elements for which no impact is anticipated to occur and establish programmatic guidelines and standards for site specific reviews in areas of potential impact. To expedite environmental review while complying with Part 58 and other applicable laws and regulations, your determination of no affect or input on the need for individual consultation concerning compliance is sought for the following types of projects:

- Rehabilitation & Reconstruction of Single-Family Homes
 - The reconstruction work will not expand the original footprint of the structure if possible. If lot restrictions apply and the footprint must be expanded, the footprint will not be increased in a floodplain or a wetland.
- Replacement of Damaged Manufactured Housing Units (MHU) Deemed Unrepairable Through a Feasibility Review

Ardurra

o The replacement of damaged MHUs will be replaced on the original site.

Please do not hesitate to contact me at 225-954-5136 or dgalose@ardurragroup.com should you have any questions or require additional information.

Sincerely,

Derek A. Galose Environmental Manager Ardurra Group

CC: Angela L Dahlgren, Ardurra Group

CC: Eric Fosmire, SCDRO

Exhibit J-2. E-mail Reply from SC Department of Archives and History Regarding Hurricane Matthew Related Activities

From: Sylvest, John <JSylvest@scdah.sc.gov>
Sent: Tuesday, October 18, 2016 4:49 PM

To: Derek Galose
Cc: Johnson, Elizabeth

Subject: RE: Tier I reviews for the SCDRO of the South Carolina Department of

Commerce

Derek,

Thank you for your October 11 letter. Our input regarding the types of projects you raised is as follows. Of course, this all takes into account the signing of the HUD Addendum to the FEMA PA by SCDRO and all parties, as well as your approval as qualified preservation professional:

Rehabilitation and Reconstruction of Single-Family Homes: Rehabs of buildings less than 45 years old would be excluded per I.B.1 of the FEMA PA. Otherwise, other specific rehab activities can be excluded primarily under II.'s Tier Two Allowances, regardless of building age. Demolition and/or Reconstruction to buildings less than 45 years old would be excluded per II.B.11. If a building is well over 45 years old and its activities (rehab, demolition and/or reconstruction) are not excluded from review per the Allowances then standard Section 106 consultation is recommended.

Replacement of MHU's: These would also be addressed by the above citations. However, while the FEMA PA does not specifically address MHU's (i.e. mobile homes), our office has no concerns with repairs to, or demolition or replacement of any MHU, regardless of age. Consultation with our office for MHU projects is not necessary. However you want to discuss documenting this for your HUD environmental record may need further discussion with Nancy Boone or Lenwood Smith at HUD.

I hope this helps. I will be out on paternity leave any time now for much of the next month. If you have any questions in the meantime you can always try Elizabeth Johnson, copied, if I'm unreachable or unresponsive.

Thanks,

John D. Sylvest South Carolina Department of Archives and History State Historic Preservation Office (SHPO) 8301 Parklane Road Columbia, SC 29223 phone: 803.896.6129 fax: 803.896.6167 SHPO Website. http://shpo.sc.gov

From: Derek Galose [mailto:dgalose@ardurragroup.com]

Sent: Thursday, October 13, 2016 1:54 PM

To: Sylvest, John

Subject: RE: Tier I reviews for the SCDRO of the South Carolina Department of Commerce

John,

I have attached a letter explaining the Program and that we will be conducting a Tiered Environmental Review for the SCDRO Single Family Housing Recovery Program. The letter was also mailed to your office.

I know how slammed you can get! I used to work at the Louisiana SHPO as a 106 Reviewer for all Disaster Recovery Projects.

Before I call you tomorrow I wanted to send you a brief overview below of how we will be conducting the Tier I review.

The Tier 1 review addresses and analyzes those environmental impacts related to the proposed activities that might occur on a typical site within the geographic area. This includes examining the applicable laws and authorities (e.g., floodplains, coastal zones, wetlands, aboveground storage tanks, etc.). For example, if the target area is not within a 100-year floodplain or a coastal zone management area, none of the project sites will be affected no matter where they are located in the target area. On the other hand, if a portion of the target area is within a 100-year floodplain, then the grantee must complete the required compliance process to decide whether to fund any future projects within the floodplain, including whether mitigation measures are feasible

For activities requiring an environmental assessment, the Tier 1 review must also assess project effects related to a longer list of environmental factors (e.g., compatibility with surrounding land uses, conformance with zoning plans, nuisances that affect site safety, displacement of people or businesses, solid waste management, etc.).

In short, a tiered review focuses on a targeted geographic area (i.e., maximum size is a single census tract) to address and analyze environmental impacts related to the proposed activities that might occur on a typical project site within that area. The specific addresses/locations of the individual properties are not known at this time. However, once individual project sites are located any remaining environmental compliance issues that could not be resolved until project locations became known are now completed, according to standards for approval previously established for the target area.

Thank you for your time!

Derek A. Galose Environmental Manager

South Carolina Disaster Management Office 632 Resewood Dr., Columbia, SC 29201 (t) 225.954.5136

www.ardurragroup.com



From: Sylvest, John [mailto:JSylvest@scdah.sc.gov]
Sent: Thursday, October 13, 2016 11:49 AM
To: Derek Galose dgalose@ardurragroup.com

Subject: RE: Tier I reviews for the SCDRO of the South Carolina Department of Commerce

Hi Derek,

I would point you to our Section 106 review guidance pages at http://shpo.sc.gov/programs/revcomp/Pages/default.aspx and call me soon if you have any questions. Otherwise, frankly I am slammed right now with projects and am on hold for paternity leave any time in the next two weeks.

For any project requiring consultation with our office we would want our Section 106 Project Review Form or a cover letter containing all equivalent information and findings pursuant to 36 CFR 800, photographs and maps of the project area, and any associated drawings, plans, background research, records of consultation with other consulting parties, etc. that would be applicable. All this is referenced on our website and in the Section 106 regulations documentation standards. The FEMA PA touches it on it as well.

The HUD PA being finalized now will not be applicable to you. It is for direct HUD undertakings under Part 50 of their regs, not Part 58 responsible entity undertakings.

Look forward to working with you as well. Thanks,

John D. Sylvest
South Carolina Department of Archives and History
State Historic Preservation Office (SHPO)
8301 Parklane Road
Columbia, SC 29223
phone: 803.896.6129 fax: 803.896.6167
SHPO Website: http://shpo.sc.gov

From: Derek Galose [mailto:dgalose@ardurragroup.com]

Sent: Thursday, October 13, 2016 10:51 AM

To: Sylvest, John

Subject: Tier I reviews for the SCDRO of the South Carolina Department of Commerce

Good Morning John,

I was given your information from Eric Fosmire with SCDRO of the South Carolina Department of Commerce. I wanted to see if you would have some time tomorrow so I could meet with you and explain the program and how we will be conducting the Environmental Reviews and also discuss how you would like the reviews designed for your review.

I will be on the 11:00am call today about the HUD South Carolina Tribal Consultation for HUD Addendum to the FEMA PA.

I also have some questions about which PA we should follow to conduct our reviews because I saw your office has a draft PA between HUD Region IV for HUD-Funded Activities.

I look forward to working with you.

Best regards,

Derek

Derek A. Galose **Environmental Manager** South Carolina Disaster Management Office 632 Rosewood Dr., Columbia, SC 29201 (t) 225.954.5136 www.ardurragroup.com Ardurra

Exhibit J-3. Letter to SC Department of Archives and History State Historic Preservation Officer (SHPO)



South Carolina Disaster Recovery Office Office of Resilience

Benjamin I. Duncan II, Program Director 632 Rosewood Drive Columbia, South Carolina 29201 803.896.4068 803.771.2887 Fax

Date: January 26, 2021

To: Dr. W. Eric Emerson, Ph.D., State Historic Preservation Officer

South Carolina Department of Archives and History

8301 Parklane Road

Columbia, South Carolina 29233

Re: South Carolina Office of Resilience, Disaster Recovery Office (SCDRO) Hurricane Florence

Single-Family Housing Program

Dear Dr. Emerson:

The State of South Carolina received a Community Development Block Grant Disaster Recovery (CDBG-DR) allocation from Housing and Urban Development (HUD), under the 2018 and 2019 Supplemental Appropriations for Disaster Relief Acts in response to Hurricane Florence. In September 2018, South Carolina was impacted by hurricane storm surge, high winds, tornados and flash flooding from Hurricane Florence as it made landfall near Wrightsville Beach, North Carolina Sept. 14, 2018 as a Category 1 hurricane. After landfall, Florence stalled briefly and then began a slow southwestward track over South Carolina as it weakened to a tropical storm, bringing tropical storm force wind gusts and heavy rains to eastern parts of the state. Nearly half of the state of South Carolina experienced prolonged power outages, flooding and other obstacles in the days and weeks that followed Hurricane Florence; however, the storm's impacts were most acutely felt east of Interstate 95 and north of Interstate 26, where significant flooding, hurricane force winds, tornadoes and coastal storm surges claimed four lives and caused extensive damage to infrastructure, homes, and businesses; resulting in eight (8) counties being eligible for Individual Assistance under the Presidential disaster declaration FEMA DR-4394 issued September 16, 2018. To assist the most vulnerable populations in their recovery efforts, the State has developed a housing program to meet the housing needs as identified through the unmet needs assessment and is proposing to use CDBG-DR funds to implement the Hurricane Florence Single-Family Housing Program.

The South Carolina Office of Resilience, Disaster Recovery Office (SCDRO) is the responsible entity for completing the federally required environmental review in accordance with 24 CFR Part 58. To that end, SCDRO is preparing a Tiered Environmental Review in accordance with the National Environmental Policy Act (NEPA) requirements, and as a means of establishing and documenting the process that will be utilized to conduct site-specific environmental reviews, as individual project locations are identified. Pursuant to this process, we are notifying your agency of the intended purpose and proposed activities to be undertaken by the Hurricane Florence Single-Family Housing Program, so that you may review and provide feedback on the process SCDRO is proposing to meet National Historic Preservation Act of 1966 (sections 106 and 110) and 36 CFR Part 800 standards/requirements.

The Housing Program's goal is to provide housing that is safe, sanitary and secure. SCDRO will accomplish this goal through the housing program, focusing on single family home repair / rehabilitation of stick-built and manufactured housing units, reconstruction of stick-built homes, replacement of manufactured homes, and strategic buyouts (further described below). SCDRO will prioritize assistance based on social vulnerability factors as outlined in the South Carolina Hurricane Florence Action Plan. The Program will assist owners of single-family properties in the eight (8) disaster declared counties: Chesterfield, Darlington, Dillon, Florence, Georgetown, Horry, Marlboro and Marion. While the program strives to fund as many eligible projects as funding will allow, current estimates indicate that the program will fund approximately 500 single-family repair / replacement / reconstruction projects, 15 rental repair projects and 50 homeowner buyouts across all eight (8) counties.

Housing Program Activities'8

- 1. Repair/Rehabilitation of existing single-family housing (stick-built or manufactured)
- 2. Replacement of damaged Manufactured Housing Units (MHUs) deemed unrepairable
- 3. Reconstruction of stick-built single-family homes deemed unrepairable
- 4. Limited Relocation Assistance (to be considered on a case-by-case basis)
- 5. Repair of stick-built single-family (1-4 unit) rental properties
- 6. Acquisition/Buyout and conversion to green space

*During the execution of these activities, as needed and appropriate, there will be the identification of opportunities for mitigation enhancement measures, improvement of resilience, ancillary improvements such as elevation and access ramps, and assistance to applicants in completing program applications.

For the purposes of performing the required CDBG-DR environmental review, each single-family project (program activity) will be categorized as one of the following Proposed Actions:

Proposed Action 1: 'Rehabilitation' - Repair / rehabilitation of an existing stick-built, single-family structure (rental or owner-occupied) on a previously disturbed parcel. All activities will be limited to the existing footprint of the extant structure and associated utilities.

Proposed Action 2: 'Rehabilitation and Elevation' – Repair / rehabilitation and elevation of an existing stick-built, single-family structure on a previously disturbed parcel, as required by NFIP and program guidelines.

Proposed Action 3: 'MHU Replacement' – Replacement of an existing manufactured home on a previously disturbed parcel. MHU will be demolished/removed and a new MHU installed in the same location, within the disturbed area associated with the damaged structure.

Proposed Action 4: 'MHU Replacement and Elevation' – Replacement and elevation/structural reinforcement of an existing manufactured home on a previously disturbed parcel. MHU will be demolished/removed and a new MHU installed in the same location, within the disturbed area associated with the damaged structure. The new MHU will be elevated and/or installed with appropriate structural reinforcement, as required by NFIP and program guidelines.

Proposed Action 5: 'Stick-Built Reconstruction' – Reconstruction of an existing stick-built, single-family structure on a previously disturbed parcel. The damaged structure will be demolished, and a new structure will be constructed in the same location, within the disturbed area of the parcel associated with the damaged structure.

Proposed Action 6: 'Stick-Built Reconstruction and Elevation' – Reconstruction and elevation of an existing stick-built, single-family structure on a previously disturbed parcel. As required by NFIP or program guidelines, the new structure may be elevated. The damaged structure will be demolished, and a new elevated structure will be constructed in the same location, within the disturbed area of the parcel associated with the damaged structure. The structure will be elevated in accordance with NFIP and program guidelines.

Proposed Action 7: 'Acquisition/Buyout' – Acquisition/Buyout of damaged single-family properties within the 100-year floodplain. Once acquired and once all utilities have been secured, damaged structure(s) will be demolished, and the site will be cleared of all debris. Properties will then be converted to green space in perpetuity. This activity will be limited to properties located in the most impacted and distressed counties: Dillon, Horry, and Marion.

Review Process

Section 106 of the National Historic Preservation Act of 1966 (NHPA), as amended, requires the lead federal agency with jurisdiction over a federally-funded or federally-licensed activity to consider impacts to historic properties before approving a project. The HUD Addendum to the South Carolina Programmatic Agreement (PA) among the Federal Emergency Management Agency, The South Carolina State Historic Preservation Officer, The South Carolina Emergency Management Division, and Tribes Participating as Invited Signatories to include the South Carolina Disaster Recovery Office and Participating South Carolina Units of General Local Government.

was executed on November 16, 2016. The PA guides the review and consultation process for compliance with Section 106 of the NHPA. Above-ground (architectural history) and below-ground (archaeology) assessments have different review requirements. They shall be assessed separately by appropriate professionals, overseen by an archaeologist and architectural historian that each meet their respective qualifications as listed by the Secretary of the Interior (SOI) (https://www.nps.gov/history/local-law/arch stnds 9.htm). If the proposed activities meet the first tier PA allowance(s), this will be recorded on the SSC and the historic preservation review is concluded for both archaeology and architectural history. If the proposed activity does not meet the first-tier allowances, an SOIqualified architectural historian/archaeologist, as appropriate, will further evaluate whether it is already NRHPlisted or is potentially eligible for listing as a NRHP property at the individual level. If negative, and all project activities comply with the second-tier allowances in the PA, these shall be identified on the SSC and the architectural review shall be completed by the SOI-qualified architectural historian/archaeologist, as appropriate. If that review indicates that the building is NRHP-listed or potentially individually NRHP-eligible, is located within any designated historic district (local, NRHP-eligible, or NRHP-listed) or the pre-storm residence is of historic-age and project activities do not meet PA allowances, then a memorandum or letter report with appropriate photographs and maps will be prepared by the architectural historian. This document will also identify whether the proposed program activity will result in a Section 106 determination of "No Adverse Effect" or "Adverse Effect". The report will then be submitted to the SC SHPO to review and concur or object to the finding.

To expedite environmental review while complying with Part 58 and other applicable laws and regulations, we appreciate your feedback or concurrence with the proposed approach as outlined above. I am available at your convenience should you have any questions or require additional information at 803-822-9580 or eric.fosmire@admin.sc.gov.

Sincerely,

Eric Fosmire

Legal Director, South Carolina Disaster Recovery Office The South Carolina Office of Resilience

632 Rosewood Drive, Columbia, SC 29201

CC: Benjamin I. Duncan II, SCDRO Karyn Desselle, HORNE LLP Lauren Poche, HORNE LLP Daniel Paul, HORNE LLP

Exhibit J-4. Response from the SC SHPO Regarding Hurricane Florence Related Activities

Karyn Desselle

From: Sylvest, John <JSylvest@scdah.sc.gov>
Sent: Monday, February 8, 2021 9:18 AM
To: Karyn Desselle; Emerson, W. Eric

 Cc:
 Eric.Fosmire@admin.sc.gov; Ben.Duncan@admin.sc.gov; Daniel Paul; Lauren Poche

 Subject:
 RE: SCDRO - Notice of Early Public Review (FP) Hurricane Florence Single-Family

Housing Program

Good morning,

Thank you for providing your review notification for the Hurricane Florence Single-Family Housing Program. Our office concurs with the consultation approach outlined in your January 26, 2021 letter.

We look forward to the continuance of our positive consultation together.

Regards,



John D. Sylvest Project Review Coordinator State Historic Preservation Office (SHPO) SC Department of Archives & History 8301 Parklane Road Columbia, SC 29223 803.896.6129

https://scdah.sc.gov/historic-preservation [scdah.sc.gov]

From: Karyn Desselle < Karyn. Desselle@hornellp.com>

Sent: Tuesday, January 26, 2021 8:08 PM

To: Emerson, W. Eric <EEmerson@scdah.sc.gov>; Sylvest, John <JSylvest@scdah.sc.gov>

 $\textbf{Cc:} \ Eric. Fosmire@admin.sc.gov; \ Ben. Duncan@admin.sc.gov; \ Daniel \ Paul < Daniel. Paul@hornellp.com>; \ Lauren \ Pochenge \ Australia \ Paul < Daniel. Paul@hornellp.com>; \ Lauren \ Pochenge \ Paul < Daniel. Paul@hornellp.com>; \ Lauren \ Pochenge \ Paul < Daniel. Paul@hornellp.com>; \ Lauren \ Pochenge \ Paul < Daniel. Paul \ Paul$

<Lauren.Poche@hornellp.com>; Karyn Desselle <Karyn.Desselle@hornellp.com>

Subject: SCDRO - Notice of Early Public Review (FP) Hurricane Florence Single-Family Housing Program

Good afternoon,

Attached please find a letter summarizing the enclosed Early Public Review Floodplain Notices, which will publish tomorrow, January 27, 2021. Please submit any responses or comments as per the process outlined within the notice(s) of interest.

Karyn Dessells on behalf of,

Eric G. Fosmire
Legal Director | Disaster Recovery Office
The South Carolina Office of Resilience

Exhibit J-5. Letter to the Catawba Indian Nation Tribal Historic Preservation Officer



South Carolina Disaster Recovery Office Office of Resilience Benjamin I. Duncan II, Program Director 632 Rosewood Drive Columbia, South Carolina 29201 803.896.4068 803.771.2887 Fax

Date: January 26, 2021

To: Dr. Wenonah G. Haire, Tribal Historic Preservation Officer

Catawba Indian Nation 1536 Tom Steven Road Rock Hill, SC 29730

Re: South Carolina Office of Resilience, Disaster Recovery Office (SCDRO) Hurricane Florence Single-

Family Housing Program

Dear Dr. Haire:

The State of South Carolina received a Community Development Block Grant Disaster Recovery (CDBG-DR) allocation from Housing and Urban Development (HUD), under the 2018 and 2019 Supplemental Appropriations for Disaster Relief Acts in response to Hurricane Florence. In September 2018, South Carolina was impacted by hurricane storm surge, high winds, tornados and flash flooding from Hurricane Florence as it made landfall near Wrightsville Beach, North Carolina Sept. 14, 2018 as a Category 1 hurricane. After landfall, Florence stalled briefly and then began a slow southwestward track over South Carolina as it weakened to a tropical storm, bringing tropical storm force wind gusts and heavy rains to eastern parts of the state. Nearly half of the state of South Carolina experienced prolonged power outages, flooding and other obstacles in the days and weeks that followed Hurricane Florence; however, the storm's impacts were most acutely felt east of Interstate 95 and north of Interstate 26, where significant flooding, hurricane force winds, tornadoes and coastal storm surges claimed four lives and caused extensive damage to infrastructure, homes, and businesses; resulting in eight (8) counties being eligible for Individual Assistance under the Presidential disaster declaration FEMA DR-4394 issued September 16, 2018. To assist the most vulnerable populations in their recovery efforts, the State has developed a housing program to meet the housing needs as identified through the unmet needs assessment and is proposing to use CDBG-DR funds to implement the Hurricane Florence Single-Family Housing Program.

Under HUD regulation 24 CFR 58.4, the South Carolina Disaster Recovery Office (SCDRO) has assumed HUD's environmental review responsibilities for the project, including tribal consultation related to historic properties. Historic properties include archeological sites, burial grounds, sacred landscapes or features, ceremonial areas, traditional cultural places and landscapes, plant and animal communities, and buildings and structures with significant tribal association. SCDRO will conduct a review of this project to comply with Section 106 of the National Historic Preservation Act and its implementing regulations 36 CFR Part 800 and prepare a Tiered Environmental Review in accordance with the National Environmental Policy Act (NEPA) requirements as a means of establishing and documenting the process that will be utilized to conduct site-specific environmental reviews once individual project locations are identified. Pursuant to this process, we wish to inform your tribal nation of the intended purpose and proposed activities to be undertaken by the Hurricane Florence Single-Family Housing Program and invite you to be a consulting party in this review to help identify historic properties in the project area that may have religious and cultural significance to your tribe. If such properties exist, you would have the opportunity to help assess how the project might affect them, and if the project might have an adverse effect, we would like to discuss possible ways to avoid, minimize or mitigate potential adverse effects.

The Housing Program's goal is to provide housing that is safe, sanitary and secure. SCDRO will accomplish this goal through the housing program, focusing on single family home repair / rehabilitation of stick-built and

manufactured housing units, reconstruction of stick-built homes, replacement of manufactured homes, and strategic buyouts (further described below). SCDRO will prioritize assistance based on social vulnerability factors as outlined in the South Carolina Hurricane Florence Action Plan. The Program will assist owners of single-family properties in the eight (8) disaster declared counties: Chesterfield, Darlington, Dillon, Florence, Georgetown, Horry, Marlboro and Marion. While the program strives to fund as many eligible projects as funding will allow, current estimates indicate that the program will fund approximately 500 single-family repair / replacement / reconstruction projects, 15 rental repair projects and 50 homeowner buyouts across all eight (8) counties.

Housing Program Activities*

- 1. Repair/Rehabilitation of existing single-family housing (stick-built or manufactured)
- 2. Replacement of damaged Manufactured Housing Units (MHUs) deemed unrepairable
- 3. Reconstruction of stick-built single-family homes deemed unrepairable
- 4. Limited Relocation Assistance (to be considered on a case-by-case basis)
- 5. Repair of stick-built single-family (1-4 unit) rental properties
- Acquisition/Buyout and conversion to green space

*During the execution of these activities, as needed and appropriate, there will be identification of opportunities for mitigation enhancement measures, improvement of resilience, ancillary improvements such as elevation and access ramps, and assistance to applicants in completing program applications.

For the purposes or performing the required CDBG-DR environmental review, each single-family project (program activity) will be categorized as one of the following Proposed Actions:

Proposed Action 1: 'Rehabilitation' - Repair / rehabilitation of an existing stick-built, single-family structure (rental or owner-occupied) on a previously disturbed parcel. All activities will be limited to the existing footprint of the extant structure and associated utilities.

Proposed Action 2: 'Rehabilitation and Elevation' - Repair / rehabilitation and elevation of an existing stick-built, single-family structure on a previously disturbed parcel, as required by NFIP and program guidelines.

Proposed Action 3: 'MHU Replacement' – Replacement of an existing manufactured home on a previously disturbed parcel. MHU will be demolished/removed and a new MHU installed in the same location, within the disturbed area associated with the damaged structure.

Proposed Action 4: 'MHU Replacement and Elevation' – Replacement and elevation/structural reinforcement of an existing manufactured home on a previously disturbed parcel. MHU will be demolished/removed and a new MHU installed in the same location, within the disturbed area associated with the damaged structure. The new MHU will be elevated and/or installed with appropriate structural reinforcement, as required by NFIP and program guidelines.

Proposed Action 5: 'Stick-Built Reconstruction' – Reconstruction of an existing stick-built, single-family structure on a previously disturbed parcel. The damaged structure will be demolished, and a new structure will be constructed in the same location, within the disturbed area of the parcel associated with the damaged structure.

Proposed Action 6: 'Stick-Built Reconstruction and Elevation' – Reconstruction and elevation of an existing stick-built, single-family structure on a previously disturbed parcel. As required by NFIP or program guidelines, the new structure may be elevated. The damaged structure will be demolished, and a new elevated structure will be constructed in the same location, within the disturbed area of the parcel associated with the damaged structure. The structure will be elevated in accordance with NFIP and program guidelines.

Proposed Action 7: 'Acquisition/Buyout' - Acquisition/Buyout of damaged single-family properties within the 100-year floodplain. Once acquired and once all utilities have been secured, damaged structure(s) will be demolished, and the site will be cleared of all debris. Properties will then be converted to green space in perpetuity. This activity will be limited to properties located in the most impacted and distressed counties: Dillon, Horry, and Marion.

Review Process

SCDRO will review individual projects for potential adverse impacts to architectural and archaeological resources in accordance with the Addendum to the Programmatic Agreement Among the Federal Emergency Management Agency, the South Carolina State historic Preservation Officer, the South Carolina Emergency Management Division, and Tribes Participating as Invited Signatories to include, the South Carolina Disaster Recovery Office and Participating Units of Local Government.

As the Muscogee (Creek) Nation is not a signatory to the Programmatic Agreement, any time the SC State Historic Preservation Officer (SHPO) is consulted about potential archaeological concerns, a consultation letter can be sent to your attention regarding that individual project site. However, since the area of each project's potential land-impacts are relatively small, are located on privately-owned land, and more than 550 individual projects are anticipated, we would like to propose a more focused approach in which SCDRO (or its designee) will contact your Tribe when any of the following occur:

- (1) Proposed site work is within the boundaries of a known Native American archaeological as identified in the SC ArchSite Map.
- (2) Construction work exposes buried historical remains that have the potential to be Native American in origin.
- (3) Construction work exposes buried historic materials that could be related to Native American activities and which may be eligible for listing on the National Register of Historic Places.

If you wish to receive each individual project that is sent to the SC SHPO for archaeological review, please let us know and we will ensure that occurs. If you prefer to only be contacted when a proposed project is within and area of archaeological concerns or unexpected cultural materials are uncovered, please let us know this preference. If you do not wish to be a consulting party, please let us know that instead. To expedite environmental review while complying with Part 58 and other applicable laws and regulations, we appreciate your feedback or concurrence with the proposed approach within 30 days. If we have not received a response within 30 days, we will assume that you do not wish to be a consulting party and will implement accordingly.

I am available at your convenience should you have any questions or require additional information at 803-822-9580 or eric.fosmire@admin.sc.gov.

Sincerely,

Eric Fosmire

Legal Director, South Carolina Disaster Recovery Office

The South Carolina Office of Resilience 632 Rosewood Drive, Columbia, SC 29201

CC: Benjamin I. Duncan II, SCDRO Karyn Desselle, HORNE LLP Lauren Poche, HORNE LLP Daniel Paul, HORNE LLP

Exhibit J-6. FEMA Programmatic Agreement and HUD Addendum

1	
2	PROGRAMMATIC AGREEMENT AMONG
3	THE FEDERAL EMERGENCY MANAGEMENT AGENCY,
4	THE SOUTH CAROLINA STATE HISTORIC PRESERVATION OFFICE,
5	THE SOUTH CAROLINA EMERGENCY MANAGEMENT DIVISION,
6	AND TRIBES PARTICIPATING AS INVITED SIGNATORIES
7	THE TREE TRACTOR TO BE INVITED STORM TO BE
8	WHEREAS, the mission of the Federal Emergency Management Agency (FEMA) of the
9	Department of Homeland Security is to support our citizens and first responders to ensure that as
10 11	a nation we work together to build, sustain, and improve our capability to prepare for, protect against, respond to, recover from, and mitigate all hazards; and
12	WHEREAS, FEMA makes assistance available to States, Commonwealths, communities,
13	Federally recognized Indian Tribes (Tribes) and other eligible entities through programs
14	(Programs) set forth in Appendix A, pursuant to the Homeland Security Act of 2002, Pub. L. No.
15	107-296 (2002) (codified as amended at 6 U.S.C. § 101 et seq.); Robert T. Stafford Disaster
16 17	Relief and Emergency Assistance Act, Pub. L. No. 93-288 (1974) (codified as amended at 42 U.S.C. § 5121 et seq., (Stafford Act)); the National Flood Insurance Act of 1968, Pub. L. No. 90-
18	448 (1968) (as amended); the National Flood Insurance Reform Act of 1994, Pub. L. No. 103-325
19	(1994) (as amended); the Post-Katrina Emergency Management Reform Act of 2006, Pub. L. No.
20	109-295 (2006) (as amended); implementing regulations contained in Title 44 of the Code of
21	Federal Regulations (CFR), Executive Order 13407 (2006), and such other acts, executive orders,
22	implementing regulations, or Congressionally authorized programs as are enacted from time to
23	time; and
24	WINDRAM COMMAND
25 26	WHEREAS, FEMA has determined that implementing its Programs may result in Undertakings (as defined by 16 U.S.C. § 470w and 36 CFR § 800.16(y)) that may affect properties listed in or
27	eligible for listing in the National Register of Historic Places (National Register) pursuant to 36
28	CFR Part 60 (historic properties), and FEMA has consulted with the South Carolina State Historic
29	Preservation Officer (SHPO) pursuant to Section 106 of the National Historic Preservation Act
30	(NHPA), Pub. L. No. 89-665 (1966) (codified as amended at 16 U.S.C. § 470f), and the
31	regulations implementing Section 106 of the NHPA (Section 106) at 36 CFR Part 800; and
32	disconnected of other transfer of the state
33	WHEREAS, FEMA, the Advisory Council on Historic Preservation (ACHP) and the National
34	Conference of State Historic Preservation Officers (NCSHPO) have determined that FEMA's
35 36	Section 106 requirements can be more effectively and efficiently implemented and delays to the delivery of FEMA assistance minimized if a programmatic approach is used to stipulate roles and
37	responsibilities, exempt certain Undertakings from Section 106 review, establish protocols for
38	consultation, facilitate identification and evaluation of historic properties, and streamline the
39	assessment and resolution of adverse effects; and
40	
41	WHEREAS, FEMA has developed a Prototype Programmatic Agreement (FEMA Prototype
42	Agreement) pursuant to 36 CFR § 800.14(b)(4) in consultation with the ACHP and NCSHPO to
43 44	serve as a basis for negotiation of a State specific Programmatic Agreement (Agreement) with the SHPO, State Emergency Management Agency, and participating Tribe(s); and SC HP PA

Executed

WHEREAS, this Agreement conforms to the FEMA Prototype Agreement as designated by the ACHP on December 17, 2013 and therefore does not require the participation or signature of the ACHP; and

WHEREAS, in order to implement its Programs, FEMA will provide assistance to the State of South Carolina (Grantee) that may provide monies and other assistance to eligible subgrantees, and as such, the South Carolina Emergency Management Division that is typically responsible for administering funds provided under these Programs has participated in this consultation, and FEMA has invited the South Carolina Emergency Management Division to execute this Agreement as an Invited Signatory; and

WHEREAS, FEMA also may directly perform its own Undertakings pursuant to this Agreement; and

WHEREAS, in anticipation or in the immediate aftermath of an event, impacted communities and the State of South Carolina, and affected Tribes, may conduct critical preparedness, response and recovery activities to safeguard public health and safety and/or to restore vital community services and functions before, during, and or following an event. Some of these activities may become Undertakings requiring Section 106 review subject to the terms of this Agreement, and FEMA shall coordinate the appropriate review as warranted; and

WHEREAS, FEMA has determined that its Programs may result in Undertakings with the potential to affect historic properties having religious and cultural significance to Tribes, including sites that may contain human remains and/or associated cultural items; and

WHEREAS, FEMA recognizes that the Catawba Indian Nation, Cherokee Nation of Oklahoma, Eastern Band of Cherokee Indians, Eastern Shawnee Tribe of Oklahoma, Seminole Nation of Oklahoma, Seminole Tribe of Florida, Shawnee Tribe, Thlopthlocco Tribal Town, and United Keetoowah Band of Cherokee Indians Tribes may have sites of religious and cultural significance on or off Tribal lands [as defined in 36 CFR § 800.16(x)], and in meeting its Federal trust responsibility, FEMA has engaged in government-to-government consultation with the Tribe(s), and pursuant to 36 CFR § 800.2 (c)(2)(ii)(E) has invited the Tribe(s) to enter into an agreement that specifies how FEMA and the Tribe(s) will carry out Section 106 responsibilities, including the confidentiality of information; and

WHEREAS, the Catawba Indian Nation has assumed the responsibilities of the SHPO in its/their Tribal lands through appointment of a Tribal Historic Preservation Officer (THPO) in accordance with Section 101 of the NHPA, and FEMA shall consult with the THPO in lieu of the SHPO for Undertakings occurring on or affecting its/their Tribal lands; and

WHEREAS, notwithstanding the aforementioned invitation to enter into an agreement, FEMA has invited the Catawba Indian Nation, Cherokee Nation of Oklahoma, Eastern Band of Cherokee Indians, Eastern Shawnee Tribe of Oklahoma, Seminole Nation of Oklahoma, Seminole Tribe of Florida, Shawnee Tribe, Thlopthlocco Tribal Town, and United Keetoowah Band of Cherokee

90 91	Indians Tribes to enter into this Agreement as signatory parties to fulfill the requirements of Section 106; and
92	
93	WHEREAS, no Tribe(s) have agreed to enter into a separate Programmatic Agreement or other
94	agreement with FEMA; and
95	
96	WHEREAS, no Tribe(s) have declined to enter into this Agreement as a signatory party; and
97	
98	WHEREAS, Cherokee Nation of Oklahoma, Eastern Band of Cherokee Indians, Eastern
99	Shawnee Tribe of Oklahoma, Seminole Nation of Oklahoma, Seminole Tribe of Florida, Shawnee
100	Tribe, Thlopthlocco Tribal Town, and United Keetoowah Band of Cherokee Indians Tribes
101	Tribes(s) have not responded to FEMA's invitation to enter into this Agreement as a signatory
102	party; and
103	
104	WHEREAS, FEMA may invite additional Tribes that have sites of religious and cultural
105	significance to enter into the terms of this Agreement as invited signatories or concurring parties
106	in accordance with 36 CFR § 800.14(f), and nothing in this Agreement prevents a Tribe from
107	entering into a separate Programmatic Agreement or other agreement with FEMA for
108	administration of FEMA Programs; and
109	A TOTAL AND A SECULATION OF THE SECURATION OF THE SECULATION OF THE SECURATION OF TH
110	WHEREAS, the terms of this Agreement shall not apply to Undertakings on or affecting Tribal
11.1	lands without prior execution of the Agreement by the affected Tribe(s); and
112	
113	WHEREAS, for the review of specific Undertakings under this Agreement, FEMA may invite
114	other agencies, organizations, and individuals to participate as consulting parties; and
115	
116	NOW, THEREFORE, FEMA, the Grantee(s), SHPO, and participating Tribes (Signatories)
117	agree that FEMA Programs in the State of South Carolina and/or on Tribal lands shall be
118	administered in accordance with the following Stipulations to satisfy FEMA's Section 106 and
119	Section 110 responsibilities for all resulting Undertakings and effectively integrate historic
120	preservation compliance considerations into the delivery of FEMA assistance. FEMA will not
121	authorize implementation of an individual Undertaking until Section 106 review is completed
122	pursuant to this Agreement.
123	
124	STIPULATIONS
125	
126	To the extent of its legal authority, and in coordination with other Signatories, FEMA shall ensure
127	that the following measures are implemented:
128	I. GENERAL
129	
130	A. Applicability
131	

1. The execution of this Agreement supersedes the terms of the previously executed 132 Programmatic Agreement in the State of South Carolina dated May 12, 2004. 133 134 2. For FEMA Undertakings that also are within the jurisdiction of the Federal 135 Communications Commission (FCC) and within the scope of its Section 106 136 Programmatic Agreements for communication facilities, FEMA defers Section 106 137 review in accordance with the ACHP Program Comment of October 23, 2009. The 138 139 approval of funding for the FEMA Undertaking shall be conditioned upon the 140 compliance of the sub-grantee with FCC's applicable Section 106 review, including 141 any required consultation with Tribes. FEMA shall notify the SHPO/THPO when it applies the ACHP Program Comment to an Undertaking. FEMA remains responsible 142 143 for any FEMA Undertakings it determines are outside the jurisdiction of FCC. 144 145 3. In the event of a Stafford Act major disaster or emergency declaration (Declaration), State, Tribal and local governments may lack the capability to perform or to contract 146 for emergency work, and instead request that the work be accomplished by a Federal 147 agency. Through a mission assignment (MA), FEMA may direct appropriate Federal 148 agencies to perform the work. This Agreement shall apply to such Federal assistance 149 150 undertaken by or funded by FEMA pursuant to Titles IV and V of the Stafford Act and 151 44 CFR Part 206. 152 4. FEMA may utilize this Agreement to fulfill its Section 106 responsibilities and those 153 154 of other Federal agencies that designate FEMA as the lead Federal agency pursuant to 155 36 CFR § 800.2(a)(2) with appropriate notification to the other Signatories and the ACHP regarding Undertakings that fall within the scope of this Agreement. When 156 157 FEMA is not designated as the lead Federal agency, all Federal agencies, including FEMA, remain individually responsible for their compliance with Section 106. 158 159 160 5. If another Federal program or Federal agency has concluded Section 106 consultation 161 review and approved an Undertaking within the past five years, FEMA has no further requirement for Section 106 review regarding that Undertaking provided that FEMA: 162 a. adopts the findings and determinations of the previous agency; 163 b. confirms that the scope and effect [as defined by 36 CFR § 800.16(i)] of its 164 Undertaking are the same as that of the Undertaking reviewed by the previous 165 166 agency, and; 167 c. determines that the previous agency complied with Section 106 appropriately.

SC HP PA Executed

168

169 170

171

FEMA shall document these findings in its project file in order to confirm that the requirements of Section 106 have been satisfied. Should FEMA, in consultation with

SHPO and participating Tribes, determine that the previous Section 106 review was

insufficient or involved interagency disagreements about eligibility, effect, and/or

treatment measures, FEMA shall conduct additional Section 106 consultation in accordance with the terms of this Agreement.

 6. With the written concurrence of the Signatories, other Federal agencies providing financial assistance for the type of activities covered under the terms of this Agreement as outlined in Appendix A may satisfy their Section 106 responsibilities for such activities by accepting and complying in writing with the terms of this Agreement.

a. Other Federal Agencies may include States and units of local government who have assumed environmental responsibilities of the U.S. Department of Housing and Urban Development and, acting as the Responsible Entity pursuant to 24 CFR Part 58, are responsible for environmental review, decision-making and action.

b. In such situations, the other Federal Agency shall notify the Signatories in writing of its intent to use this Agreement to achieve compliance with its Section 106 requirements, and consult with the Signatories regarding its Section 106 compliance responsibilities. Resumes of staff who meet the Secretary of the Interior's (Secretary's) Professional Qualifications Standards (Professional Qualifications) set forth in the Federal Register at 48 Fed. Reg. 44716-01 (September 29, 1983), as amended, and will review Second Tier projects in accordance with Appendix B of this Agreement shall be provided to FEMA and the SHPO/THPO.

FEMA has determined that the following types of activities have limited or no
potential to affect historic properties and FEMA has no further Section 106
responsibilities with regards to them, pursuant to 36 CFR § 800.3(a)(1):

a. Pursuant to 44 CFR § 206.110(m), assistance to individuals and households provided under 44 CFR Part 206, Subpart D and Section 408 of the Stafford Act, including funding for owner occupied home repair and replacement, content replacement, personal property, transportation and healthcare expenses, is exempt from the provisions of Section 106. For ground disturbing activities, and construction related to 44 CFR §§ 206.117(b)(1)(ii) (temporary housing), 206.117(b)(3) (replacement housing), 206.117(b)(4) (permanent housing construction), 206.117(c)(1)(vi) (repair or replacement of privately owned access routes), and repair of multi-family housing units, FEMA shall conduct Section 106 review.

b. Administrative actions such as personnel actions, travel, procurement of services, supplies (including vehicles and equipment) for the support of day-to-day and emergency operational activities, and the temporary storage of goods provided storage occurs within existing facilities or on previously disturbed soils.

216 217		c. Granting of variances, and actions to enforce Federal, State, or local codes, standards or regulations.
218 219		d. Monitoring, data gathering, and reporting in support of emergency and disaster
220 221		planning, response and recovery, and hazard activities.
222 223		 Research and development of hazard warning systems, hazard mitigation plans, codes and standards, and education/public awareness programs.
224		
225 226		f. Assistance provided for planning, studies, design and engineering costs that involve no commitment of resources other than staffing and associated funding.
227		myorye no communent or resources ones than starring and associated randing.
228		g. Assistance provided for training, management and administration, exercises, and
229		mobile/portable equipment purchases; with the exception of potential ground-
230		disturbing activities and modification of existing structures.
231		disturbing activities and modification of existing structures.
232		h. Community Disaster Loans for funding to perform governmental functions for any
233		eligible jurisdiction in a designated disaster area that has suffered a substantial loss
234		of tax and other revenue.
235		of tax and other revenue.
236		i. Funding the administrative action of acquisition or lease of existing facilities
237		where planned uses conform to past use or local land use requirements.
238		where planned uses comorni to past use of local land use requirements.
239		j. Funding the administrative action of acquiring properties in acquisition projects,
240		including the real estate transaction.
241		1 - 1 - 1 - 1 - 1 - 1 - 1 - 1 - 1 - 1 -
242		k. Labor, equipment and materials used to provide security in the Declaration area,
243 244		including lease, rental, purchase or repair of equipment or vehicles and payment for staff and contract labor.
245		
246		I. Application of pesticides to reduce adverse public health effects, including aerial
247		and truck-mounted spraying.
248		
249		m. Unemployment assistance.
250		5A 28 28 38 32 32 38 38 38 38 38 38 38 38 38 38 38 38 38
251		n. Distribution of food coupons.
252		
253		o. Legal services.
254		
255		p. Crisis counseling.
256		
257	8.	Any FEMA Programs authorized by the United States Congress in the future may be
258		included in this Agreement in accordance with Stipulation IV.A, Amendments. Any
259		change in the FEMA name, Programs, or organizational structure shall not affect this
260		Agreement.

1. FEMA:

- a. FEMA shall use Federal, Tribal, State, subgrantee, or contractor staff whose qualifications meet the Secretary's Professional Qualifications in completing identification and evaluation of historic properties and in making determinations of effects. FEMA shall review any National Register eligibility determination and make its own findings of effect resulting from the performance of these activities prior to submitting such determinations to the SHPO and participating Tribes.
 - i. FEMA acknowledges that Tribes possess special expertise in assessing the National Register eligibility of properties with religious and cultural significance to them. Tribal organization leaders, and as appropriate, their representatives, shall decide who meets qualifications/standards as defined by their Tribes for review of Undertakings affecting properties with religious and cultural significance to them.
- b. FEMA alone shall conduct all Section 106 consultation with Tribes. In accordance with 36 CFR § 800.2(c)(4), FEMA may authorize the Grantee(s), or a subgrantee through the Grantee(s), to initiate the Section 106 process with the SHPO and other consulting parties, assist in identifying other consulting parties with a demonstrated interest in the Undertaking, and prepare any necessary analyses and documentation, but FEMA shall remain responsible for determinations of National Register eligibility and findings of effect recommended by the authorized party. FEMA shall follow the process set forth in Stipulation 1.B.1(a), FEMA Roles and Responsibilities, and notify the SHPO in writing when a Grantee or subgrantee has been authorized to initiate consultation on FEMA's behalf.
- c. Prior to authorizing the release of funds for individual Undertakings requiring grant conditions pursuant to this Agreement, FEMA shall inform the Grantee(s) of all stipulations and conditions and ensure that they are understood so they can be adequately conveyed to the subgrantee. FEMA shall work in partnership with the Grantee(s) to provide subgrantees with guidance on in-kind repair pursuant to The Secretary of the Interior's Standards for the Treatment of Historic Properties 1995 (Standards), 36 CFR Part 68, or the most updated version, and techniques to avoid or minimize adverse effects to historic properties.
- d. FEMA shall provide the other Signatories and the ACHP with an annual report for the previous calendar year by June 30th of each year that this Agreement is in effect. This annual report will summarize the actions taken to implement the terms of this Agreement, statistics on Undertakings reviewed, and recommend any actions or revisions to be considered, including updates to the appendices.

305	e.	FEMA shall confer annually and as necessary with the other Signatories within 30
306		days after issuance of the annual report, to review the report and/or discuss issues
307		and concerns in greater detail. This review shall occur in person or by telephone
308		as determined by FEMA.
309		And the second s
310	f.	FEMA shall notify the SHPO and affected Tribes, as soon as practicable,
311		following a Declaration to provide specific points of contact and other pertinent
312		information about the Declaration.
313		
314	g.	FEMA may convene an initial scoping meeting with the Signatories and other
315		interested parties as soon as practicable after each Declaration to address
316		Declaration-specific issues and procedures.
317		
318	h.	FEMA shall ensure that all documentation resulting from Undertakings reviewed
319		pursuant to this Agreement is consistent with applicable SHPO and Tribal
320		guidelines and the confidentiality provisions of 16 U.S.C. § 470w-3 and 36 CFR §
321		800.11(c).
322	2. SH	PO
323	2. 01.	. 0.
324		SHPO shall review FEMA's determination of the Areas of Potential Effects
325	a.	
		(APE), National Register eligibility determinations, and FEMA's effect findings
326 327		and respond within timeframes required by this Agreement.
328	L	Upon request, the SHPO shall provide FEMA and/or its designee(s) with available
329	о.	information about historic properties (such as access to online systems or site files,
330		GIS data, survey information, geographic areas of concern). Such data sharing
331		may be memorialized in an agreement. Only Qualified FEMA staff and/or
332		designee(s) shall be afforded access to protected historic property information.
333		designee(s) shall be afforded access to protected historic property information.
334		The SHPO shall identify staff or consultants to assist FEMA staff with their
335	C.	Section 106 responsibilities, and identify, in coordination with FEMA, those
336		activities within the Section 106 review process that SHPO may perform for
337		specific Undertakings as agreed in writing with FEMA.
338		specific Ordertakings as agreed in writing with FEMA.
339	d	As requested, SHPO staff shall be reasonably available as a resource and for
	a.	
340		consultation through site visits, written requests, telephone conversations or
341		electronic media. In those instances where consultation with SHPO has occurred,
342		FEMA shall provide a written summary via e-mail or regular mail to SHPO,
343		including any decisions that were reached.
344	2	The GUIDO and the state of the
345	e.	The SHPO may delegate some or all of its responsibilities under this Agreement to
346		one or more Liaisons to serve as a dedicated point of contact for consultation with
347		FEMA. The SHPO shall confer with FEMA about the selection of any Liaisons,

347	
350	
351	
352	
353	
354	
355	
356	
330	
357	
358 359	
359	
360	
361	
362	
363	
364	
365	
366	
367	
368	
369	
370	
371	
372	
373	
374	
375	
376	
377	
378	
379	
200	
380	
381	
382	
383	
384	
385	
207	
386 387	

348

the scope of responsibilities delegated and related implementing procedures. SHPO shall formally document these decisions for concurrence by FEMA. Liaisons are not required to be members of the SHPO staff.

- f. The SHPO shall participate in an initial scoping meeting for a Declaration.
- g. The SHPO may assist local jurisdictions and/or the Grantee(s) in the State of South Carolina with advance planning efforts to consider historic properties in the context of homeland security considerations, including disaster preparedness, response, recovery, and mitigation programs for which FEMA funding may be requested.
- h. The SHPO shall coordinate with FEMA, to identify consulting parties, including any communities, organizations, or individuals that may have an interest in a specific Undertaking and its effects on historic properties.
- The SHPO shall participate in annual reviews convened by FEMA to review the effectiveness of this Agreement in accordance with Stipulation I.B.1(e).

3. Grantee(s):

- a. The Grantee(s) shall ensure that their subgrantees understand and acknowledge conditions and potential requirements that may be placed upon Undertakings as a result of Section 106 consultation and the provisions of this Agreement.
- b. The Grantee(s) shall participate in an initial scoping meeting for a Declaration.
- c. The Grantee(s) shall ensure that their subgrantees understand that failure to comply with any project-specific conditions that have been placed on their grants could jeopardize FEMA funding.
- d. The Grantee(s) shall notify FEMA as soon as possible of any proposed change to the approved scope of work. The Grantee(s) shall direct their subgrantee not to implement the changes to the proposed scope of work until any additional review required by this Agreement is complete.
- e. The Grantee(s) shall ensure that its subgrantees are made aware that in the event of an unexpected discovery involving an Undertaking that has affected a previously unidentified historic property or human remains, or affected a known historic property in an unanticipated manner, the subgrantee will comply with Stipulation III.B, Unexpected Discoveries, Previously Unidentified Properties, or Unexpected Effects.

SC HP PA Executed

388

390 391 392 393	f. The Grantee(s) shall ensure that in its subgrant agreements, any scope of work involving ground disturbance, and resultant contracts to execute said work, provide for the protection of and notification protocols for unexpected discoveries or unexpected effects to historic properties and human remains.
394	and indicated the state of the
395	g. If a Signatory Tribe assumes the role of Grantee for projects on Tribal lands, the
396	Tribe shall assume the same responsibilities as outlined in Stipulation I.B.3 of this
397	Agreement, Roles and Responsibilities of the Signatories.
398	C. Tribal Organization Consultation
399	A. Market Screen and Control of the
400	1. For FEMA Undertakings on Tribal lands or affecting properties of religious and
401	cultural significance, and where no tribe-specific consultation agreements or protocols
402	are in place, FEMA shall consult with affected Tribes in accordance with 36 CFR Part
403	800. In determining who the affected Tribes may be, FEMA will first establish that it
404	is a type of Undertaking with potential to affect historic properties with religious and
405	cultural significance and may consult with the SHPO, Tribe(s), any State Tribal
406	Agency, and access the National Park Service (NPS) Native American Consultation
407	Database or other tools to identify geographic tribal interests. Appendix D lists
408	individual Tribe's areas of interest, project-type interest, and preferred method of
409	communication.
410	communication.
411	2. To the extent permitted by Section 304 of the NHPA, Section 9(a) of the
412	Archeological Resources Protection Act (ARPA) (16 U.S.C. §470aa – 470mm), and
413	any other applicable laws, FEMA shall ensure it withholds information protected by
414	such laws from public disclosure.
415	such laws from public disclosure.
416	3. FEMA shall invite affected Tribes to participate in the initial scoping meeting within
417	their geographic area of interest for each Declaration.
418	D. Public Participation
419	
420	1. FEMA recognizes that the views of the public are essential to informed decision
421	making throughout the Section 106 consultation process. FEMA shall notify the public
422	of proposed Undertakings in a manner that reflects the nature, complexity, significance
423	of historic properties likely affected by the Undertaking, the likely public interest
424	given FEMA's specific involvement, and any confidentiality concerns of Tribes,
425	private individuals and businesses.
426	
427	2. FEMA may consult with the Grantee(s), subgrantee, SHPO, participating Tribes, and
428	other consulting parties to determine if there are individuals or organizations with a
429	demonstrated interest in historic properties that should be included as a consulting

430 431 party for the Undertaking in accordance with 36 CFR § 800.2(c)(5). If such parties are

identified or identify themselves to FEMA, FEMA shall provide them with

- information regarding the Undertaking and its effects on historic properties, consistent with the confidentiality provisions of 36 CFR § 800.11(c).
 - In accordance with the outreach strategy developed for an Undertaking in consultation
 with the SHPO and participating Tribes, for involving the public, FEMA shall identify
 the appropriate stages for seeking public input during the Section 106 consultation
 process. FEMA shall consider all views provided by the public regarding an
 Undertaking.
 - 4. FEMA may also provide public notices and the opportunity for public comment or participation in an Undertaking through the public participation process of the National Environmental Policy Act (NEPA) and its implementing regulations set out at 44 CFR Part 10, and/or Executive Orders 11988 and 11990 relating to floodplains and wetlands as set out in 44 CFR Part 9, and Executive Order 12898, Environmental Justice, provided such notices specifically reference Section 106 as a basis for public involvement.
 - 5. Should a member of the public object in writing to implementation of the Agreement's terms, FEMA will notify the other Signatories in writing and take the objection into consideration. FEMA shall consult with the objecting party and, if that party so requests, the other Signatories, for not more than 30 days. In reaching its decision regarding the objection, FEMA shall take into consideration all comments from these parties. Within 15 days after closure of this consultation period, FEMA shall provide the other parties with its final decision in writing.

E. Timeframes and Communications

- All time designations shall be in calendar days unless otherwise stipulated. If any Signatory does not object to FEMA's finding or determination related to an Undertaking within an agreed upon timeframe, FEMA may proceed to the next step in the consultation process as described in Stipulation II, Project Review.
- 2. Due to the varied nature of Undertakings, the individual response times to FEMA's requests for comment/concurrence will vary. These response times are contingent upon FEMA ensuring that its findings and determinations are made by Qualified staff and supported by documentation as required by 36 CFR § 800.11(d) and 36 CFR § 800.11(e), and consistent with FEMA guidance.
 - a. For Emergency Undertakings as outlined in Stipulation II.B, Expedited Review of Emergency Undertakings, the SHPO and participating Tribes shall respond to any FEMA request for comments within three (3) business days after receipt, unless FEMA determines the nature of the emergency action warrants a shorter time period.

SC HP PA Executed

4/3		b. For Ordertakings associated with the individual Assistance (IA) and rubble
474		Assistance (PA) programs, the response time for each request for concurrence shall
475		be a maximum of fifteen (15) days after receipt, or in accordance with temporary
476		timelines established by FEMA and agreed upon by SHPO and participating Tribes
477		on a Declaration by Declaration basis.
478		
479		c. For the Hazard Mitigation Grant Program (HMGP) and all non-disaster programs,
480		the response time for each request for concurrence shall be a maximum of thirty
481		(30) days after receipt.
482		(55) 23)2 3131 3351)41
483	3	The consulting parties may send and accept official notices, comments, requests for
484	٥,	further information and documentation, and other communications required by this
485		Agreement by e-mail.
486		Agreement by C-main
487		a. FEMA will use a "read receipt" to ensure the email was received by intended
488		party.
489		party.
490		b. FEMA will note the consultation timeline in the subject line of the letter and
491		header of the email to ensure consulting parties are aware of the project's
492		associated timeline.
493		associated timerine.
493		
494	II. PROJ	ECT REVIEW
495	A. Pro	ogrammatic Allowances
496		The state of the s
497	1	If FEMA determines an Undertaking conforms to one or more allowances in Appendix
498		B of this Agreement, FEMA shall complete the Section 106 review process by
499		documenting this determination in the project file, without SHPO review or
500		notification.
501		notification.
502	2	If the Undertaking involves a National Historic Landmark (NHL), FEMA shall notify
503	2.	the SHPO, participating Tribes, and the NPS NHL Program Manager of the Southeast
504		NPS Regional Office that the Undertaking conforms to one or more allowances.
505		FEMA shall provide information about the proposed scope of work for the
506		Undertaking and the allowance(s) enabling FEMA's determination.
507		Ondertaking and the anowance(s) chaoting t Eight 3 determination.
508	3	If FEMA determines any portion of an Undertaking's scope of work does not conform
509	٥.	to one or more allowances listed in Appendix B, FEMA shall conduct expedited or
510		standard Section 106 review, as appropriate, for the entire Undertaking in accordance
511		with Stipulation II.B, Expedited Review for Emergency Undertakings, or Stipulation
512		II.C, Standard Project Review.
513		ii.e, standard Froject Review.
	A	Allowances may be revised and new allowances may be added to this Agreement in
514	4.	Allowances may be revised and new allowances may be added to this Agreement in
515		accordance with Stipulation IV.A.3, Amendments.

516	В.	Expedited Review for Emergency Undertakings
517	Ì,	Determine Expedited Review
518		a. As part of the Declaration process, FEMA shall define the time interval during
519		which the disaster causing incident occurs (the incident period, as defined in 44
520		CFR § 206.32(f)). FEMA may approve direct Federal assistance and/or funding
521		for emergency work (as defined in 44 CFR § 206.201(b)) that occurs during the
522		incident period, including work already completed, in response to an immediate
523		threat to human health and safety or property. Pursuant to 36 CFR § 800.12(d),
524		FEMA may conduct expedited review of emergency Undertakings for 30 days
525		from the beginning of the incident period.
526		b. Should FEMA determine that it is necessary to extend the expedited review period
527		for emergency Undertakings beyond the initial 30 days, FEMA shall, in 30-day
528		increments, as needed, request extension from the ACHP and notify in writing
529		SHPO and participating Tribes.
530	2.	Conduct Expedited Reviews
531		a. If the emergency Undertaking is an immediate rescue and salvage operation
532		conducted in response to an event to preserve life and property, FEMA has no
533		Section 106 consultation responsibilities in accordance with 36 CFR § 800.12(d);
534		or
535		
536		b. If the emergency Undertaking meets one or more of the Allowances in Appendix B
537		of this Agreement, FEMA shall complete the Section 106 review process pursuant
538		to Stipulation II.A.1, Programmatic Allowances.
539		to the Language and an Additional States and
540		c. If FEMA determines that the emergency Undertaking would adversely affect a
541		historic property during this expedited review period:
542		
543		i. To the extent practicable, FEMA will propose treatment measures that would
544		address adverse effects during implementation, and request the comments of
545		the SHPO and participating Tribes within 3 days of receipt of this information
546		unless FEMA determines the nature of the emergency warrants a shorter time
547		period.
548		
549		ii. FEMA may provide this information through written requests, telephone
550		conversations, meetings, or electronic media. In all cases, FEMA shall clarify
551		that an "expedited review" is being requested for the Undertaking.
552		
553		iii. FEMA shall take into account any timely comments provided by SHPO and/or
554		participating Tribes in making a decision on how to proceed.

- iv. Should the SHPO and/or participating Tribes not comment within 3 days, FEMA shall complete Section 106 consultation for the Undertaking based on the available information.
- FEMA shall notify the SHPO and participating Tribes of the final decision, indicating how any comments received were considered in reaching that decision.
- C. Standard Project Review: For Undertakings not exempt from further Section 106 review, FEMA shall ensure that the following standard project review steps are implemented. In the interest of streamlining, FEMA may combine some or all of these steps during consultation in accordance with 36 CFR § 800.3(g).
 - 1. Consulting Parties: FEMA shall consider all written requests of individuals and organizations to participate as consulting parties, and consult with the SHPO and participating Tribes to identify any other parties that meet the criteria to be consulting parties and invite them to participate in the Section 106 process. FEMA may invite others to participate as consulting parties as the Section 106 consultation proceeds. FEMA shall invite any individual or organization that will assume a specific role or responsibility outlined in an MOA or Programmatic Agreement to participate as an invited signatory to the agreement.

2. Area of Potential Effects:

- a. For standing structures not adjacent to or located within the boundaries of a National Register listed or eligible district, Qualified staff may define the APE as the individual structure when the proposed Undertaking is limited to its repair or rehabilitation (as defined in 36 CFR § 68.3(b)).
- b. For all other Undertakings, Qualified staff shall determine the APE in consultation with the SHPO and participating Tribes. FEMA may consider information provided by other parties, such as local governments and the public, when establishing the APE.
- Identification and Evaluation: Qualified staff shall determine, in consultation with the SHPO and participating Tribes if the APE contains historic properties, including properties of religious and cultural significance. This may include the review of documentation provided by the Grantee(s) or subgrantee in coordination with the SHPO.
 - a. <u>Level of Effort:</u> FEMA shall make a reasonable and good faith effort to identify historic properties in accordance with 36 CFR § 800.4(b)(1)._FEMA may consult with the SHPO to determine the level of effort and methodology necessary to identify and evaluate a variety of historic property types. For properties of religious and cultural significance to affected Tribe(s), FEMA shall consult with

SC HP PA Executed

603
604
605
606
607
608
609
610
610
612
613
614
614 615 616
616
617
618 619
619
620
621
622 623
623
624
625
626 627
627
628
629
630 631
631
632
633
634 635
635
636
637
638
639
640
641
642
643
644
645

601

602

the affected Tribe(s) to determine geographical areas containing them that may be affected by an Undertaking and determine the necessary level of effort to identify and evaluate or avoid any such historic properties.

- b. <u>National Historic Landmarks</u>: When FEMA identifies an Undertaking with the potential to affect an NHL, FEMA shall contact the NPS NHL Program Manager of the appropriate NPS Regional Office in addition to the SHPO, participating Tribes, and other consulting parties. The purpose of this notification is to ensure early coordination for the Undertaking which FEMA later may determine adversely affects the NHL as outlined in Stipulation II.C.8.
- c. <u>Determinations of Eligibility:</u> FEMA shall review or determine National Register eligibility based on identification and evaluation efforts, and consult with SHPO, participating Tribes, and other consulting parties regarding these determinations. Should the SHPO, participating Tribes, or another consulting party disagree with the determination of eligibility, FEMA shall either:
 - i. Elect to consult further with the objecting party until the objection is resolved;
 - ii. Treat the property as eligible for the National Register; or
 - iii. Obtain a determination of eligibility from the Keeper of the National Register in accordance with 36 CFR § 63.2(d)-(e) and 36 CFR § 800.4(c)(2).
- Findings of No Historic Properties Affected: FEMA shall make a finding of "no historic properties affected" under the following circumstances:
 - a. If no historic properties are present in the APE;
 - The Undertaking is designed to avoid effects to historic properties, including National Register listed or eligible properties of religious or cultural significance to participating Tribes; or
 - c. The Undertaking does not affect the character defining features of a historic property.
 - d. FEMA shall notify the SHPO, participating Tribes and any other consulting parties of this finding and provide supporting documentation in accordance with 36 CFR § 800.11(d). Unless the SHPO or participating Tribes object to the finding within the applicable timeframe outlined in Stipulation I.E, Timeframes and Communications, the Section 106 review of the Undertaking will have concluded.
 - e. If the SHPO or participating Tribes object to a finding of "no historic properties affected," FEMA shall consult with the objecting party to resolve the disagreement.

646
647
648
649
650
651
652
653
654
655
656
657
658
659
660
661
662
663
664
665
666
667
668
669
670
671
672
672 673
674
675
676
677
678
679
680
681
682
683
684
685
686
687

- If the objection is resolved, FEMA either may proceed with the Undertaking in accordance with the resolution or reconsider effects on the historic property by applying the criteria of adverse effect pursuant to Stipulation II.C.5, Application of the Criteria of Adverse Effect, below.
- ii. If FEMA is unable to resolve the disagreement, it will forward the finding and supporting documentation to the ACHP and request that the ACHP review FEMA's finding in accordance with 36 CFR § 800.4(d)(1)(iv)(A) through 36 CFR § 800.4(d)(1)(iv)(C). FEMA shall consider the ACHP's recommendation in making its final determination. If FEMA's final determination is to reaffirm its "no historic properties affected" finding, the Section 106 review of the Undertaking will have concluded. Otherwise, FEMA will proceed to Stipulation II.C.5., below.
- 5. Application of the Criteria of Adverse Effect: If FEMA finds an Undertaking may affect historic properties in the APE, including those of religious or cultural significance to affected Tribe(s), FEMA shall apply the criteria of adverse effect to historic properties within the APE(s), taking into account the views of the consulting parties and the public concerning effects in accordance with 36 CFR § 800.5(a).
 - a. If FEMA determines that an Undertaking does not meet the adverse effect criteria, FEMA shall propose a finding of "no adverse effect" in accordance with 36 CFR § 800.5(b).
 - FEMA shall notify the SHPO, participating Tribes, and all other consulting parties of its finding and provide supporting documentation pursuant to 36 CFR §800.11(e).
 - ii. Unless a consulting party objects within the applicable timeframe outlined in Stipulation I.E, Timeframes and Communications, FEMA will proceed with its "no adverse effect" determination and conclude the Section 106 review.
 - iii. If a consulting party objects to a finding of "no adverse effect," FEMA will consult with the objecting party to resolve the disagreement.
 - 1) If the objection is resolved, FEMA shall proceed with the Undertaking in accordance with the resolution, or;
 - 2) If the objection cannot be resolved, FEMA shall request that the ACHP review the findings in accordance with 36 CFR § 800.5(c)(3)(i)-(ii) and submit the required supporting documentation. FEMA shall consider the ACHP's comments in making its final determination.

- b. If FEMA finds the Undertaking may adversely affect historic properties, FEMA shall request through the Grantee(s) that the subgrantee revise the scope of work to substantially conform to the Standards for standing structures, or avoid or minimize adverse effects for National Register listed or eligible archaeological properties.
 - i. If the subgrantee modifies the scope of work to avoid the adverse effect, FEMA shall notify the SHPO, participating Tribes, and all other consulting parties, and provide supporting documentation. Unless a consulting party makes a timely objection in accordance with the applicable timeframe outlined in Stipulation I.E, Timeframes and Communications, FEMA shall proceed with its "no adverse effect" determination, including any conditions, and conclude the Section 106 review.
 - If an Undertaking is not modified to avoid the adverse (effects), FEMA shall initiate consultation to resolve the adverse effect(s) in accordance with Stipulation II.C.6, Resolution of Adverse Effects.
- 6. Resolution of Adverse Effects: If FEMA determines that an Undertaking may adversely affect a historic property, it shall resolve the effects of the Undertaking in consultation with the SHPO, Grantee(s), subgrantee, participating Tribes, the ACHP, if participating, and other consulting parties, by one of the following methods depending upon the severity of the adverse effect(s) as well as determination of the historic property's significance on a local, state or national level. When FEMA determines an Undertaking will adversely affect an NHL, FEMA shall notify and invite the Secretary and ACHP to participate in consultation in accordance with 36 CFR § 800.10. When the ACHP participates in consultation related to an NHL, the ACHP shall report the outcome of the consultation to the Secretary and the FEMA Administrator.
 - a. Abbreviated Consultation Process: After taking into consideration the significance of the historic properties affected, the severity of the adverse effect(s) and avoidance or minimization of the adverse effect(s), FEMA may propose in writing to the consulting parties to resolve the adverse effects of the Undertaking through the application of one or more Treatment Measures outlined in Appendix C as negotiated with the SHPO, participating Tribes, and other consulting parties. The use of these Treatment Measures shall not require the execution of a Memorandum of Agreement (MOA) or Programmatic Agreement.
 - i. In consultation with the SHPO, participating Tribe(s), and other consulting parties, FEMA shall propose in writing the implementation of a specific Treatment Measure, or combination of Treatment Measures, with the intent of expediting the resolution of adverse effects, and provide documentation as required by 36 CFR § 800.11(e) and subject to the confidentiality provisions of 36 CFR § 800.11(c)). Unless a consulting party or the ACHP objects within 15 days of receipt of FEMA's proposal, FEMA shall proceed with the

- implementation of the Treatment Measure(s) and will conclude the Section 106 review.
- ii. If any of the consulting parties or the ACHP objects within the 15 day review and comment period to the resolution of adverse effects through the application of the Abbreviated Consultation Process, FEMA shall resolve the adverse effect(s) using procedures outlined below in Stipulation II.C.6(b), MOA or Stipulation II.C.6.(c), Programmatic Agreement.
- iii. Because funding and implementation details of Treatment Measures for specific Undertakings may vary by program, FEMA shall provide written notice to the consulting parties within sixty (60) days of the completion of the Treatment Measure(s). This written notice will serve as confirmation that the Treatment Measure(s) for a specific Undertaking have been implemented. FEMA also shall include information pertaining to the completion of Treatment Measures in the annual report pursuant to Stipulation I.B.1(d), FEMA Roles and Responsibilities.
- b. Memorandum of Agreement: FEMA shall provide the ACHP with an adverse effect notice in accordance with 36 CFR § 800.6(a)(1) if it has not already provided such under the Abbreviated Consultation Process of this Agreement, if a consulting party or the ACHP objects in accordance with Stipulation II.C.6(a)(ii), or if FEMA, in consultation with the SHPO, participating Tribe(s), and other consulting parties, has determined that an MOA would be more appropriate to resolve the adverse effect(s). In consultation with the SHPO, participating Tribe(s), and other consulting parties, including the ACHP (if participating), FEMA shall develop an MOA, in accordance with 36 CFR § 800.6(c) to agree upon treatment measures to avoid, minimize, and/or mitigate adverse effects on historic properties. The MOA may also include treatment measures that serve an equal or greater public benefit in promoting the preservation of historic properties in lieu of more traditional treatment measures.
- c. Programmatic Agreement: Should the execution of an MOA be inappropriate given the similar nature of effects on historic properties, the inability to determine effects prior to approval of an Undertaking, or where other circumstances warrant, FEMA, shall consult with the SHPO, participating Tribes, the ACHP, if participating, and any other consulting parties to develop a Programmatic Agreement in accordance with 36 CFR § 800.14(b) and identify programmatic conditions or treatment measures to govern the resolution of potential or anticipated adverse effects from certain complex project situations for an Undertaking or for multiple but similar Undertakings by a single subgrantee.
- Objections: Should any signatory or consulting party object within the timeframes established by this Agreement to any plans, specifications, or actions taken pursuant to resolving an adverse effect, FEMA shall consult further with the objecting party to

seek resolution. If FEMA determines the objection cannot be resolved, FEMA shall
 address the objection in accordance with Stipulation IV.B, Dispute Resolution.

III. OTHER CONSIDERATIONS

- A. Changes to an Approved Scope of Work: The Grantee(s) shall notify FEMA and shall require a subgrantee to notify it immediately when a subgrantee proposes changes to an approved scope of work for an Undertaking.
 - If FEMA determines the change meets a Programmatic Allowance or has no effect on the property, FEMA shall approve the change.
 - If the change can be modified to meet a Programmatic Allowance, or conform to any applicable Standards, FEMA shall conclude its Section 106 review responsibilities.
 - If FEMA determines that the change does not meet an Allowance, FEMA shall initiate consultation pursuant to Stipulation II.C, Standard Project Review.
- B. Unexpected Discoveries, Previously Unidentified Properties, or Unexpected Effects:
 - Upon notification by a subgrantee of an unexpected discovery, or if it appears that a
 Undertaking has affected a previously unidentified property or affected a known
 historic property in an unanticipated manner, in accordance with Stipulation I.B.3(e),
 Grantee(s) Roles and Responsibilities, the Grantee(s) shall immediately notify FEMA
 and require the subgrantee to:
 - a. Immediately stop construction activities in the vicinity of the discovery.
 - b. Take all reasonable measures to avoid or minimize harm to the property until FEMA has completed consultation with the SHPO, participating Tribes, and any other consulting parties. Upon notification by the Grantee of a discovery, FEMA shall immediately notify the SHPO, participating Tribes, and other consulting parties that may have an interest in the discovery, previously unidentified property or unexpected effects, and consult to evaluate the discovery for National Register eligibility and/or the effects of the undertaking on historic properties.
 - c. If human remains are discovered, notify the local law enforcement office and coroner/medical examiner in accordance with applicable State statutes, and protect the remains from any harm. Discoveries of human remains on Federal or Tribal lands shall be subject to the Native American Graves Protection and Repatriation Act (NAGPRA) (25 U.S.C. §3001-3013, 18 U.S.C. § 1170) and ARPA, as applicable.
 - d. Assist FEMA in completing the following actions, as required:

822	
823	
824	
825	
826	
827	

i. FEMA shall consult with the SHPO, participating Tribes, and other consulting parties in accordance with the consultation process outlined in Stipulation II, Project Review, to develop a mutually agreeable action plan with timeframes to identify the discovery or previously unidentified property, take into account the effects of the Undertaking, resolve adverse effects if necessary, and ensure compliance with applicable Federal, State, and local statutes.

ii. FEMA shall coordinate with the Grantee(s) and the subgrantee regarding any needed modification to the scope of work for the Undertaking necessary to implement recommendations of the consultation and facilitate proceeding with the Undertaking.

iii. In cases where discovered human remains are determined to be American Indian, FEMA shall consult with the appropriate Tribal representatives and SHPO. In addition, FEMA shall follow the guidelines outlined in the ACHP's Policy Statement Regarding the Treatment of Burial Sites, Human Remains, and Funerary Objects (2007) and any state-specific policies that may be in force.

C. Curation

1. In cases where archaeological survey and testing are conducted on private land, any recovered collections remain the property of the land owner. In such instances, FEMA and the Grantee(s), in coordination with the SHPO and affected Tribes, shall encourage land owners to donate the collection(s) to an appropriate public or Tribal entity. In cases where the property owner wishes to transfer ownership of the collection(s) to a public or Tribal entity, and in the case of artifacts recovered from public lands, FEMA and the Grantee(s) shall ensure that recovered artifacts and related documentation are curated in a suitable repository as agreed to by FEMA, SHPO, and affected Tribes, and following South Carolina Standards and Guidelines for Archaeological Investigations or Tribal guidelines.

- 2. When an Undertaking will adversely affect a National Register listed or eligible archaeological site, FEMA may treat the adverse effect by providing for the recovery of significant information through archaeological data recovery. FEMA shall consult with the SHPO, participating Tribes, and other consulting parties to prepare a research design (data recovery plan), including a specific plan for curation. This plan will incorporate any relevant curation provisions contained in the South Carolina Standards and Guidelines for Archaeological Investigations, ACHP's "Recommended Approach for Consultation on Recovery of Significant Information from Archaeological Sites" published in the Federal Register (64 Federal Register 27085-27087 (May 18, 1999)), or other provisions agreed to by the consulting parties. No excavation should be initiated before FEMA acceptance and approval of the curation plan.
 - a. As stipulated in the curation plan, artifacts, as well as field and laboratory records sufficient to document the collection, shall be curated at a facility, preferably instate, that meets the standards of, and in accordance with the provisions of 36 CFR Part 79, "Curation of Federally Owned and Administered Archaeological Collections," and South Carolina Standards and Guidelines for Archaeological Investigations or Tribal requirements.
- D. Review of Undertakings Initiated Before Initiation or Completion of Section 106 Review
 - In accordance with Section 110(k) of the NHPA, FEMA shall not grant assistance to a subgrantee who, with intent to avoid the requirements of this Agreement or Section 106 of the NHPA, has intentionally significantly and adversely affected a historic property to which the assistance would relate, or having legal power to prevent it, allowed an adverse effect to occur. However, if after consultation with the SHPO, appropriate Tribes, and ACHP, FEMA determines that extraordinary circumstances justify granting assistance despite the adverse effect created or permitted by the subgrantee, FEMA shall complete consultation for the Undertaking pursuant to the terms of this Agreement.
 - 2. FEMA shall specifically advise the Grantee(s) and shall require that the Grantee(s) advise its subgrantees in writing that they may jeopardize Federal funding if work is performed without all required local, State, and Federal licenses, permits, and/or approvals, including the completion of the Section 106 process. FEMA also shall document this requirement in its Record of Environmental Consideration, as applicable, as well as all project approval documents specifying the project scope and limits, and containing all conditions and caveats.
 - In circumstances where FEMA determines a subgrantee has initiated an Undertaking without willful intent to avoid the requirements of this Agreement or Section 106 of NHPA, FEMA shall proceed as follows:

895	a. Determine if the Undertaking is of a type for which FEMA has no further Section
896	106 responsibilities, namely:
897	
898	i. An Undertaking listed in Stipulation I.A.8; or
899	ii. An immediate rescue and salvage operation in accordance with 36 CFR §
900 901	
902	800.12(d); or
903	iii. A Programmatic Allowance as described under Stipulation II.A.
904	in. A Frogrammatic Anowance as described under Supulation II.A.
905	b. In any such cases listed in Stipulation III.D.3.a., above, FEMA shall document this
906	determination in the project files, and consider the Undertaking Section 106
907	compliant.
908	
909	c. If FEMA determines the Undertaking would have required Section 106 review,
910	FEMA shall coordinate with the SHPO and appropriate Tribes to determine it
911	consultation is feasible.
912	i. If after coordination with the SHPO and appropriate Tribes, FEMA determines
913	that consultation is feasible, FEMA shall review the Undertaking in accordance
914	with Stipulation II.C, Standard Project Review.
915	ii. If after coordination with the SHPO and appropriate Tribes, FEMA determines
916	that review is infeasible, FEMA shall document the outcome to the Section 106
917	review process, and the applicable FEMA program shall take the outcome into
918	account before making a decision whether to fund the Undertaking. FEMA
919	shall provide written notification of its funding decision to the SHPO
920	appropriate Tribes, and the ACHP.
921	
922	4. FEMA shall ensure that all Undertakings considered for after the fact review in
923	accordance with this stipulation are included in the annual report.
924	
925	IV. IMPLEMENTATION OF AGREEMENT
926	Y And Company
927	A. Amendments
928	1. If any Cinatan datanging that an amandment to the towns of this Assessment must be
929 930	 If any Signatory determines that an amendment to the terms of this Agreement must be made, the Signatories shall consult for no more than 30 days to seek amendment of the
931	Agreement.
932	Agreement.
933	2. An amendment to this Agreement, exclusive of the appendices, shall be effective only
934	when it has been signed by all the Signatories. An amendment shall be effective for
935	Undertakings occurring on or affecting historic properties on Tribal lands only when
936	the Tribe has signed the Agreement and its amendment.
937	
-	

- Appendix A (FEMA Programs), Appendix B (Programmatic Allowances), Appendix C (Treatment Measures), and Appendix D (Tribal Areas of Interest) may be amended at the request of FEMA or another Signatory in the following manner:
 - a. FEMA, on its own behalf or on behalf of another Signatory, shall notify the Signatories of the intent to modify the current Appendix or Appendices and shall provide a draft of the updated Appendix or Appendices to all Signatory parties.
 - b. If no other Signatory objects in writing within 30 days of receipt of FEMA's proposed modification, FEMA shall date and sign the amended Appendix and provide a copy of the amended Appendix to the other Signatories. Such an amendment shall go into effect on the date FEMA transmits the amendment to the other Signatories.

B. Dispute Resolution

- Should any Signatory object in writing to the terms of this Agreement, FEMA shall
 consult with the objecting party for not more than 30 days to resolve the objection.
- If the objection is resolved within 30 days, FEMA shall proceed in accordance with the resolution.
- If FEMA determines within 30 days that the objection cannot be resolved, FEMA shall forward to ACHP all documentation relevant to the objection, including FEMA's proposed resolution. Within 30 days of receipt, ACHP will:
 - a. Concur in FEMA's proposed resolution; or
 - Provide FEMA with recommendations, which FEMA shall take into account in reaching a final decision regarding the objection; or
 - c. Notify FEMA that the objection will be referred for comment in accordance with 36 CFR § 800.7(a)(4), and proceed to do so.
- 4. FEMA shall take into account any ACHP recommendations or comments, and any comments from the other Signatories, in reaching a final decision regarding the objection. FEMA shall provide in writing to the ACHP and Signatories a summary of its final decision before authorizing any disputed action to proceed. The Signatories shall continue to implement all other terms of this Agreement that are not subject to objection.
- Should ACHP not respond within 30 days, FEMA may assume ACHP has no comment and proceed with its proposed resolution to the objection after providing the ACHP and Signatories a written summary of its final decision.

SC HP PA Executed

C. Severability and Termination

 In the event any provision of this Agreement is deemed by a Federal court to be contrary to, or in violation of, any applicable existing law or regulation of the United States of America, only the conflicting provision(s) shall be deemed null and void, and the remaining provisions of the Agreement shall remain in effect.

2. FEMA, the SHPO, ACHP, or Grantee(s) may terminate this Agreement by providing 30 days written notice to the other Signatories, provided that the Signatories consult during this period to seek amendments or other actions that would prevent termination. If this Agreement is terminated, FEMA shall comply with Section 106 through other applicable means pursuant to 36 CFR Part 800. Upon such determination, FEMA shall provide all other Signatories and the ACHP with written notice of the termination of this Agreement.

3. A participating Tribe may notify the other Signatories that it is fully withdrawing from participation in the Agreement. Following such a withdrawal, FEMA shall review undertakings that may affect historic properties of religious and cultural significance to the Tribe, and Undertakings that occur on the Tribal lands of the relevant Tribe, in accordance with 36 CFR § 800.3 through 800.7, 36 CFR § 800.8(c), or an applicable alternative under 36 CFR § 800.14. Withdrawal from this Agreement by a Tribe does not terminate the Agreement. At any time that this Agreement remains in effect, a Tribe that has withdrawn from the Agreement may notify FEMA, the Grantee(s), and SHPO in writing that it has rescinded its notice withdrawing from participation in the Agreement.

4. This Agreement may be terminated by the implementation of a subsequent Agreement, pursuant to 36 CFR § 800.14(b), that explicitly terminates or supersedes this Agreement, or by FEMA's implementation of Alternate Procedures, pursuant to 36 CFR § 800.14(a).

D. Duration and Extension

This Agreement shall remain in effect from the date of execution for a period not to
exceed 7 years unless otherwise extended pursuant to Stipulation IV.D.2 below or
terminated pursuant to Stipulation IV.C.2 or IV.C.4, Severability and Termination.
The Agreement shall remain in effect for Declarations made prior to expiration of the
Agreement in order to minimize delays in delivery of FEMA assistance.

The Signatories may collectively agree to extend this Agreement to cover additional calendar years, or portions thereof, through an amendment per Stipulation IV.A., provided that the original Agreement has not expired.

E. Execution and Implementation

SC HP PA

1023	1.	This Agreement may be executed in counterparts, with a separate page for each
1024		Signatory, and shall become effective on the date of the final signature of FEMA and
1025		the SHPO/THPO.
1026		
1027	2.	The Agreement shall go into effect regarding Undertakings occurring, or affecting
1028		historic properties, on Tribal lands when the relevant Tribe has signed the Agreement.
1029		
1030	3.	FEMA shall ensure that each Signatory is provided with a complete copy of the
1031		Agreement, including an original set of signatures.
1032		
1033	4.	Execution and implementation of this Agreement evidence that FEMA has afforded
1034		ACHP a reasonable opportunity to comment on FEMA's administration of all
1035		referenced Programs, and that FEMA has satisfied its Section 106 responsibilities for
1036		all individual Undertakings of its referenced Programs.
1037		manufactured and the second of

PROGRAMMATIC AGREEMENT AMONG THE FEDERAL EMERGENCY MANAGEMENT AGENCY, THE SOUTH CAROLINA STATE HISTORIC PRESERVATION OFFICE, THE SOUTH CAROLINA EMERGENCY MANAGEMENT DIVISION, AND TRIBES PARTICIPATING AS INVITED SIGNATORIES Federal Emergency Management Agency Date /14 Andrew Velasquez III Acting Regional Administrator Region IV

SC HP PA For Signature

PROGRAMMATIC AGREEMENT AMONG THE FEDERAL EMERGENCY MANAGEMENT AGENCY, THE SOUTH CAROLINA STATE HISTORIC PRESERVATION OFFICE, THE SOUTH CAROLINA EMERGENCY MANAGEMENT DIVISION, AND TRIBES PARTICIPATING AS INVITED SIGNATORIES South Carolina State Historic Preservation Office 10-14-14 Date W. Eric Emerson, Ph.D. State Historic Preservation Officer

SC HP PA For Signature

1075	PROGRAMMATIC	AGREEMENT AMONG
1076	THE FEDERAL EMERGE	NCY MANAGEMENT AGENCY,
1077		HISTORIC PRESERVATION OFFICE,
1078		RGENCY MANAGEMENT DIVISION,
1079		ING AS INVITED SIGNATORIES
1080		
1081		
1082		
1083	The same of the same of the same of the	
1084	South Carolina Emergency Management D	ivision
1085		
1086		
1087	V11	5 A.D.a
1088	L. Me	8 00 14
1089	Kim Stenson	Date
1090	Director	
1091		
1092		

SC HP PA For Signature

PROGRAMMATIC AGREEMENT AMONG THE FEDERAL EMERGENCY MANAGEMENT AGENCY, THE SOUTH CAROLINA STATE HISTORIC PRESERVATION OFFICE, THE SOUTH CAROLINA EMERGENCY MANAGEMENT DIVISION, AND TRIBES PARTICIPATING AS INVITED SIGNATORIES United Keetoowah Band of Cherokee Indians 1-9-15 Date George Wickliffe Chief

SC HP PA Executed

PROGRAMMATIC AGREEMENT AMONG THE FEDERAL EMERGENCY MANAGEMENT AGENCY, THE SOUTH CAROLINA STATE HISTORIC PRESERVATION OFFICE, THE SOUTH CAROLINA EMERGENCY MANAGEMENT DIVISION, AND TRIBES PARTICIPATING AS INVITED SIGNATORIES Catawba Indian Nation William Harris Chief Wenonah Haire Tribal Historic Preservation Officer

SC HP PA Executed

Appendix A: FEMA Program Summaries
This Appendix may be amended in accordance with Stipulation IV.A, Amendments.
Disaster Response and Recovery Programs
Distance Response and Resovery Programs
The following programs are authorized under Titles IV and V of the Stafford Act.
Public Assistance Program (PA)
This program assists States, Tribal, and local governments, and certain types of private nonprofit organizations quickly respond to and recover from major disasters or emergencies declared by the President. Grants are provided for debris removal (Category A), emergency protective measures (Category B), and the repair, replacement, or restoration of disaster-damaged, publicly owned and certain private non-profit facilities (Categories C-G).
Individual Assistance Programs (IA)
These programs help to ensure that individuals and families that have been affected by disasters
have access to the full range of FEMA assistance including: crisis counseling (Section 416),
disaster legal services (Section 415), essential assistance (Section 403), emergency sheltering
assistance (Section 403), transportation (Section 419), funeral services, minor home repairs
(Section 408), and temporary housing assistance (Section 408). It should be noted that other
Federal agencies provide disaster assistance programs, services, and activities to individuals as
well, including the U.S. Small Business Administration, U.S. Department of Agriculture, and U.S.
Department of Labor, but these other assistance programs are not subject to the terms of this
Agreement.
Fire Management Assistance Grant Program (FMAG)
The FMAG is available to State, Tribal, and local governments for the mitigation, management, and control of fires on publicly or privately owned lands. Eligible costs may include expenses for
field camps, equipment use, repair and replacement, materials and supplies, and mobilization and
demobilization activities.
democratical destriction.
Hazard Mitigation Grant Program (HMGP)
The HMGP provides grants to States, Territories, Tribes, and local governments to implement
long-term hazard mitigation measures after a Declaration. Activities may include buyouts,
retrofits, relocations, elevations, and minor flood control projects.
2000-000 (2000-000 (2000-000 (200) (2000 (2000 (2000 (2000 (2000 (2000 (2000 (2000 (2000 (2000 (2000 (2000 (2000 (200) (2000 (2000 (2000 (2000 (2000 (200) (2000 (2000 (200) (2000 (2000 (200) (2000 (2000 (2000 (200) (2000 (200) (2000 (2000 (2000 (200) (2000 (2000 (2000 (200) (2000 (2000 (200) (2000 (200) (2000 (200) (2000 (200) (2000 (200) (2000 (200) (2000 (200) (2000 (200) (2000 (200) (2000 (200) (2000 (200) (200) (2000 (200) (2000 (200) (2000 (200) (2000 (200) (2000 (200) (200) (2000 (200) (200) (2000 (200) (2000 (200) (2000 (200) (2000 (200) (200) (2000 (200) (2000 (200) (2000 (200) (200) (2000 (200) (2000 (200) (2000 (200) (200) (2000 (200) (200) (2000 (200) (200) (200) (200) (200) (200) (200) (200) (200) (200) (200) (200) (
Non-Disaster Programs
Pre-Disaster Mitigation Program (PDM)
The PDM program provides competitive grants to States, Territories, Tribes, and local
governments for hazard mitigation planning and the implementation of mitigation projects prior
to a disaster event. Activities may include planning, buyouts, retrofits, relocations, elevations,
minor flood control projects, and vegetative fuels reduction.

1179
1180 Flood Mitigation Assistance Program (FMA)
1181 The FMA program provides grants to States, Territories, Tribal entities, and communities to assist
1182 in their efforts to reduce or eliminate the risk of repetitive flood damage to buildings and
1183 structures insurable under the National Flood Insurance Program (NFIP).
1184

1185 Assistance to Firefighters Grant Program

The AFG program provides funding for purchase of equipment and retrofit or construction of fire stations to improve first responder capabilities.

1188

1189 State Homeland Security Program (SHSP)

This core assistance program provides funds to build capabilities at the state and local levels and to implement the goals and objectives included in state homeland security strategies and initiatives in the State Preparedness Report.

1193 1194

1195 1196

1197

1198

Urban Areas Security Initiative (UASI) Program

The Urban Areas Security Initiative (UASI) program focuses on enhancing regional preparedness in major metropolitan areas. The UASI program directly supports the National Priority on expanding regional collaboration in the National Preparedness Guidelines and is intended to assist participating jurisdictions in developing integrated regional systems for prevention, protection, response and recovery.

1199 1200 1201

1202

1203

1204

Metropolitan Medical Response System (MMRS) Program

The MMRS program supports the integration of emergency management, health, and medical systems into a coordinated response to mass casualty incidents caused by any hazard. Successful MMRS grantees reduce the consequences of a mass casualty incident during the initial period of a response by having augmented existing local operational response systems before the incident occurs.

1205 1206 1207

1208 Citizen Corps Program (CCP)

The Citizen Corps mission is to bring community and government leaders together to coordinate community involvement in emergency preparedness, planning, mitigation, response and recovery.

1211

1212 State Homeland Security Program Tribal (SHSP Tribal)

To provide supplemental funding to directly eligible tribes to help strengthen the nation against risks associated with potential terrorist attacks. Pursuant to the 9/11 Act, "a directly eligible tribe applying for a grant under section 2004 [SHSP] shall designate an individual to serve as a tribal liaison with [DHS] and other Federal, state, local, and regional government officials concerning preventing, preparing for, protecting against and responding to acts of terrorism."

1218

1219 Nonprofit Security Grant Program (NSGP)

NSGP provides funding support for target-hardening activities to nonprofit organizations that are at high risk of a terrorist attack and are located within one of the specific UASI-eligible urban areas.

1223

- 1224 Operation Stonegarden (OPSG)
- 1225 The intent of OPSG is to enhance cooperation and coordination among local, State and Federal
- 1226 law enforcement agencies in a joint mission to secure the United States borders along routes of
- 1227 ingress from international borders to include travel corridors in States bordering Mexico and
- 1228 Canada, as well as States and territories with international water borders.

1229

- 1230 Transit Security Grant Program (TSGP)
- 1231 The TSGP provides grant funding to the nation's key high-threat urban areas to enhance security
- 1232 measures for their critical transit infrastructure including bus, ferry and rail systems.

1233

- 1234 Freight Rail Security Grant Program (FRSGP)
- 1235 The FRSGP funds security training for frontline employees, the completion of vulnerability
- 1236 assessments, the development of security plans within the freight rail industry and GPS tracking
- 1237 systems for railroad cars transporting toxic inhalation materials.

1238

- 1239 Intercity Passenger Rail (Amtrak)
- 1240 The purpose of the Intercity Passenger Rail (IPR) is to create a sustainable, risk-based effort to
- 1241 protect critical surface transportation infrastructure and the traveling public from acts of terrorism,
- 1242 major disasters and other emergencies within the Amtrak rail system.

1243

- 1244 Port Security Grant Program (PSGP)
- 1245 The PSGP provides grant funding to port areas for the protection of critical port infrastructure
- 1246 from terrorism. PSGP funds are primarily intended to assist ports in enhancing maritime domain
- 1247 awareness, enhancing risk management capabilities to prevent, detect, respond to and recover
- 1248 from attacks involving improvised explosive devices (IEDs), weapons of mass destruction
- 1249 (WMDs) and other non-conventional weapons, as well as training and exercises and
- 1250 Transportation Worker Identification Credential (TWIC) implementation.

1251

- 1252 Intercity Bus Security Grant Program (IBSGP)
- 1253 The IBSGP provides funding to create a sustainable program for the protection of intercity bus
- 1254 systems and the traveling public from terrorism. The program seeks to assist operators of fixed-
- 1255 route intercity and charter bus services in obtaining the resources required to support security
- 1256 measures such as enhanced planning, facility security upgrades and vehicle and driver protection.
- 1257
- 1258 Tri
 - 8 Trucking Security Program (TSP)
- 1259 TSP funding will be awarded to eligible applicants to implement security improvement measures
- 1260 and policies deemed valuable by DHS as indicated in the Security Action Items publication of
- 1261 June 26, 2008. These items are primarily focused on the purchase and installation or enhancement
- 1262 of equipment and systems related to tractor and trailer tracking systems. Additionally, the TSP
- 1263 will provide funding to develop a system for DHS to monitor, collect and analyze tracking
- 1264 information; and develop plans to improve the effectiveness of transportation and distribution of
- 1265 supplies and commodities during catastrophic events.

1266

1267 Buffer Zone Protection Program (BZPP)

The BZPP provides funding to increase the preparedness capabilities of jurisdictions responsible for the safety and security of communities surrounding high-priority pre-designated Tier 1 and Tier 2 critical infrastructure and key resource (CIKR) assets, including chemical facilities, financial institutions, nuclear and electric power plants, dams, stadiums and other high-risk/high-consequence facilities, through allowable planning and equipment acquisition.

Emergency Management Performance Grants (EMPG)

The purpose of the EMPG program is to assist State and local governments in enhancing and sustaining all-hazards emergency management capabilities.

Interoperable Emergency Communications Grant Program (IECGP)

IECGP provides governance, planning, training and exercise and equipment funding to States, territories, and local and Tribal governments to carry out initiatives to improve interoperable emergency communications, including communications in collective response to natural disasters, acts of terrorism and other man-made disasters. According to the legislation that created IECGP, all proposed activities must be integral to interoperable emergency communications and must be aligned with the goals, objectives, and initiatives identified in the grantee's approved statewide Communication Interoperability Plans (SCIP). IECGP will also advance DHS near-term priorities that are deemed critical to improving interoperable emergency communications and are consistent with goals and objectives of the National Emergency Communications Plan.

Emergency Operations Center (EOC) Grant Program

The EOC grant program is intended to improve emergency management and preparedness capabilities by supporting flexible, sustainable, secure, and interoperable Emergency Operations Centers (EOCs) with a focus on addressing identified deficiencies and needs. This program provides funding for construction or renovation of a State, local, or tribal governments' principal EOC. Fully capable emergency operations facilities at the State and local levels are an essential element of a comprehensive national emergency management system and are necessary to ensure continuity of operations and continuity of government in major disasters caused by any hazard.

Driver's License Security Grant Program

The purpose of the Driver's License Security Grant Program is to prevent terrorism, reduce fraud, and improve the reliability and accuracy of personal identification documents that States and territories issue.

Integrated Public Alert and Warning System (IPAWS)

The Integrated Public Alert and Warning System (IPAWS) was established by Executive Order 13407 in 2006. In the event of a national emergency, the President may use IPAWS to send a message to the American people quickly and simultaneously through multiple communications pathways. FEMA has identified several radio transmission sites across the nation with significantly powerful signals for this purpose, and FEMA is responsible for upgrading, maintaining, and managing the agency installed and owned auxiliary fuel systems at each of these radio transmission sites.

1312	Appendix B: Programmatic Allowances
1313	
1314	This list of Programmatic Allowances enumerates FEMA funded activities that based on FEMA
1315	experience have no or minimal effect on historic properties if implemented as specified in this
1316	Appendix and will not require review by the SHPO and participating Tribes.
1317	- at t 50 22. In the best like in a little of the control of the best of the control of the cont
1318	The Programmatic Allowances consist of two tiers - First Tier and Second Tier. Staff may apply
1319	First Tier allowances whether or not they meet professional historic preservation qualification
1320	standards, while only staff meeting the applicable SOI Professional Qualifications Standards in
1321	accordance with Stipulation I.B(1)(a) of this Agreement may apply Second Tier allowances.
1322	and the state of t
1323	When referenced in the Programmatic Allowances, "in-kind" shall mean that it is either the same
1324	or a similar material, and the result shall match all physical and visual aspects, including form,
1325	color, and workmanship. The in-kind repair provided for in both First and Second Tier
1326	allowances in Appendix B should be limited to pre-existing architectural features and physical
1327	components of buildings and structures.
1328	
1329	When referenced in the allowances, "previously disturbed soils" shall refer to soils that are
1330	not likely to possess intact and distinct soil horizons and have the reduced likelihood of
1331	possessing historic properties within their original depositional contexts in the area and to
1332	the depth to be excavated.
1333	
1334	I. First Tier Allowances
1335	
1336	A. GROUND DISTURBING ACTIVITIES AND SITE MODIFICATION, when
1337	proposed activities described below substantially conform to the original footprint and/or
1338	are performed in previously disturbed soils, including the area where the activity is staged.
C. D.	
1339	Debris and Snow Removal
1340	a. Debris removal and collection, including removal of snow, uprooted trees, limbs
1341	and branches from public rights of way and public areas and areas as well as the
1342	transport and disposal of such waste to existing licensed waste facilities or
1343	landfills. This includes the temporary establishment and expansion of non-
1344	hazardous debris staging, reduction, and disposal areas at licensed transfer stations,
1345	or existing hard-topped or graveled surfaces (e.g. parking lots, roads, athletic
1346	courts) but not the creation of new or temporary access roads.
1347	b. Removal of debris from private property provided that buildings are not affected,
1348	ground disturbance is minimal and in-ground elements, such as driveways,
1349	walkways or swimming pools are left in place.
	waterways or swittining pools are left in place.
1350	Others and dissert a surface to the contract of the contract o
1351	c. Chipping and disposal of woody debris by broadcasting within existing rights-of-
1352	way.
	SC HP PA
	Executed

Executed

d. Sediment removal from man-made drainage facilities, including
retention/detention basins, ponds, ditches, and canals, in order to restore the
facility to its pre-disaster condition. The sediment may be used to repair eroded
banks or disposed of at an existing licensed or permitted spoil site.
F. The state of th
e. Dewatering flooded developed areas by pumping.
on entrance of transfer and entrance of the en
2. Temporary Structures and Housing
and the state of t
a. Installation and removal of temporary structures for use as school classrooms,
offices, or temporary shelters for essential public service agencies, such as police,
fire, rescue and medical care, as well as temporary housing for disaster personnel
and survivors at the following types of locations:
The second secon
i. Single units on private residential sites when all utilities are installed above
ground or tie into pre-existing utility lines.
Breat at the time free summing arms, times.
ii. Existing RV/Mobile Home Parks and campgrounds with pre-existing utility
hookups;
ursurps,
ili. Paved areas, such as parking lots and paved areas at such facilities as
conference centers, shopping malls, airports, industrial port facilities business
parks, and military bases when all utilities are installed above ground or tie into
pre-existing utility lines.
pre existing utility lines.
iv. Sites that have been previously prepared for planned construction, such as land
being developed for public housing, office buildings, city parks, ball fields,
schools, etc. when all utilities are installed above-ground or tie into pre-
existing utility lines.
existing utility lines.
v. Areas previously filled to depths of at least six feet so that subsurface utilities
can be installed.
cui de instanca.
3. Recreation and Landscaping
5. Recreation and Landscaping
a. Installation of temporary removable barriers.
a. Instantation of temporary removable barriers.
b. In-kind repairs, installation, or replacement, and minor upgrades/mitigation of
bollards and associated protective barriers when in previously disturbed areas.
bondes and associated protective burners when in previously distarbed areas.
B. BUILDINGS AND STRUCTURES
an animality in the state of th
1. Repair or retrofit of buildings less than 45 years old.
Removal of water by physical or mechanical means.

240

1398		
1399 1400	3.	Installation of exterior security features and early warning devices on existing light poles or other permanent utilities.
1401		poles of other permanent annues.
1402 1403 1404	th	RANSPORTATION FACILITIES, when proposed activities substantially conform to e original footprint and/or performed in previously disturbed soils, including any staging eas.
1405 1406	1.	Roads and Roadways
1407 1408 1409 1410 1411 1412		a. Paving and repair of roads to pre-disaster geometric design standards and conditions using in-kind materials, shoulders medians, clearances, curbs, and side slopes. This allowance does not include improvement to existing roadways and appurtenances.
1413 1414 1415		b. Repairs to road slips and landslides that do not require grading of undisturbed soils on the up-hill side of the slip
1416		c. Re-establishment, armoring, and/or upgrading of existing roadway ditches.
1418 1419 1420		 In-kind repair or replacement of traffic control devices such as traffic signs and signals, delineators, pavement markings, traffic surveillance systems.
1421 1422 1423		e. Installation and removal of temporary traffic control devices, including pre-formed concrete barriers and fencings.
1424 1425 1426 1427		f. In-kind repair or replacement of roadway safety elements such as barriers, guardrails, and impact-attenuation devices. In the case of guardrails, the addition of safety end treatments is permitted.
1428 1429	2.	Airports
1430 1431 1432 1433 1434		a. In-kind repair or replacement of existing runway surfaces and features (e.g. asphalt, concrete, gravel, and dirt) and associated air transportation safety components and systems (e.g. lighting bars, beacons, signage and weather sensors).
1435 1436 1437	3.	Rail Systems
1438 1439		a. In-kind repair or replacement of safety components.
1440 1441 1442		b. In-kind repair or replacement of existing track system and passenger loading areas.
	SC HP PA	

Executed

1443	D. FEES AND SERVICES
1444	VEVICE CONTRACTOR CONTRACTOR PRODUCTION CONTRACTOR CONT
1445	 Reimbursement of a subgrantee's insurance deductible, not to exceed \$2,500.
1446	
1447	II. Second Tier Allowances
1448	
1449	A. GROUND DISTURBING ACTIVITIES AND SITE WORK, when proposed activities
1450	described below substantially conform to the original footprint and/or are performed in
1451	previously disturbed soils, including the area where the activity is staged.
1452	
1453	 Footings, Foundations, Retaining Walls, Slopes, and Slope Stabilization Systems
1454	
1455	 In-kind repair, replacement, and reinforcement of footings, foundations, retaining
1456	walls, slopes, and slope stabilization systems (e.g., gabion baskets, crib walls,
1457	soldier pile and lag walls) if related ground disturbing activities are within the
1458	boundary of previously disturbed soils.
1459	
1460	 Installation of perimeter drainage (e.g. French drains) when performed in
1461	previously disturbed soils.
1462	
1463	Recreation and Landscaping
1464	
1465	a. In-kind repairs or replacement, and minor upgrades to recreational facilities and
1466	features (e.g. playgrounds, campgrounds, fire pits, dump stations and utility hook-
1467	ups, swimming pools, athletic fields and signage, batting cages, basketball courts,
1468	swing sets, pathways, simple wooden/wire stream crossings).
1469	
1470	 In-kind repair, replacements, and minor upgrades to landscaping elements (e.g.,
1471	fencing, free standing walls, paving, planters, irrigation systems, lighting elements,
1472	signs, flag poles, ramps, steps).
1473	
1474	Piers, Docks, Boardwalks, Boat Ramps, and Dune Crossovers
1475	
1476	a. In-kind repair and replacement and minor upgrades to existing piers, docks,
1477	boardwalks, boat ramps and dune crossovers in areas of previously disturbed soils.
1478	A Company of the Comp
1479	4. Cemeteries
1480	
1481	a. Removal of woody debris such as branches and limbs, from cemeteries, provided
1482	that heavy equipment and other machinery are not operated or staged on areas
1483	potentially containing human remains.

1485	B. BI	UILDINGS AND STRUCTURES
1486		
1487	1.	Interior Work: Floors, Walls, Stairs, Ceilings and Trim
1488		motor (sin 2 roots) (tallo, sin 6 and 1 min
1489		a. In-kind repair of floors, walls, stairs, ceilings and/or trim. In-kind replacement of
1490		floors, walls, stairs, ceilings, and/or trim that are damaged and/or deteriorated
1491		beyond repair. The allowance does not apply to decorative finishes, including
1492		murals, glazed paint, gold leaf, or ornamental plaster.
1493		b. Interior cleaning of surfaces using a weak solution of household bleach and water,
1494		mold remediation, or mold removal. The allowance applies to interior finishes,
1495		including plaster and wallboard, provided the cleaning is restricted to damaged
1496		areas and does not affect adjacent materials.
1497		and the sour hor areas adjusted indicators.
1498		c. Non-destructive or concealed testing for hazardous materials (e.g., lead paint,
1499		asbestos) or for assessment of hidden damages.
1500		aspector, of tot assessment of moven outlings.
1501	2.	Building Contents
1502	1.00	
1503		a. Repair or replacement of building contents including furniture, movable partitions,
1504		computers, cabinetry, supplies, and equipment and any other moveable items
1505		which are not character defining features of a historic property.
1506		Committee of the control of the cont
1507	3.	Utilities and Mechanical, Electrical, and Security Systems
1508		
1509		a. In-kind repair or replacement, or limited upgrading of interior utility systems,
1510		including mechanical (e.g., heating, ventilation, air conditioning), electrical, and
1511		plumbing systems. This allowance does not provide for the installation of new
1512		exposed ductwork.
1513		
1514		b. Elevation of heating, ventilation, and air conditioning system (HVAC) and
1515		mechanical equipment as long as it is placed or located where it is not visible from
1516		the street.
1517		
1518		c. Installation or replacement of interior fire detection, fire suppression, or security
1519		alarm systems. The allowance does not apply to surface mounted wiring, conduits,
1520		piping, etc., unless previously existing, provided that installation of the system
1521		hardware does not damage or cause the removal of character-defining architectural
1522		features and can be easily removed in the future.
1523		
1524		d. Installation of communication and surveillance security systems, such as cameras,
1525		closed-circuit television, alarm systems, and public address systems, provided that
1526		installation of the system hardware does not damage or cause the removal of
1527		character defining architectural features and can be easily removed in the future.
1528		

1529	e. Installation of building access security devices, such as card readers, enhanced
1530	locks, and security scanners (e.g., metal detectors), provided the device does not
1531	damage or cause the removal of character-defining architectural features and can
1532	be removed in the future without impacts to significant architectural features.
1533	
1534	4. Windows and Doors
1535	
1536	a. In-kind repair of damaged or severely deteriorated windows and window frames,
1537	shutters, storm shutters, doors and door frames, and associated hardware, where
1538	profiles, elevations, details and materials match those of the originals.
1539	b. In-kind replacement of window panes. Clear plate, double, laminated or triple
1540	insulating glazing can be used, provided it does not result in altering the existing
1541	window material, tint, form, muntin profiles, or number of divided lights. This
1542	allowance does not apply to the replacement of intact decorative glass.
1543	
1544	c. Replacement of exterior, utilitarian, non-character-defining metal doors and frames
1545	leading into non character-defining spaces with metal blast resistant doors and
1546	frames.
1547	
1548	 Installation of security bars over windows on rear elevations.
1549	
1550	5. Exterior Walls, Cornices, Porches, and Foundations
1551	a. In-kind repainting of surfaces, provided that destructive surface preparation
1552	treatments are not used, such as water blasting, sandblasting, power sanding and
1553	chemical cleaning.
1554	
1555	b. In-kind repair of walls, porches, foundations, columns, cornices, siding,
1556	balustrades, stairs, dormers, brackets, trim, and their ancillary components or in-
1557	kind replacement of severely deteriorated or missing or lost features, as long as the
1558	replacement pieces match the original in detail and material. Any ground
1559	disturbance will be limited to previously disturbed soils.
1560	
1561	c. In-kind repair or replacement of signs or awnings.
1562	Col. Salatana 200 marsh an Cara Salatana Salatan International Col.
1563	d. Installation of temporary stabilization bracing or shoring, provided such work does
1564	not result in additional damage.
1565	
1566	e. Anchoring of walls to floor systems, provided the anchors are embedded and
1567	concealed from exterior view.
1568	1. Care 2017 C. Aga ang 23 (page 1802)
1569	f. In-kind repair of concrete and masonry walls, columns, parapets, chimneys, or
1570	cornices or limited in-kind replacement of damaged and/or deteriorated beyond

1571 1572	repair components including comparable brick, and mortar that matches the c strength, content, rake, and joint width.	olor,
1573 1574 1575	g. Bracing and reinforcing of walls, chimneys and fireplaces, provided the bra and reinforcing are either concealed from exterior view or reversible in the futu	
1576 1577	h. Strengthening of foundations and the addition of foundation bolts, provided	
1578 1579 1580	visible new work is in-kind, including mortar that matches the color, con strength, rake, and joint width where occurring.	tent,
1581 1582 1583	 Repairs to and in-kind replacement of elements of curtain wall assemblie exterior cladding that is hung on the building structure, usually from floor to f and when the color, size, reflectivity, materials, and visual patterns are unaltered 	loor,
1584	6. Roofing	
1585		- 100
1586	a. Installation of scaffolding, polyethylene sheeting, or tarps, provided such work	
1587	not result in additional damage or irreversible alterations to character defi	ning
1588	features.	
1589	to the first contraction of the	cc.
1590	b. In-kind repair, replacement, or strengthening of roofing, rafters, fascia, so	
1591 1592	gutters, verge boards, leader boxes, downspouts, or other damaged roof sys	stem
1593	components.	
1594	c. Repairs to flat roof cladding, including changes in roofing materials, where	tha
1595	repairs are not highly visible from the ground level.	tine
1596	repairs are not nightly visible from the ground level.	
1597	7. Weatherproofing and Insulation	
1598 1599	 Caulking and weather-stripping to complement the color of adjacent surface sealant materials. 	s or
31.50		-
1600	 In-kind repair or replacement of insulation systems, provided that existing into 	
1601	plaster, woodwork, exterior siding, or exterior architectural detail is not altered	
1602		
1603	8. Structural Retrofits	
1604		
1605	 The installation of the following retrofits/upgrades, provided that such upgr 	
1606	are not visible on the exterior: attic bracing, cross bracing on pier and	
1607	foundations; fasteners; collar ties; gussets; tie downs; strapping and anchorin	
1608	mechanical, electrical, and plumbing equipment; concealed anchoring of furni	
1609	installation of plywood diaphragms beneath first floor joists, above top	loor
1610	ceiling rafters, and on roofs; and automatic gas shut off valves.	
1611		
1612	 Replacement, repair or installation of lightning rods. 	

1613	
1614	9. Americans with Disabilities Act (ADA) Compliance
1615	
1616	 Installation of grab bars and other such minor interior modifications.
1617	
1618	10. Safe Rooms
1619	
1620	a. Installation of individual safe rooms within the property limits of a residence
1621	where the installation would occur within the existing building or structure or in
1622	previously disturbed soils.
1623	
1624	11. Elevation, Demolition, and Reconstruction
1625	
1626	a. Activities related to the elevation, demolition and/or reconstruction of buildings or
1627	structures less than 45 years of age so long as the proposed activities substantially
1628	conform to the original footprint and/or are performed in previously disturbed soils
1629	including any staging area, and the buildings or structures are not located within or
1630	adjacent to a National Register listed or eligible historic district.
1631	
1632	C. TRANSPORTATION FACILITIES, when proposed activities substantially conform to
1633	the original footprint and/or performed in previously disturbed soils, including the area
1634	where the activity is staged.
1635	
1636	Roads and Roadways
1637	
1638	 Repair of roads to pre-disaster geometric design standards and conditions using in-
1639	kind materials, shoulders, medians, clearances, curbs, and side slopes. This
1640	allowance permits minor improvement to meet current code and standards or
1641	hazard mitigation measures, such as those designed to harden exposed surfaces,
1642	including the application of gravel armoring to side slopes and ditches.
1643	
1644	 In kind repair to historic paving materials for roads and walkways.
1645	
1646	 In-kind repair or replacement, or minor upgrade of culvert systems and arches
1647	beneath roads or within associated drainage systems, including provision of
1648	headwalls, riprap and any modest increase in capacity for the purposes of hazard
1649	mitigation or to meet current codes and standards, provided that the work
1650	substantially conforms to the existing footprint. For stone or brick culverts or
1651	arches beneath roadways, this allowance only applies to in-kind repair.
1652	
1653	d. In-kind repair or replacement of road lighting systems, including period lighting
1654	fixture styles.
1655	
1656	 In-kind repair or replacement of road appurtenances such as curbs, berms, fences,
1657	and sidewalks.

1658	
1659	f. Construction of temporary emergency access roads in previously disturbed soils t
1660	allow for passage of emergency vehicles
1661	
1662	2. Bridges
1663	
1664	a. Installation of a temporary (Bailey-type) bridge over an existing structure or at
1665	previously disturbed location, such as a former bridge location, to allow passage
1666	emergency vehicles.
1667	
1668	b. In-kind repair or replacement of bridges and bridge components (e.g. abutments,
1669	wing walls, piers, decks, and fenders) in previously disturbed soils.
1670	
1671	D. UTILITIES, COMMUNICATIONS SYSTEMS AND TOWERS, when propose
1672	activities substantially conform to the original footprint and/or performed in previous
1673	disturbed soils, including the area where the activity is staged.
1674	distributed south, the mount of the mount the mount of the state of
1675	1. General
1676	1. Commu
1677	a. In-kind repair or replacement, or minor upgrading, small scale realignment, ar
1678	elevation of utilities and associated features and structures within previous
1679	disturbed soils of rights-of-way or utility corridors.
1680	distribed soils of rights-of-way of utility corridors.
1681	b. Installation of new utilities and associated features within existing rights-of-way.
1682	b. Installation of new utilities and associated readiles within existing rights-of-way.
1683	a Directional basing of nauthanlessment comics line and related annual access
1684	c. Directional boring of new/replacement service line and related appurtenance
1685	involving boring or silt trenches within previously disturbed soils of rights-of-wa
	or utility corridors.
1686	
1687	 In-kind repair or replacement, or minor upgrade of water towers provided activities
1688	take place within previously disturbed soils. Ground-level facilities may be adde
1689	or expanded in previously disturbed areas. This allowance does not apply
1690	masonry water towers.
1691	20 4
1692	2. Generators and Utilities
1693	
1694	 In-kind repair or replacement, or minor upgrades, elevation, and/or installation
1695	generators, HVAC systems, and similar equipment provided activities occur with
1696	previously disturbed soils and any roof mounted equipment is not visible from the
1697	ground level.
1698	
1699	3. Communication Equipment/Systems and Towers
1700	The second secon

infrastructure right-of-way. 1704 b. The collocation of communication and security equipment on existing towers and buildings/structures less than 45 year in age, provided that the work does not increase existing tower height or footprint by more than 10% and occurs within previously disturbed soils. 1709 c. Enhancement, repair or replacement of existing communication towers and antenna structures provided the work does not increase existing tower height or footprint by more than 10% and occurs within previously disturbed soils. 1712 d. Installation of new temporary (not to exceed 12 months) communications towers and antenna structures provided that the work occurs does not require modification of buildings/structures 45 years or older and occurs within previously disturbed soils. 1718 e. Installation of new communication towers, less than 200 feet tall, in previously developed urban complexes when the work does not require modification of buildings/structures 45 years or older, occurs within previously disturbed soil, and is not within a half mile feet of the boundaries of a historic property. E. WATER RESOURCE MANAGEMENT AND CONTROLS, when proposed activities substantially conform to the original footprint and/or performed in previously disturbed soils, including the area where the activity is staged. 1. Canal Systems a. In-kind repairs or replacement to canal systems and associated elements. 2. Breakwaters, Seawalls, Revetments, and Berms a. In-kind repair or replacement of breakwaters, seawalls, and revetments, provided the work occurs in previously disturbed soils. 3. Dams, Levees, and Floodwalls a. In-kind repair of dams, levees, floodwalls and related features, including spillways, tide gates, and fuse plugs, provided the work occurs in previously disturbed soils. 4. Fish Hatcheries a. In-kind repair or replacement of fish hatcheries and fish ladders.	1701 1702	 a. Acquisition, installation, or operation of communication and security equipment/systems that use existing distribution systems, facilities, or existing
b. The collocation of communication and security equipment on existing towers and buildings/structures less than 45 year in age, provided that the work does not increase existing tower height or footprint by more than 10% and occurs within previously disturbed soils. c. Enhancement, repair or replacement of existing communication towers and antenna structures provided the work does not increase existing tower height or footprint by more than 10% and occurs within previously disturbed soils. d. Installation of new temporary (not to exceed 12 months) communications towers and antenna structures provided that the work occurs does not require modification of buildings/structures 45 years or older and occurs within previously disturbed soils. e. Installation of new communication towers, less than 200 feet tall, in previously developed urban complexes when the work does not require modification of buildings/structures 45 years or older, occurs within previously disturbed soil, and is not within a half mile feet of the boundaries of a historic property. E. WATER RESOURCE MANAGEMENT AND CONTROLS, when proposed activities substantially conform to the original footprint and/or performed in previously disturbed soils, including the area where the activity is staged. 1. Canal Systems a. In-kind repairs or replacement to canal systems and associated elements. 3. Dams, Levees, and Floodwalls a. In-kind repair or dams, levees, floodwalls and related features, including spillways, tide gates, and fuse plugs, provided the work occurs in previously disturbed soils. 4. Fish Hatcheries a. In-kind repair or replacement of fish hatcheries and fish ladders.	1703	infrastructure right-of-way.
buildings/structures less than 45 year in age, provided that the work does not increase existing tower height or footprint by more than 10% and occurs within previously disturbed soils. Enhancement, repair or replacement of existing communication towers and antenna structures provided the work does not increase existing tower height or footprint by more than 10% and occurs within previously disturbed soils. d. Installation of new temporary (not to exceed 12 months) communications towers and antenna structures provided that the work occurs does not require modification of buildings/structures 45 years or older and occurs within previously disturbed soils. Installation of new communication towers, less than 200 feet tall, in previously developed urban complexes when the work does not require modification of buildings/structures 45 years or older, occurs within previously disturbed soil, and is not within a half mile feet of the boundaries of a historic property. E. WATER RESOURCE MANAGEMENT AND CONTROLS, when proposed activities substantially conform to the original footprint and/or performed in previously disturbed soils, including the area where the activity is staged. Canal Systems a. In-kind repairs or replacement to canal systems and associated elements. Breakwaters, Seawalls, Revetments, and Berms a. In-kind repair or replacement of breakwaters, seawalls, and revetments, provided the work occurs in previously disturbed soils. Breakwaters, seawalls, levees, floodwalls and related features, including spillways, tide gates, and fuse plugs, provided the work occurs in previously disturbed soils. Fish Hatcheries In-kind repair or replacement of fish hatcheries and fish ladders.	1704	
increase existing tower height or footprint by more than 10% and occurs within previously disturbed soils. C. Enhancement, repair or replacement of existing communication towers and antenna structures provided the work does not increase existing tower height or footprint by more than 10% and occurs within previously disturbed soils. d. Installation of new temporary (not to exceed 12 months) communications towers and antenna structures provided that the work occurs does not require modification of buildings/structures 45 years or older and occurs within previously disturbed soils. e. Installation of new communication towers, less than 200 feet tall, in previously developed urban complexes when the work does not require modification of buildings/structures 45 years or older, occurs within previously disturbed soil, and is not within a half mile feet of the boundaries of a historic property. E. WATER RESOURCE MANAGEMENT AND CONTROLS, when proposed activities substantially conform to the original footprint and/or performed in previously disturbed soils, including the area where the activity is staged. L. Canal Systems In-kind repairs or replacement to canal systems and associated elements. Breakwaters, Seawalls, Revetments, and Berms In-kind repair or replacement of breakwaters, seawalls, and revetments, provided the work occurs in previously disturbed soils. Dams, Levees, and Floodwalls In-kind repair of dams, levees, floodwalls and related features, including spillways, tide gates, and fuse plugs, provided the work occurs in previously disturbed soils.	1705	
1708 1709 1710 1710 1711 1711 1712 1712 1713 1714 1715 1715 1716 1717 1717 1718 1717 1718 1719 1719 1719		
1710 1710 1710 1711 1711 1712 1713 1714 1715 1715 1716 1717 1717 1718 1718 1719 1719 1719 1719	1707	increase existing tower height or footprint by more than 10% and occurs within
c. Enhancement, repair or replacement of existing communication towers and antenna structures provided the work does not increase existing tower height or footprint by more than 10% and occurs within previously disturbed soils. d. Installation of new temporary (not to exceed 12 months) communications towers and antenna structures provided that the work occurs does not require modification of buildings/structures 45 years or older and occurs within previously disturbed soils. e. Installation of new communication towers, less than 200 feet tall, in previously developed urban complexes when the work does not require modification of buildings/structures 45 years or older, occurs within previously disturbed soil, and is not within a half mile feet of the boundaries of a historic property. E. WATER RESOURCE MANAGEMENT AND CONTROLS, when proposed activities substantially conform to the original footprint and/or performed in previously disturbed soils, including the area where the activity is staged. 1. Canal Systems 1729 a. In-kind repairs or replacement to canal systems and associated elements. 2. Breakwaters, Seawalls, Revetments, and Berms 1731 1732 3. Dams, Levees, and Floodwalls a. In-kind repair of dams, levees, floodwalls and related features, including spillways, tide gates, and fuse plugs, provided the work occurs in previously disturbed soils. 4. Fish Hatcheries 4. Fish Hatcheries a. In-kind repair or replacement of fish hatcheries and fish ladders.	1708	previously disturbed soils.
antenna structures provided the work does not increase existing tower height or footprint by more than 10% and occurs within previously disturbed soils. d. Installation of new temporary (not to exceed 12 months) communications towers and antenna structures provided that the work occurs does not require modification of buildings/structures 45 years or older and occurs within previously disturbed soils. e. Installation of new communication towers, less than 200 feet tall, in previously developed urban complexes when the work does not require modification of buildings/structures 45 years or older, occurs within previously disturbed soil, and is not within a half mile feet of the boundaries of a historic property. E. WATER RESOURCE MANAGEMENT AND CONTROLS, when proposed activities substantially conform to the original footprint and/or performed in previously disturbed soils, including the area where the activity is staged. 1. Canal Systems a. In-kind repairs or replacement to canal systems and associated elements. 2. Breakwaters, Seawalls, Revetments, and Berms a. In-kind repair or replacement of breakwaters, seawalls, and revetments, provided the work occurs in previously disturbed soils. 3. Dams, Levees, and Floodwalls a. In-kind repair of dams, levees, floodwalls and related features, including spillways, tide gates, and fuse plugs, provided the work occurs in previously disturbed soils. 4. Fish Hatcheries a. In-kind repair or replacement of fish hatcheries and fish ladders.	1709	
footprint by more than 10% and occurs within previously disturbed soils. d. Installation of new temporary (not to exceed 12 months) communications towers and antenna structures provided that the work occurs does not require modification of buildings/structures 45 years or older and occurs within previously disturbed soils. e. Installation of new communication towers, less than 200 feet tall, in previously developed urban complexes when the work does not require modification of buildings/structures 45 years or older, occurs within previously disturbed soil, and is not within a half mile feet of the boundaries of a historic property. E. WATER RESOURCE MANAGEMENT AND CONTROLS, when proposed activities substantially conform to the original footprint and/or performed in previously disturbed soils, including the area where the activity is staged. 1. Canal Systems 1. Canal Systems a. In-kind repairs or replacement to canal systems and associated elements. 2. Breakwaters, Seawalls, Revetments, and Berms a. In-kind repair or replacement of breakwaters, seawalls, and revetments, provided the work occurs in previously disturbed soils. 3. Dams, Levees, and Floodwalls a. In-kind repair of dams, levees, floodwalls and related features, including spillways, tide gates, and fuse plugs, provided the work occurs in previously disturbed soils. 4. Fish Hatcheries a. In-kind repair or replacement of fish hatcheries and fish ladders.	1710	c. Enhancement, repair or replacement of existing communication towers and
d. Installation of new temporary (not to exceed 12 months) communications towers and antenna structures provided that the work occurs does not require modification of buildings/structures 45 years or older and occurs within previously disturbed soils. c. Installation of new communication towers, less than 200 feet tall, in previously developed urban complexes when the work does not require modification of buildings/structures 45 years or older, occurs within previously disturbed soil, and is not within a half mile feet of the boundaries of a historic property. E. WATER RESOURCE MANAGEMENT AND CONTROLS, when proposed activities substantially conform to the original footprint and/or performed in previously disturbed soils, including the area where the activity is staged. 1. Canal Systems 1. Canal Systems 2. Breakwaters, Seawalls, Revetments, and Berms a. In-kind repair or replacement to canal systems and associated elements. 3. Dams, Levees, and Floodwalls a. In-kind repair of dams, levees, floodwalls and related features, including spillways, tide gates, and fuse plugs, provided the work occurs in previously disturbed soils. 4. Fish Hatcheries a. In-kind repair or replacement of fish hatcheries and fish ladders.	1711	
d. Installation of new temporary (not to exceed 12 months) communications towers and antenna structures provided that the work occurs does not require modification of buildings/structures 45 years or older and occurs within previously disturbed soils. E. Installation of new communication towers, less than 200 feet tall, in previously developed urban complexes when the work does not require modification of buildings/structures 45 years or older, occurs within previously disturbed soil, and is not within a half mile feet of the boundaries of a historic property. E. WATER RESOURCE MANAGEMENT AND CONTROLS, when proposed activities substantially conform to the original footprint and/or performed in previously disturbed soils, including the area where the activity is staged. 1. Canal Systems 1. Canal Systems 2. Breakwaters, Seawalls, Revetments, and Berms a. In-kind repair or replacement to canal systems and associated elements. 3. Dams, Levees, and Floodwalls a. In-kind repair or previously disturbed soils. 3. Dams, Levees, and Floodwalls a. In-kind repair of dams, levees, floodwalls and related features, including spillways, tide gates, and fuse plugs, provided the work occurs in previously disturbed soils. 4. Fish Hatcheries a. In-kind repair or replacement of fish hatcheries and fish ladders.	1712	footprint by more than 10% and occurs within previously disturbed soils.
and antenna structures provided that the work occurs does not require modification of buildings/structures 45 years or older and occurs within previously disturbed soils. 1718 1719 20. Installation of new communication towers, less than 200 feet tall, in previously developed urban complexes when the work does not require modification of buildings/structures 45 years or older, occurs within previously disturbed soil, and is not within a half mile feet of the boundaries of a historic property. 1722 1723 1724 E. WATER RESOURCE MANAGEMENT AND CONTROLS, when proposed activities substantially conform to the original footprint and/or performed in previously disturbed soils, including the area where the activity is staged. 1727 1728 1. Canal Systems 1729 1. Canal Systems 1730 2. Breakwaters, Seawalls, Revetments, and Berms 1731 2. Breakwaters, Seawalls, Revetments, and Berms 1733 3. In-kind repair or replacement to breakwaters, seawalls, and revetments, provided the work occurs in previously disturbed soils. 3. Dams, Levees, and Floodwalls 1736 3. Dams, Levees, and Floodwalls 1737 4. Fish Hatcheries 4. Fish Hatcheries 1743 a. In-kind repair or replacement of fish hatcheries and fish ladders.	1713	
of buildings/structures 45 years or older and occurs within previously disturbed soils. Installation of new communication towers, less than 200 feet tall, in previously developed urban complexes when the work does not require modification of buildings/structures 45 years or older, occurs within previously disturbed soil, and is not within a half mile feet of the boundaries of a historic property. E. WATER RESOURCE MANAGEMENT AND CONTROLS, when proposed activities substantially conform to the original footprint and/or performed in previously disturbed soils, including the area where the activity is staged. Canal Systems In-kind repairs or replacement to canal systems and associated elements. In-kind repair or replacement of breakwaters, seawalls, and revetments, provided the work occurs in previously disturbed soils. In-kind repair of dams, levees, floodwalls and related features, including spillways, tide gates, and fuse plugs, provided the work occurs in previously disturbed soils. In-kind repair or replacement of fish hatcheries and fish ladders.	1714	d. Installation of new temporary (not to exceed 12 months) communications towers
1717 1718 1719 2	1715	and antenna structures provided that the work occurs does not require modification
 e. Installation of new communication towers, less than 200 feet tall, in previously developed urban complexes when the work does not require modification of buildings/structures 45 years or older, occurs within previously disturbed soil, and is not within a half mile feet of the boundaries of a historic property. E. WATER RESOURCE MANAGEMENT AND CONTROLS, when proposed activities substantially conform to the original footprint and/or performed in previously disturbed soils, including the area where the activity is staged. Canal Systems Canal Systems Breakwaters, Seawalls, Revetments and associated elements. Breakwaters, Seawalls, Revetments, and Berms In-kind repair or replacement of breakwaters, seawalls, and revetments, provided the work occurs in previously disturbed soils. Dams, Levees, and Floodwalls In-kind repair of dams, levees, floodwalls and related features, including spillways, tide gates, and fuse plugs, provided the work occurs in previously disturbed soils. Fish Hatcheries In-kind repair or replacement of fish hatcheries and fish ladders. 	1716	of buildings/structures 45 years or older and occurs within previously disturbed
 e. Installation of new communication towers, less than 200 feet tall, in previously developed urban complexes when the work does not require modification of buildings/structures 45 years or older, occurs within previously disturbed soil, and is not within a half mile feet of the boundaries of a historic property. E. WATER RESOURCE MANAGEMENT AND CONTROLS, when proposed activities substantially conform to the original footprint and/or performed in previously disturbed soils, including the area where the activity is staged. Canal Systems Canal Systems Breakwaters, Seawalls, Revetments, and Berms Breakwaters, Seawalls, Revetments, and Berms In-kind repair or replacement of breakwaters, seawalls, and revetments, provided the work occurs in previously disturbed soils. Dams, Levees, and Floodwalls In-kind repair of dams, levees, floodwalls and related features, including spillways, tide gates, and fuse plugs, provided the work occurs in previously disturbed soils. Fish Hatcheries In-kind repair or replacement of fish hatcheries and fish ladders. 	1717	soils.
developed urban complexes when the work does not require modification of buildings/structures 45 years or older, occurs within previously disturbed soil, and is not within a half mile feet of the boundaries of a historic property. E. WATER RESOURCE MANAGEMENT AND CONTROLS, when proposed activities substantially conform to the original footprint and/or performed in previously disturbed soils, including the area where the activity is staged. Canal Systems 1, Canal Systems 1, Canal Systems 2. Breakwaters, Seawalls, Revetments, and Berms 1, Breakwaters, Seawalls, Revetments, and Berms 3. In-kind repair or replacement of breakwaters, seawalls, and revetments, provided the work occurs in previously disturbed soils. 3. Dams, Levees, and Floodwalls 3. Dams, Levees, and Floodwalls 4. Fish Hatcheries 4. Fish Hatcheries 1, In-kind repair or replacement of fish hatcheries and fish ladders.	1718	
buildings/structures 45 years or older, occurs within previously disturbed soil, and is not within a half mile feet of the boundaries of a historic property. E. WATER RESOURCE MANAGEMENT AND CONTROLS, when proposed activities substantially conform to the original footprint and/or performed in previously disturbed soils, including the area where the activity is staged. 1727 1728 1. Canal Systems 1729 1. Canal Systems 1730 2. Breakwaters, Seawalls, Revetments, and Berms 1731 1732 2. Breakwaters, Seawalls, Revetments, and Berms 1733 1734 3. In-kind repair or replacement of breakwaters, seawalls, and revetments, provided the work occurs in previously disturbed soils. 1736 1737 3. Dams, Levees, and Floodwalls 1738 1739 a. In-kind repair of dams, levees, floodwalls and related features, including spillways, tide gates, and fuse plugs, provided the work occurs in previously disturbed soils. 1741 1742 4. Fish Hatcheries 1743 1744 a. In-kind repair or replacement of fish hatcheries and fish ladders.	1719	e. Installation of new communication towers, less than 200 feet tall, in previously
is not within a half mile feet of the boundaries of a historic property. E. WATER RESOURCE MANAGEMENT AND CONTROLS, when proposed activities substantially conform to the original footprint and/or performed in previously disturbed soils, including the area where the activity is staged. Canal Systems 1. Canal Systems 1. Canal Systems 2. Breakwaters, Seawalls, Revetments, and Berms 3. In-kind repair or replacement of breakwaters, seawalls, and revetments, provided the work occurs in previously disturbed soils. 3. Dams, Levees, and Floodwalls 3. Dams, Levees, and Floodwalls 1. In-kind repair of dams, levees, floodwalls and related features, including spillways, tide gates, and fuse plugs, provided the work occurs in previously disturbed soils. 4. Fish Hatcheries a. In-kind repair or replacement of fish hatcheries and fish ladders.	1720	developed urban complexes when the work does not require modification of
1723 1724 E. WATER RESOURCE MANAGEMENT AND CONTROLS, when proposed activities substantially conform to the original footprint and/or performed in previously disturbed soils, including the area where the activity is staged. 1727 1728 1. Canal Systems 1730 a. In-kind repairs or replacement to canal systems and associated elements. 1731 1732 2. Breakwaters, Seawalls, Revetments, and Berms 1733 a. In-kind repair or replacement of breakwaters, seawalls, and revetments, provided the work occurs in previously disturbed soils. 1736 1737 3. Dams, Levees, and Floodwalls 1738 a. In-kind repair of dams, levees, floodwalls and related features, including spillways, tide gates, and fuse plugs, provided the work occurs in previously disturbed soils. 1741 1742 4. Fish Hatcheries 1743 1744 a. In-kind repair or replacement of fish hatcheries and fish ladders.	1721	buildings/structures 45 years or older, occurs within previously disturbed soil, and
1723 1724 1725 1726 1726 1727 1727 1728 1. Canal Systems 1730	1722	is not within a half mile feet of the boundaries of a historic property.
substantially conform to the original footprint and/or performed in previously disturbed soils, including the area where the activity is staged. 1727 1728 1. Canal Systems 1729 1. Canal Systems 1730 a. In-kind repairs or replacement to canal systems and associated elements. 1731 1732 2. Breakwaters, Seawalls, Revetments, and Berms 1733 1734 a. In-kind repair or replacement of breakwaters, seawalls, and revetments, provided the work occurs in previously disturbed soils. 1736 1737 3. Dams, Levees, and Floodwalls 1738 a. In-kind repair of dams, levees, floodwalls and related features, including spillways, tide gates, and fuse plugs, provided the work occurs in previously disturbed soils. 1741 1742 4. Fish Hatcheries a. In-kind repair or replacement of fish hatcheries and fish ladders.	1723	
soils, including the area where the activity is staged. 1727 1728 1. Canal Systems 1. Canal Systems 1730 a. In-kind repairs or replacement to canal systems and associated elements. 1731 1732 2. Breakwaters, Seawalls, Revetments, and Berms 1733 a. In-kind repair or replacement of breakwaters, seawalls, and revetments, provided the work occurs in previously disturbed soils. 1736 1737 3. Dams, Levees, and Floodwalls 1738 a. In-kind repair of dams, levees, floodwalls and related features, including spillways, tide gates, and fuse plugs, provided the work occurs in previously disturbed soils. 1741 1742 4. Fish Hatcheries 1743 1744 a. In-kind repair or replacement of fish hatcheries and fish ladders.	1724	E. WATER RESOURCE MANAGEMENT AND CONTROLS, when proposed activities
1727 1728 1. Canal Systems 1729 2. In-kind repairs or replacement to canal systems and associated elements. 1731 1732 2. Breakwaters, Seawalls, Revetments, and Berms 1733 2. In-kind repair or replacement of breakwaters, seawalls, and revetments, provided the work occurs in previously disturbed soils. 1736 1737 3. Dams, Levees, and Floodwalls 1738 2. In-kind repair of dams, levees, floodwalls and related features, including spillways, tide gates, and fuse plugs, provided the work occurs in previously disturbed soils. 1741 1742 4. Fish Hatcheries 1743 1744 a. In-kind repair or replacement of fish hatcheries and fish ladders.	1725	substantially conform to the original footprint and/or performed in previously disturbed
1. Canal Systems 1729 1730 a. In-kind repairs or replacement to canal systems and associated elements. 1731 2. Breakwaters, Seawalls, Revetments, and Berms 1733 a. In-kind repair or replacement of breakwaters, seawalls, and revetments, provided the work occurs in previously disturbed soils. 1736 3. Dams, Levees, and Floodwalls 1738 a. In-kind repair of dams, levees, floodwalls and related features, including spillways, tide gates, and fuse plugs, provided the work occurs in previously disturbed soils. 4. Fish Hatcheries 1743 a. In-kind repair or replacement of fish hatcheries and fish ladders.	1726	soils, including the area where the activity is staged.
1730 a. In-kind repairs or replacement to canal systems and associated elements. 1731 1732 2. Breakwaters, Seawalls, Revetments, and Berms 1733 1734 a. In-kind repair or replacement of breakwaters, seawalls, and revetments, provided the work occurs in previously disturbed soils. 1736 1737 3. Dams, Levees, and Floodwalls 1738 1739 a. In-kind repair of dams, levees, floodwalls and related features, including spillways, tide gates, and fuse plugs, provided the work occurs in previously disturbed soils. 1741 1742 4. Fish Hatcheries 1743 1744 a. In-kind repair or replacement of fish hatcheries and fish ladders.	1727	
1730 a. In-kind repairs or replacement to canal systems and associated elements. 1731 1732 2. Breakwaters, Seawalls, Revetments, and Berms 1733 1734 a. In-kind repair or replacement of breakwaters, seawalls, and revetments, provided the work occurs in previously disturbed soils. 1736 1737 3. Dams, Levees, and Floodwalls 1738 1739 a. In-kind repair of dams, levees, floodwalls and related features, including spillways, tide gates, and fuse plugs, provided the work occurs in previously disturbed soils. 1741 1742 4. Fish Hatcheries 1743 1744 a. In-kind repair or replacement of fish hatcheries and fish ladders.	1728	1. Canal Systems
 Breakwaters, Seawalls, Revetments, and Berms In-kind repair or replacement of breakwaters, seawalls, and revetments, provided the work occurs in previously disturbed soils. Dams, Levees, and Floodwalls Breakwaters, Seawalls, and revetments, provided the work occurs in previously disturbed soils. Dams, Levees, and Floodwalls In-kind repair of dams, levees, floodwalls and related features, including spillways, tide gates, and fuse plugs, provided the work occurs in previously disturbed soils. Fish Hatcheries In-kind repair or replacement of fish hatcheries and fish ladders. 	1729	
 Breakwaters, Seawalls, Revetments, and Berms In-kind repair or replacement of breakwaters, seawalls, and revetments, provided the work occurs in previously disturbed soils. Dams, Levees, and Floodwalls Breakwaters, Seawalls, and revetments, provided the work occurs in previously disturbed soils. Dams, Levees, and Floodwalls In-kind repair of dams, levees, floodwalls and related features, including spillways, tide gates, and fuse plugs, provided the work occurs in previously disturbed soils. Fish Hatcheries In-kind repair or replacement of fish hatcheries and fish ladders. 	1730	 In-kind repairs or replacement to canal systems and associated elements.
a. In-kind repair or replacement of breakwaters, seawalls, and revetments, provided the work occurs in previously disturbed soils. Dams, Levees, and Floodwalls In-kind repair of dams, levees, floodwalls and related features, including spillways, tide gates, and fuse plugs, provided the work occurs in previously disturbed soils. Fish Hatcheries In-kind repair or replacement of fish hatcheries and fish ladders.	1731	The state of the s
a. In-kind repair or replacement of breakwaters, seawalls, and revetments, provided the work occurs in previously disturbed soils. 3. Dams, Levees, and Floodwalls 3. Dams, Levees, and Floodwalls a. In-kind repair of dams, levees, floodwalls and related features, including spillways, tide gates, and fuse plugs, provided the work occurs in previously disturbed soils. 4. Fish Hatcheries 4. Fish Hatcheries a. In-kind repair or replacement of fish hatcheries and fish ladders.	1732	2. Breakwaters, Seawalls, Revetments, and Berms
the work occurs in previously disturbed soils. 3. Dams, Levees, and Floodwalls 3. Dams, Levees, and Floodwalls 3. In-kind repair of dams, levees, floodwalls and related features, including spillways, tide gates, and fuse plugs, provided the work occurs in previously disturbed soils. 4. Fish Hatcheries 4. Fish Hatcheries a. In-kind repair or replacement of fish hatcheries and fish ladders.	1733	
the work occurs in previously disturbed soils. 1736 1737 3. Dams, Levees, and Floodwalls 1738 a. In-kind repair of dams, levees, floodwalls and related features, including spillways, tide gates, and fuse plugs, provided the work occurs in previously disturbed soils. 1741 1742 4. Fish Hatcheries a. In-kind repair or replacement of fish hatcheries and fish ladders.	1734	a. In-kind repair or replacement of breakwaters, seawalls, and revetments, provided
3. Dams, Levees, and Floodwalls 1738 a. In-kind repair of dams, levees, floodwalls and related features, including spillways, tide gates, and fuse plugs, provided the work occurs in previously disturbed soils. 1741 1742 4. Fish Hatcheries a. In-kind repair or replacement of fish hatcheries and fish ladders.	1735	
1738 1739 a. In-kind repair of dams, levees, floodwalls and related features, including spillways, tide gates, and fuse plugs, provided the work occurs in previously disturbed soils. 1741 1742 4. Fish Hatcheries 1743 1744 a. In-kind repair or replacement of fish hatcheries and fish ladders.	1736	2 4 4 4 4 4 4 4 4 4 4 4 4 4 4 4 4 4 4 4
a. In-kind repair of dams, levees, floodwalls and related features, including spillways, tide gates, and fuse plugs, provided the work occurs in previously disturbed soils. 4. Fish Hatcheries 1743 a. In-kind repair or replacement of fish hatcheries and fish ladders.	1737	3. Dams, Levees, and Floodwalls
1740 tide gates, and fuse plugs, provided the work occurs in previously disturbed soils. 1741 1742 4. Fish Hatcheries 1743 1744 a. In-kind repair or replacement of fish hatcheries and fish ladders.	1738	
1740 tide gates, and fuse plugs, provided the work occurs in previously disturbed soils. 1741 1742 4. Fish Hatcheries 1743 1744 a. In-kind repair or replacement of fish hatcheries and fish ladders.		a. In-kind repair of dams, levees, floodwalls and related features, including spillways,
1741 1742 4. Fish Hatcheries 1743 a. In-kind repair or replacement of fish hatcheries and fish ladders.	1740	
 1743 a. In-kind repair or replacement of fish hatcheries and fish ladders. 	1741	
 1743 a. In-kind repair or replacement of fish hatcheries and fish ladders. 	1742	4. Fish Hatcheries
	1744	 a. In-kind repair or replacement of fish hatcheries and fish ladders.
	1745	

1746
1747
1748
1749
1750

5. Waste-Water Treatment Lagoon Systems

 In-kind repair or replacement, or minor upgrades of waste-water treatment lagoon systems.

Appendix C: Treatment Measures

When avoidance or minimization of adverse effects is not appropriate, the following Treatment Measures are suggested for the resolution of adverse effects:

If Undertakings may or will result in adverse effects, FEMA, the Grantee(s), subgrantee, SHPO, and participating Tribes may develop a treatment measure plan that includes one or more of the following Treatment Measures, depending on the nature of historic properties affected and the severity of adverse effects. This Appendix may be amended in accordance with Stipulation IV.A.3 of this Agreement, Amendments.

A. Recordation

Digital Photography Package: Prior to project implementation, the designated responsible party shall oversee the successful delivery of a digital photography package prepared by staff or contractors meeting the Professional Qualifications for Architectural History, History, Architecture, or Historic Architecture, as appropriate. The digital photography package will meet the standards cited in the NPS' National Register of Historic Places Photographic Policy March 2010 or subsequent revisions (http://www.nps.gov/nr/publications/bulletins/photopolicy/index.htm).

a. The digital photography package shall include a comprehensive collection of photographs of both interior and exterior views showing representative spaces and details of significant architectural features and typical building materials. Exterior photographs shall include full oblique and contextual images of each elevation. Exterior views shall be keyed to a site plan while interior views shall be keyed to a floor plan of the building/structure. The photographs shall be indexed according to the date photographed, site number, site name, site address, direction, frame number, subject matter and photographer's name recorded on the reverse side in pencil.

b. The digital photography package shall include printed color copies of the digital photographs (on appropriate paper, per NPS Photographic Policy), a CD/DVD of the digital photographs, a completed state architectural inventory form, and a written site history of the historic property.

c. The designated responsible party shall submit the digital photography package to the SHPO and participating Tribes for review and approval. Once approved by the SHPO and participating Tribes, the designated responsible party shall submit a copy of the approved documentation to a state or local historical society, archive, and/or library for permanent retention.

- 35mm Black and White Photography Package: Prior to project implementation, the
 designated responsible party shall oversee the successful delivery of a 35 mm film
 black and white film photography package prepared by staff or contractors meeting the
 Secretary's Professional Qualifications for Architectural History, History,
 Architecture, or Historic Architecture, as appropriate.
 - a. The 35 mm film black and white film photography package shall include a comprehensive collection of photographs of both interior and exterior views showing representative spaces and details of significant architectural features and typical building materials. Exterior photographs shall include full oblique and contextual images of each elevation. Exterior views shall be keyed to a site plan while interior views shall be keyed to a floor plan of the building/structure. The photographs shall be indexed according to the date photographed, site number, site name, site address, direction, frame number, subject matter and photographer's name recorded on the reverse side in pencil.
 - b. The 35 mm film black and white film photography package shall include one (1) full set of 35mm film black and white photographs printed on acid free paper, the corresponding 35mm film negatives in acid free sleeves, a completed state architectural inventory form, and a written site history of the historic property.
 - c. The designated responsible party shall submit the 35 mm black and white film photography package the SHPO and/or participating Tribes for review and approval. Once approved by the SHPO and participating Tribes, the designated responsible party shall submit a copy of the approved documentation to a state or local historical society, archive, and/or library for permanent retention.
- 3. <u>Large Format Photography Package</u>: Prior to project implementation, the designated responsible party shall oversee the successful delivery of a large format photography package prepared by staff or contractors meeting the Secretary's Professional Qualifications for Architectural History, History, Architecture, or Historic Architecture, as appropriate.
 - a. The large format photography package shall include a comprehensive collection of photographs of both interior and exterior views showing representative spaces and details of significant architectural features and typical building materials. Exterior photographs shall include full oblique and contextual images of each elevation. Exterior views shall be keyed to a site plan while interior views shall be keyed to a floor plan of the building/structure. The photographs shall be indexed according to the date photographed, site number, site name, site address, direction, frame number, subject matter and photographer's name recorded on the reverse side in pencil.
 - b. The large format film photography package shall include one (1) full set of 4 x 5 or 5 x 7-inch photographs printed on acid free paper, the corresponding 4 x 5 or 5 x

SC HP PA Executed

7-inch negatives in acid free sleeves, a completed state architectural inventory form, and a written site history of the historic property.

c. The designated responsible party shall submit the large format film photography package to the SHPO and/or participating Tribes for review and approval. Once approved by the SHPO and/or participating Tribes, the designated responsible party shall submit __ copies of the approved documentation to a state or local historical society, archive, and/or library for permanent retention.

B. Public Interpretation

 Prior to project implementation, FEMA, the Grantee(s), and subgrantee shall work with the SHPO and/or participating Tribes to design an educational interpretive plan. The plan may include signs, displays, educational pamphlets, websites, workshops and other similar mechanisms to educate the public on historic properties within the local community, state, or region. Once an interpretive plan has been agreed to by the parties, SHPO and/or participating Tribes and the designated responsible party shall continue to consult throughout implementation of the plan until all agreed upon actions have been completed by the designated responsible party.

D. Historical Context Statements and Narratives

Prior to project implementation, FEMA, the Grantee(s), and subgrantee shall work with the SHPO and participating Tribes to determine the topic and framework of a historic context statement or narrative the designated responsible party shall be responsible for completing. The statement or narrative may focus on an individual property, a historic district, a set of related properties, or relevant themes as identified in the statewide preservation plan. Once the topic of the historic context statement or narrative has been agreed to, the designated responsible party shall continue to coordinate with the SHPO and participating Tribes through the drafting of the document and delivery of a final product. The designated responsible party shall use staff or contractors that meet the Secretary's Professional Qualifications for the appropriate discipline.

E. Oral History Documentation

Prior to project implementation, FEMA, the Grantee(s), and subgrantee shall work with the SHPO and/or participating Tribes to identify oral history documentation needs and agree upon a topic and list of interview candidates. Once the parameters of the oral history project have been agreed upon, the designated responsible party shall continue to coordinate with the SHPO and/or participating Tribes through the data collection, drafting of the document, and delivery of a final product. The designated responsible party shall use staff or contractors that meet the Secretary's Professional Qualifications for the appropriate discipline.

F. Historic Property Inventory

1883

Prior to project implementation, FEMA, the Grantee(s), and subgrantee shall work with the SHPO and/or participating Tribes to establish the appropriate level of effort to accomplish a historic property inventory. Efforts may be directed toward the resurvey of previously designated historic properties and/or districts which have undergone change or lack sufficient documentation, or the survey of new historic properties and/or districts that lack formal designation. Once the boundaries of the survey area have been agreed upon, the designated responsible party shall continue to coordinate with the SHPO and/or participating Tribes through the data collection process. The designated responsible party shall use SHPO and/or participating Tribes' standards for the survey of historic properties and SHPO and/or participating Tribes' forms as appropriate. The designated responsible party shall prepare a draft inventory report, according to SHPO and/or participating Tribes' templates and guidelines, and work with the SHPO and/or participating Tribes until a final property inventory is approved. The designated responsible party shall use staff or contractors that meet the Secretary's Professional Qualifications for the appropriate discipline.

1899 1900

G. National Register and National Historic Landmark Nominations

1901 1902

1903

1904

1905

1906

1907

1908

1909

1910

Prior to project implementation, FEMA, the Grantee(s), and subgrantee shall work with the SHPO and/or participating Tribes to identify the individual properties that would benefit from a completed National Register or National Historic Landmark nomination form. Once the parties have agreed to a property, the designated responsible party shall continue to coordinate with the SHPO and/or participating Tribes through the drafting of the nomination form. The SHPO and/or participating Tribes shall provide adequate guidance to the designated responsible party during the preparation of the nomination form and shall formally submit the final nomination to the Keeper for inclusion in the National Register. The designated responsible party shall use staff or contractors that meet the Secretary's Professional Qualifications for the appropriate discipline.

1911 1912

H. Geo-References of Historic Maps and Aerial Photographs

1913

1925

Prior to project implementation, FEMA, the Grantee(s), and subgrantee shall work with the SHPO and/or participating Tribes to identify the historic maps and/or aerial photographs for scanning and geo-referencing. Once a list of maps and/or aerial photographs have been agreed upon, the designated responsible party shall continue to coordinate with the SHPO and/or participating Tribes through the scanning and georeferencing process and shall submit drafts of paper maps and electronic files to the SHPO and/or participating Tribes for review. The final deliverable produced by the designated responsible party shall include a paper copy of each scanned image, a geo-referenced copy of each scanned image, and the metadata relating to both the original creation of the paper maps and the digitization process.

1926	Appendix D: Tribal Areas of Interest within the State of South Carolina
1927	
1928	Tribe Name
1929	Counties included within Area of Interest:
1930	
1931	Project Types of Interest:
1932	
1933	Any Excluded Project Types:
1934	1918 10 10 10 10 10 10 10 10 10 10 10 10 10
1935	Preferred Method of Communication
1936	

to

PROGRAMMATIC AGREEMENT AMONG THE FEDERAL EMERGENCY MANAGEMENT AGENCY, THE SOUTH CAROLINA STATE HISTORIC PRESERVATION OFFICER, THE SOUTH CAROLINA EMERGENCY MANAGEMENT DIVISION, AND TRIBES PARTICIPATING AS INVITED SIGNATORIES to include

PARTICIPATING SOUTH CAROLINA UNITS OF GENERAL LOCAL GOVERNMENT

WHEREAS, FEMA makes assistance available to States, Commonwealths, communities, Federally recognized Indian Tribes (Tribes) and other eligible entities through programs (Programs) set forth in Appendix A, pursuant to the Homeland Security Act of 2002, Pub. L. No. 107-296 (2002) (codified as amended at 6 U.S.C. § 101 et seq.); Robert T. Stafford Disaster Relief and Emergency Assistance Act, Pub. L. No. 93-288 (1974) (codified as amended at 42 U.S.C. § 5121 et seq., (Stafford Act); the National Flood Insurance Act of 1968, Pub. L. No. 90-448 (1968) (as amended); the National Flood Insurance Reform Act of 1994, Pub. L. No. 103-325 (1994) (as amended); the Post-Katrina Emergency Management Reform Act of 2006, Pub. L. No. 109-295 (2006) (as amended); implementing regulations contained in Title 44 of the Code of Federal Regulations (CFR), Executive Order 13407 (2006), and such other acts, executive orders, implementing regulations, or Congressionally authorized programs as are enacted from time to time; and

WHEREAS, FEMA has developed a Prototype Programmatic Agreement (FEMA Prototype Agreement) pursuant to 36 CFR § 800.14(b)(4) in consultation with the ACHP and NCSHPO to serve as a basis for negotiation of a State/Tribal specific Programmatic Agreement with the SHPO, State/Tribal Emergency Management Agency, and/or participating Tribe(s); and

WHEREAS, FEMA consulted with the South Carolina State Historic Preservation Officer (SHPO), the South Carolina Emergency Management Division (SCEM) the Catawba Indian Nation, and the United Keetoowah Band of Cherokee Indians to adopt and execute the FEMA Prototype Agreement for its Programs in South Carolina, and the South Carolina State specific Agreement (Agreement) was executed on October 16, 2014; and

WHEREAS, under the Disaster Relief Appropriations Act of 2013 (Public Law 113-2, January 29, 2013), and other Congressionally authorized programs as are enacted from time to time, the U.S. Department of Housing and Urban Development (HUD) allocates Community Development Block Grant- Disaster Recovery (CDBG-DR) funds for disaster recovery activities similar to the activities covered by the Agreement; and

WHEREAS, the South Carolina Disaster Recovery Office (SCDRO) and participating units of general local government have assumed HUD's environmental review responsibilities as Responsible Entities and are responsible for environmental review, decision-making and action, pursuant to Section 104(g) of the Housing and Community Development Act of 1974 and 24

CFR Part 58, and propose to administer Community Development Block Grant – Disaster Recovery (CDBG-DR) funds pursuant to the Transportation, Housing and Urban Development, and Related Agencies Appropriations Act, 2016 and other Congressionally authorized programs as are enacted from time to time:

WHEREAS, Stipulation I.A.6. of the Agreement allows other Federal agencies, including state and local governments acting as Responsible Entities for CDBG-DR funds, to fulfill their Section 106 responsibilities for those types of activities covered under the terms of the Agreement by accepting and complying with the terms of the Agreement and executing this Addendum; and

WHEREAS, SCDRO and participating units of general local government will ensure that staff who meet the Secretary's Professional Qualification Standards will review Second Tier projects in accordance with Appendix B of the Agreement and will provide resumes of such staff to the signatories to this Addendum; and

NOW, THEREFORE, SCDRO and participating units of general local government agree to assume the federal agency role and accept the terms and conditions of the Agreement and subsequent amendments, as appropriate under HUD's authorizing legislation and regulations, and thereby take into account the effect of its undertakings and satisfy its Section 106 responsibilities for the CDBG-DR program for activities in their jurisdictions in South Carolina.

DURATION AND EXTENSION, This Addendum to the Agreement will remain in effect for currently open disaster declarations and subsequent disaster declarations in the state of South Carolina; however, the Addendum will not exceed the expiration date of the Agreement. Signatories may collectively agree to extend this Addendum to cover additional calendar years provided that the Agreement is also extended.

EXECUTION AND IMPLEMENTATION, of this Addendum to the Agreement evidences that SCDRO and participating units of general local government have taken into account the effects of their undertakings on historic properties, and that through the execution of this Addendum and implementation of the Agreement, SCDRO and participating units of general local government will satisfy their responsibilities under Section 106 of the National Historic Preservation Act and its implementing regulations for the referenced CDBG-DR program for activities in their jurisdictions in South Carolina. This Addendum may be executed in counterparts, with separate signature pages. Units of general local government may decide to participate and execute the Addendum at any time during the term of the Addendum.

to

PROGRAMMATIC AGREEMENT AMONG
THE FEDERAL EMERGENCY MANAGEMENT AGENCY,
THE SOUTH CAROLINA STATE HISTORIC PRESERVATION OFFICER,
THE SOUTH CAROLINA EMERGENCY MANAGEMENT DIVISION, AND
TRIBES PARTICIPATING AS INVITED SIGNATORIES

to include
THE SOUTH CAROLINA DISASTER RECOVERY OFFICE and
PARTICIPATING SOUTH CAROLINA UNITS OF GENERAL LOCAL
GOVERNMENT

SIGNATORY PARTIES:

FEDERAL EMERGENCY MANAGEMENT AGENCY

Regional Administrator

Graeia B. Szczech

Region IV

PROGRAMMATIC AGREEMENT AMONG
THE FEDERAL EMERGENCY MANAGEMENT AGENCY,
THE SOUTH CAROLINA STATE HISTORIC PRESERVATION OFFICER,
THE SOUTH CAROLINA EMERGENCY MANAGEMENT DIVISION, AND
TRIBES PARTICIPATING AS INVITED SIGNATORIES
to include

THE SOUTH CAROLINA DISASTER RECOVERY OFFICE and PARTICIPATING SOUTH CAROLINA UNITS OF GENERAL LOCAL GOVERNMENT

SIGNATORY PARTIES:

SOUTH CAROLINA STATE HISTORIC PRESERVATION OFFICER

W. Eric Emerson, Ph.D.

State Historic Preservation Officer

to

PROGRAMMATIC AGREEMENT AMONG
THE FEDERAL EMERGENCY MANAGEMENT AGENCY,
THE SOUTH CAROLINA STATE HISTORIC PRESERVATION OFFICER,
THE SOUTH CAROLINA EMERGENCY MANAGEMENT DIVISION, AND
TRIBES PARTICIPATING AS INVITED SIGNATORIES

to include

THE SOUTH CAROLINA DISASTER RECOVERY OFFICE and PARTICIPATING SOUTH CAROLINA UNITS OF GENERAL LOCAL GOVERNMENT

SIGNATORY PARTIES:

Director

SOUTH CAROLINA EMERGENCY MANAGEMENT DIVISION

Kim Stenson

Date: 4 MW 16

to

PROGRAMMATIC AGREEMENT AMONG
THE FEDERAL EMERGENCY MANAGEMENT AGENCY,
THE SOUTH CAROLINA STATE HISTORIC PRESERVATION OFFICER,
THE SOUTH CAROLINA EMERGENCY MANAGEMENT DIVISION, AND
TRIBES PARTICIPATING AS INVITED SIGNATORIES
to include

THE SOUTH CAROLINA DISASTER RECOVERY OFFICE and PARTICIPATING SOUTH CAROLINA UNITS OF GENERAL LOCAL GOVERNMENT

INVITED SIGNATORIES:

UNITED KEETOOWAH BA	ND OF CHEROKEE INDIANS	
	Date:	
George Wickliffe		
Chief		

to

PROGRAMMATIC AGREEMENT AMONG
THE FEDERAL EMERGENCY MANAGEMENT AGENCY,
THE SOUTH CAROLINA STATE HISTORIC PRESERVATION OFFICER,
THE SOUTH CAROLINA EMERGENCY MANAGEMENT DIVISION, AND
TRIBES PARTICIPATING AS INVITED SIGNATORIES

to include

THE SOUTH CAROLINA DISASTER RECOVERY OFFICE and PARTICIPATING SOUTH CAROLINA UNITS OF GENERAL LOCAL GOVERNMENT

INVITED SIGNATORIES:		
CATAWBA INDIAN NATION		
William Harris	Date:	
Chief		
Wenonah Haire	Date:	

Tribal Historic Preservation Officer

to

PROGRAMMATIC AGREEMENT AMONG
THE FEDERAL EMERGENCY MANAGEMENT AGENCY,
THE SOUTH CAROLINA STATE HISTORIC PRESERVATION OFFICER,
THE SOUTH CAROLINA EMERGENCY MANAGEMENT DIVISION, AND
TRIBES PARTICIPATING AS INVITED SIGNATORIES

to include
THE SOUTH CAROLINA DISASTER RECOVERY OFFICE and
PARTICIPATING SOUTH CAROLINA UNITS OF GENERAL LOCAL
GOVERNMENT

PARTICIPATING UNITS OF GENERAL LOCAL GOVERNMENT

[City/County]		
[name]	Date:	
[name] [title]		

to

PROGRAMMATIC AGREEMENT AMONG
THE FEDERAL EMERGENCY MANAGEMENT AGENCY,
THE SOUTH CAROLINA STATE HISTORIC PRESERVATION OFFICER,
THE SOUTH CAROLINA EMERGENCY MANAGEMENT DIVISION, AND
TRIBES PARTICIPATING AS INVITED SIGNATORIES

to include
THE SOUTH CAROLINA DISASTER RECOVERY OFFICE and
PARTICIPATING SOUTH CAROLINA UNITS OF GENERAL LOCAL
GOVERNMENT

Date: 11-16-16

SOUTH CAROLINA DISASTER RECOVERY OFFICE

Alan D. Young

Director of Grants and Incentives South Carolina Department of Commerce

K. Noise Abatement and Control

Noise Control Act of 1972, as amended by the Quiet Communities Act of 1978; 24 CFR Part 51 Subpart B

Regulatory Agencies Consulted

All agency coordination will be made on a case-by-case basis.

Regulatory Background and Broad Review Determination

The Noise Control Act of 1972 regulates noise to protect people from negative health and welfare effects resulting from noise pollution in the environment. HUD's noise standards may be found in 24 CFR Part 51, Subpart B. Consideration of noise applies to the acquisition of undeveloped land and existing development as well – where these activities result in a new noise-sensitive land use. For proposed new construction in high noise areas, the project must incorporate noise mitigation features.

HUD has determined that noise abatement and control is not applicable to a disaster recovery program which meets the definition under 24 CFR 51.101(a)(3): "The policy does not apply to...any action or emergency assistance under disaster assistance provisions or appropriations which are provided to save lives, protect property, protect public health and safety, remove debris and wreckage, or assistance that has the effect of restoring facilities substantially as they existed prior to the disaster."

Rehabilitation, reconstruction, and replacement (Proposed Actions 1-6) fit this definition and will not require further review. Although relocated replacement MHUs may be in a 'new' location, per program requirements, the home must be placed on an existing residentially developed MHU lot –thus the 'new' location is actually a previously existing noise-sensitive (residential) land use, and also fits the definition above.

Additionally, acquisition / buyout (Proposed Action 7) involves demolition and conversion to greenspace in perpetuity, which will not result in a noise-sensitive land use.

The review for Noise is concluded at the Tier I Broad Environmental Review level.

Site Specific Review Process

HUD's noise regulations do not apply to projects involving reconstruction, rehabilitation, or replacement of housing for the purpose of restoring facilities substantially as existed prior to the disaster, and projects that will not result in a new noise-sensitive land use. The Tier II Site-Specific Review Checklist will document that the review was concluded at the Tier I level.

L. Sole Source Aquifers

Safe Drinking Water Act of 1974, as amended, particularly section 1424(e); 40 CFR 149

Regulatory Agencies Consulted

No agencies were consulted.

Regulatory Background and Broad Review Determination

Aquifers and surface water are drinking water systems that may be impacted by development. The Safe Drinking Water Act of 1974 requires protection of drinking water systems that are the sole or principal drinking water source for an area and which, if contaminated, would create a significant hazard to public health.

Sole Source Aquifer designations are one tool to protect drinking water supplies in areas where alternatives to the groundwater resource are few, cost-prohibitive, or nonexistent. The designation protects an area's ground water resource by requiring U.S. Environmental Protection Agency (EPA) review of any proposed projects within the designated area that are receiving federal financial assistance. All proposed projects receiving federal funds are subject to review to ensure they do not endanger the water source.

Only new construction and conversion activities are subject to review for Sole Source Aquifers (SSA).

A review of the EPA regional Sole Source Aquifer (SSA) maps determined that the project area is not within the boundaries of a designated SSA. There are no sole source aquifers located in South Carolina. The nearest aquifers are the Volusia-Floridan Aquifer in Florida and the Columbia and Yorktown-Eastover Multi-Aquifer System in the northeast (see Map L-1). The review for SSA is concluded at the Tier I Broad Environmental Review level.

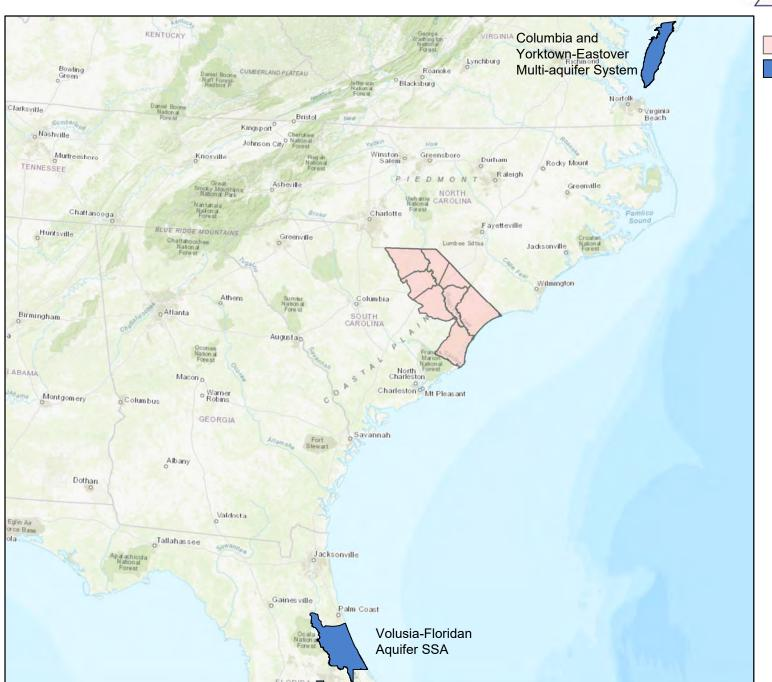
Site Specific Review Process

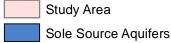
There are no sole source aquifers in South Carolina. The Tier II Site-Specific Review Checklist will document that the review was concluded at the Tier I level.

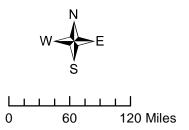
Map L-1. Sole Source Aquifers Hurricane Florence Single-Family Housing Program











Sources: Aquifer data obtained from the Environmental Protection Agency's GIS Portal; ESRI Imagery Basemap service.

M. Wetlands and Surface Waters Protection

Executive Order 11990 (particularly sections 2 and 5), and Clean Water Act Compliance (33 CFR 320 - 330)

Regulatory Agencies Consulted

U.S. Army Corps of Engineers Charleston District OfficeCharleston Ecological Services Field OfficeSC Department of Health and Environmental Control, Bureau of Water, Division of Water Quality

Regulatory Background and Broad Review Determination

Executive Order (EO) 11990 was issued "to avoid to the extent possible the long- and short-term adverse impacts associated with wetlands as defined at Section 6(e) and to avoid direct or indirect support of new construction (draining, dredging, channelizing, filling, diking, impounding, and related activities or placement of any buildings or facilities) in wetlands wherever there is a practicable alternative." In addition to compliance with EO 11990, project activities located within wetlands or with surface waters (e.g., creeks, lake shores or coastline) may also be subject to permitting under Sections 401 and 404 of the Clean Water Act (CWA).

Sections 401 and 404 provide the USACE with the authority to permit or deny placement of dredge or fill material in waters of the U.S. (see https://www.epa.gov/wotus-rule). Examples of fill include, but are not limited to: rock, sand, soil, clay, plastics, construction debris, wood, overburden from excavation activities, and materials used to create any building or infrastructure within a water of the U.S. designated water or wetland. All activities will be located on lands privately owned by the applicant and Sections 10 and 14 (also Section 408) of the Rivers and Harbor Act will not apply.

Table M-1. South Carolina Wetlands

Wetland Type	Acres	Sq. Miles	%
Coastal Wetland	450,000	703	10%
Freshwater Wetland	4,050,000	6,328	90%
Total	4,500,000	7,031	100%

According to the State Wetland Protection state profile for South Carolina (2008), there are approximately 4.5 million acres (over 7,000 square miles) of wetlands in South Carolina (see Table M-1). This means that wetlands account for about 23% of the land area in South Carolina! Based on a review of the National Wetlands Inventory data, there are wetlands throughout the program area and it is assumed that at least some of the proposed project sites will intersect with NWI-mapped wetlands (see Maps M-1 and M-2). Projects that involve new construction (as defined in Executive Order 11990), expansion of a building's footprint, or ground disturbance in a wetland (per NWI and verified by site reconnaissance and the presence of wetland indicators) are required to obtain any necessary permits as required by the Corps and are subject to

processing under 24 CFR 55.20 (unless an exemption applies). Letters were sent to the U.S. Army Corps of Engineers Charleston District Office, the Charleston Ecological Services Field Office and the SC Department of Health and Environmental Control, Bureau of Water, Division of Water Quality on January 26, 2021, seeking comments regarding project compliance for activities related to Hurricanes Matthew and Florence (see Exhibits M-1, M-2 and M-3, respectively). The director of the Water Quality Division acknowledged receipt of the letter, forwarding it to the individual responsible for handling such requests for the agency; however, no substantive responses were received.

Site Specific Review Process

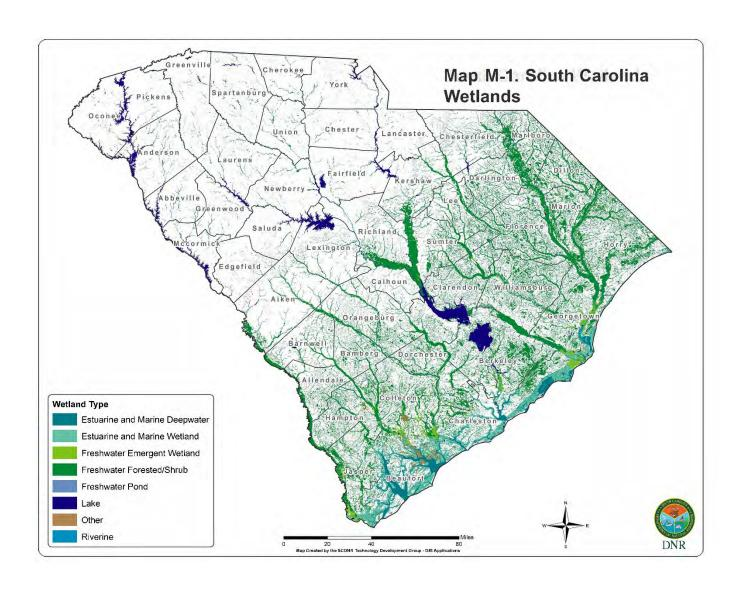
All projects that involve new construction (as defined in Executive Order 11990), expansion of a building's footprint, or ground disturbance will be evaluated to determine if the project site is located in or adjacent to a wetland (per NWI and verified by site reconnaissance and the presence of wetland indicators) or waterbody.

If there is no evidence that project construction activities could impact a water / wetland feature, then the review will be complete. The finding will be noted in the project file and documented through appropriate notes, maps and photographs.

If the desktop review, site inspection, agency coordination and/or aquatic features delineation study ascertain that a jurisdictional water / wetland is present or adjacent to the proposed construction work area then this finding will be recorded through a memorandum or letter report from a professional ecologist. This document will provide, where feasible, recommendations that present practical mitigation actions that could avoid or minimize potential adverse impacts to the aquatic feature.

If the option is feasible the applicant may be asked to move the program activity to another location that is confirmed to be outside all wetlands / waters of the US. If this option is not feasible then the document and site recommendations will be submitted to the USACE for review and comment. If approved by the USACE then the applicant will be informed of the mitigation requirements. As required by the USACE, on a case-by-case basis, the 8-Step process outlined at 24 CFR 55.20 with modifications necessary for compliance with Sections 2 and 5 of EO 11990, will be performed. Included in the ERR will be any compliance requirements to meet USACE permit needs.

All relevant findings for each application will be documented on the Tier II Site-Specific Review Checklist and kept on file in the final ERR.



Map M-2. National Wetlands Inventory - Marlboro County Hurricane Florence Single-Family Housing Program



7 Miles

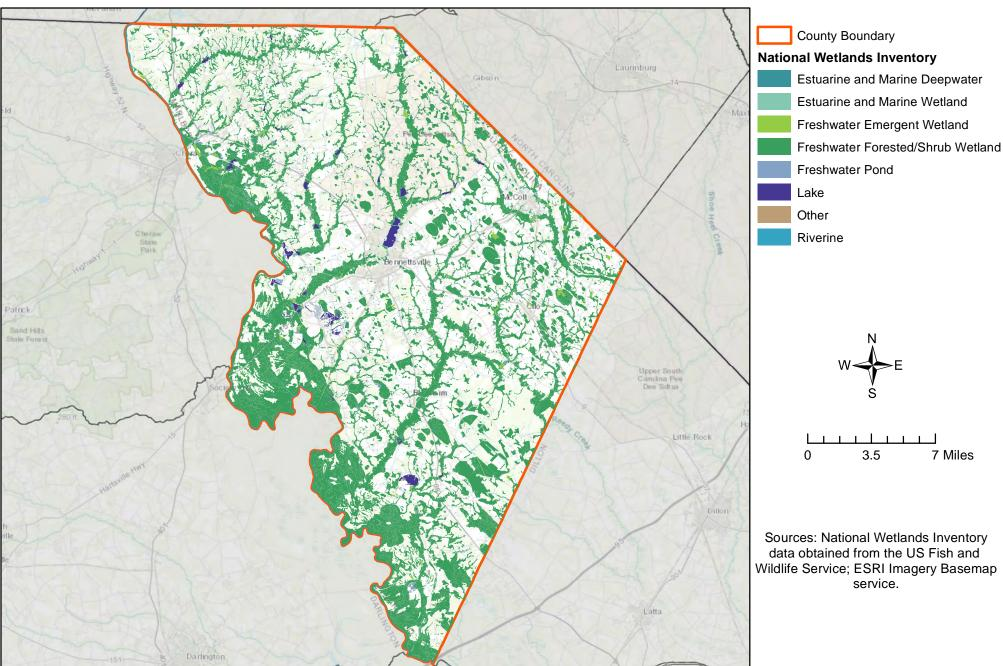


Exhibit M-1. Letter to U.S. Army Corps of Engineers Charleston District Office



South Carolina Disaster Recovery Office Office of Resillence Benjamin I. Duncan II, Program Director 632 Rosewood Drive Columbia, South Carolina 29201 803.896.4068

803.771.2887 Fax

Date: January 26, 2021

To: Charleston District Office U.S. Army Corps of Engineers

> 69 Haloed Avenue Charleston, SC 29403

Re: South Carolina Office of Resilience, Disaster Recovery Office (SCDRO) Hurricane Florence

Single-Family Housing Program

Dear Charleston District Office:

The State of South Carolina received a Community Development Block Grant Disaster Recovery (CDBG-DR) allocation from Housing and Urban Development (HUD), under the 2018 and 2019 Supplemental Appropriations for Disaster Relief Acts in response to Hurricane Florence. In September 2018, South Carolina was impacted by hurricane storm surge, high winds, tornados and flash flooding from Hurricane Florence as it made landfall near Wrightsville Beach, North Carolina Sept. 14, 2018 as a Category 1 hurricane. After landfall, Florence stalled briefly and then began a slow southwestward track over South Carolina as it weakened to a tropical storm, bringing tropical storm force wind gusts and heavy rains to eastern parts of the state. Nearly half of the state of South Carolina experienced prolonged power outages, flooding and other obstacles in the days and weeks that followed Hurricane Florence; however, the storm's impacts were most acutely felt east of Interstate 95 and north of Interstate 26, where significant flooding, hurricane force winds, tornadoes and coastal storm surges claimed four lives and caused extensive damage to infrastructure, homes, and businesses; resulting in eight (8) counties being eligible for Individual Assistance under the Presidential disaster declaration FEMA DR-4394 issued September 16, 2018. To assist the most vulnerable populations in their recovery efforts, the State has developed a housing program to meet the housing needs as identified through the unmet needs assessment and is proposing to use CDBG-DR funds to implement the Hurricane Florence Single-Family Housing Program.

The South Carolina Office of Resilience, Disaster Recovery Office (SCDRO) is the responsible entity for completing the federally required environmental review in accordance with 24 CFR Part 58. To that end, SCDRO is preparing a Tiered Environmental Review in accordance with the National Environmental Policy Act (NEPA) requirements, and as a means of establishing and documenting the process that will be utilized to conduct site-specific environmental reviews, as individual project locations are identified. Pursuant to this process, we are notifying your agency of the intended purpose and proposed activities to be undertaken by the Hurricane Florence Single-Family Housing Program, so that you may review and provide feedback on the process SCDRO is proposing to meet Executive Order 11990 (sections 2 and 5) and Clean Water Act Compliance (33 CFR 320-330) standards/requirements.

The Housing Program's goal is to provide housing that is safe, sanitary and secure. SCDRO will accomplish this goal through the housing program, focusing on single family home repair / rehabilitation of stick-built and manufactured housing units, reconstruction of stick-built homes, replacement of manufactured homes, and strategic buyouts (further described below). SCDRO will prioritize assistance based on social vulnerability factors as outlined in the South Carolina Hurricane Florence Action Plan. The Program will assist owners of single-family properties in the eight (8) disaster declared counties: Chesterfield, Darlington, Dillon, Florence, Georgetown, Horry, Marlboro and Marion. While the program strives to fund as many eligible projects as funding will allow, current estimates indicate that the program will fund approximately 500 single-family repair / replacement / reconstruction projects, 15 rental repair projects and 50 homeowner buyouts across all eight (8) counties.

Housing Program Activities'8

- 1. Repair/Rehabilitation of existing single-family housing (stick-built or manufactured)
- 2. Replacement of damaged Manufactured Housing Units (MHUs) deemed unrepairable
- 3. Reconstruction of stick-built single-family homes deemed unrepairable
- 4. Limited Relocation Assistance (to be considered on a case-by-case basis)
- 5. Repair of stick-built single-family (1-4 unit) rental properties
- Acquisition/Buyout and conversion to green space

*During the execution of these activities, as needed and appropriate, there will be the identification of opportunities for mitigation enhancement measures, improvement of resilience, ancillary improvements such as elevation and access ramps, and assistance to applicants in completing program applications.

For the purposes of performing the required CDBG-DR environmental review, each single-family project (program activity) will be categorized as one of the following Proposed Actions:

Proposed Action 1: 'Rehabilitation' - Repair / rehabilitation of an existing stick-built, single-family structure (rental or owner-occupied) on a previously disturbed parcel. All activities will be limited to the existing footprint of the extant structure and associated utilities.

Proposed Action 2: 'Rehabilitation and Elevation' – Repair / rehabilitation and elevation of an existing stick-built, single-family structure on a previously disturbed parcel, as required by NFIP and program guidelines.

Proposed Action 3: 'MHU Replacement' – Replacement of an existing manufactured home on a previously disturbed parcel. MHU will be demolished/removed and a new MHU installed in the same location, within the disturbed area associated with the damaged structure.

Proposed Action 4: 'MHU Replacement and Elevation' – Replacement and elevation/structural reinforcement of an existing manufactured home on a previously disturbed parcel. MHU will be demolished/removed and a new MHU installed in the same location, within the disturbed area associated with the damaged structure. The new MHU will be elevated and/or installed with appropriate structural reinforcement, as required by NFIP and program guidelines.

Proposed Action 5: 'Stick-Built Reconstruction' – Reconstruction of an existing stick-built, single-family structure on a previously disturbed parcel. The damaged structure will be demolished, and a new structure will be constructed in the same location, within the disturbed area of the parcel associated with the damaged structure.

Proposed Action 6: 'Stick-Built Reconstruction and Elevation' – Reconstruction and elevation of an existing stick-built, single-family structure on a previously disturbed parcel. As required by NFIP or program guidelines, the new structure may be elevated. The damaged structure will be demolished, and a new elevated structure will be constructed in the same location, within the disturbed area of the parcel associated with the damaged structure. The structure will be elevated in accordance with NFIP and program guidelines.

Proposed Action 7: 'Acquisition/Buyout' – Acquisition/Buyout of damaged single-family properties within the 100-year floodplain. Once acquired and once all utilities have been secured, damaged structure(s) will be demolished, and the site will be cleared of all debris. Properties will then be converted to green space in perpetuity. This activity will be limited to properties located in the most impacted and distressed counties: Dillon, Horry, and Marion.

Review Process

All projects that involve new construction (as defined in Executive Order 11990), expansion of a building's footprint, or ground disturbance will be evaluated to determine if the project site is located in or adjacent to a wetland (per NWI and verified by site reconnaissance and the presence of wetland indicators) or waterbody. If there is no evidence that project construction activities could impact a water / wetland feature, then the review will be complete. The finding will be noted in the project file and documented through appropriate notes, maps and photographs. If the desktop review, site inspection, agency coordination and/or aquatic features delineation study ascertain that a jurisdictional water / wetland is present or adjacent to the proposed construction work area then this

finding will be recorded through a memorandum or letter report from a professional ecologist. This document will provide, where feasible, recommendations that present practical mitigation actions that could avoid or minimize potential adverse impacts to the aquatic feature. If the option is feasible, the applicant may be asked to move the program activity to another location that is confirmed to be outside all wetlands / waters of the US. If this option is not feasible, then the document and site recommendations will be submitted to the USACE for review and comment. If approved by the USACE, then the applicant will be informed of the mitigation requirements. As required by the USACE, on a case-by-case basis, the 8-Step process outlined at 24 CFR 55.20 with modifications necessary for compliance with Sections 2 and 5 of EO 11990, will be performed. Included in the ERR will be any compliance requirements to meet USACE permit needs. All relevant findings for each application will be documented on the Tier II Site-Specific Review Checklist and kept on file in the final ERR.

To expedite environmental review while complying with Part 58 and other applicable laws and regulations, we appreciate your feedback or concurrence with the proposed approach as outlined above. I am available at your convenience should you have any questions or require additional information at 803-822-9580 or eric.fosmire@admin.sc.gov.

Sincerely,

Eric Fosmire

Legal Director, South Carolina Disaster Recovery Office

The South Carolina Office of Resilience 632 Rosewood Drive, Columbia, SC 29201

CC: Benjamin I. Duncan II, SCDRO Karyn Desselle, HORNE LLP Lauren Poche, HORNE LLP Daniel Paul, HORNE LLP

Exhibit M-2. Letter to Charleston Ecological Services Field Office



South Carolina Disaster Recovery Office Office of Resilience

Benjamin I, Duncan II, Program Director 632 Rosewood Drive Columbia, South Carolina 29201 803.896.4068 803.771.2887 Fax

Date: January 26, 2021

To: Mr. Tom McCoy, Field Supervisor

Charleston Ecological Services Field Office 176 Croghan Spur Road, Suite 200

Charleston, SC 29407

Re: South Carolina Office of Resilience, Disaster Recovery Office (SCDRO) Hurricane Florence

Single-Family Housing Program

Dear Mr. McCoy:

The State of South Carolina received a Community Development Block Grant Disaster Recovery (CDBG-DR) allocation from Housing and Urban Development (HUD), under the 2018 and 2019 Supplemental Appropriations for Disaster Relief Acts in response to Hurricane Florence. In September 2018, South Carolina was impacted by hurricane storm surge, high winds, tornados and flash flooding from Hurricane Florence as it made landfall near Wrightsville Beach, North Carolina Sept. 14, 2018 as a Category 1 hurricane. After landfall, Florence stalled briefly and then began a slow southwestward track over South Carolina as it weakened to a tropical storm, bringing tropical storm force wind gusts and heavy rains to eastern parts of the state. Nearly half of the state of South Carolina experienced prolonged power outages, flooding and other obstacles in the days and weeks that followed Hurricane Florence; however, the storm's impacts were most acutely felt east of Interstate 95 and north of Interstate 26, where significant flooding, hurricane force winds, tornadoes and coastal storm surges claimed four lives and caused extensive damage to infrastructure, homes, and businesses; resulting in eight (8) counties being eligible for Individual Assistance under the Presidential disaster declaration FEMA DR-4394 issued September 16, 2018. To assist the most vulnerable populations in their recovery efforts, the State has developed a housing program to meet the housing needs as identified through the unmet needs assessment and is proposing to use CDBG-DR funds to implement the Hurricane Florence Single-Family Housing Program.

The South Carolina Office of Resilience, Disaster Recovery Office (SCDRO) is the responsible entity for completing the federally required environmental review in accordance with 24 CFR Part 58. To that end, SCDRO is preparing a Tiered Environmental Review in accordance with the National Environmental Policy Act (NEPA) requirements, and as a means of establishing and documenting the process that will be utilized to conduct site-specific environmental reviews, as individual project locations are identified. Pursuant to this process, we are notifying your agency of the intended purpose and proposed activities to be undertaken by the Hurricane Florence Single-Family Housing Program, so that you may review and provide feedback on the process SCDRO is proposing to meet Executive Order 11990 (sections 2 and 5) and Clean Water Act Compliance (33 CFR 320-330) standards/requirements.

The Housing Program's goal is to provide housing that is safe, sanitary and secure. SCDRO will accomplish this goal through the housing program, focusing on single family home repair / rehabilitation of stick-built and manufactured housing units, reconstruction of stick-built homes, replacement of manufactured homes, and strategic buyouts (further described below). SCDRO will prioritize assistance based on social vulnerability factors as outlined in the South Carolina Hurricane Florence Action Plan. The Program will assist owners of single-family properties in the eight (8) disaster declared counties: Chesterfield, Darlington, Dillon, Florence, Georgetown, Horry, Marlboro and Marion. While the program strives to fund as many eligible projects as funding will allow, current estimates indicate that the program will fund approximately 500 single-family repair / replacement / reconstruction projects, 15 rental repair projects and 50 homeowner buyouts across all eight (8) counties.

Housing Program Activities*

- 1. Repair/Rehabilitation of existing single-family housing (stick-built or manufactured)
- 2. Replacement of damaged Manufactured Housing Units (MHUs) deemed unrepairable
- 3. Reconstruction of stick-built single-family homes deemed unrepairable
- 4. Limited Relocation Assistance (to be considered on a case-by-case basis)
- 5. Repair of stick-built single-family (1-4 unit) rental properties
- 6. Acquisition/Buyout and conversion to green space

*During the execution of these activities, as needed and appropriate, there will be the identification of opportunities for mitigation enhancement measures, improvement of resilience, ancillary improvements such as elevation and access ramps, and assistance to applicants in completing program applications.

For the purposes of performing the required CDBG-DR environmental review, each single-family project (program activity) will be categorized as one of the following Proposed Actions:

Proposed Action 1: 'Rehabilitation' - Repair / rehabilitation of an existing stick-built, single-family structure (rental or owner-occupied) on a previously disturbed parcel. All activities will be limited to the existing footprint of the extant structure and associated utilities.

Proposed Action 2: 'Rehabilitation and Elevation' – Repair / rehabilitation and elevation of an existing stick-built, single-family structure on a previously disturbed parcel, as required by NFIP and program guidelines.

Proposed Action 3: 'MHU Replacement' – Replacement of an existing manufactured home on a previously disturbed parcel. MHU will be demolished/removed and a new MHU installed in the same location, within the disturbed area associated with the damaged structure.

Proposed Action 4: 'MHU Replacement and Elevation' – Replacement and elevation/structural reinforcement of an existing manufactured home on a previously disturbed parcel. MHU will be demolished/removed and a new MHU installed in the same location, within the disturbed area associated with the damaged structure. The new MHU will be elevated and/or installed with appropriate structural reinforcement, as required by NFIP and program guidelines.

Proposed Action 5: 'Stick-Built Reconstruction' — Reconstruction of an existing stick-built, single-family structure on a previously disturbed parcel. The damaged structure will be demolished, and a new structure will be constructed in the same location, within the disturbed area of the parcel associated with the damaged structure.

Proposed Action 6: 'Stick-Built Reconstruction and Elevation' – Reconstruction and elevation of an existing stick-built, single-family structure on a previously disturbed parcel. As required by NFIP or program guidelines, the new structure may be elevated. The damaged structure will be demolished, and a new elevated structure will be constructed in the same location, within the disturbed area of the parcel associated with the damaged structure. The structure will be elevated in accordance with NFIP and program guidelines.

Proposed Action 7: 'Acquisition/Buyout' – Acquisition/Buyout of damaged single-family properties within the 100-year floodplain. Once acquired and once all utilities have been secured, damaged structure(s) will be demolished, and the site will be cleared of all debris. Properties will then be converted to green space in perpetuity. This activity will be limited to properties located in the most impacted and distressed counties: Dillon, Horry, and Marion.

Review Process

All projects that involve new construction (as defined in Executive Order 11990), expansion of a building's footprint, or ground disturbance will be evaluated to determine if the project site is located in or adjacent to a wetland (per NWI and verified by site reconnaissance and the presence of wetland indicators) or waterbody. If there is no evidence that project construction activities could impact a water / wetland feature, then the review will be complete. The finding will be noted in the project file and documented through appropriate notes, maps and photographs. If the desktop review, site inspection, agency coordination and/or aquatic features delineation study

ascertain that a jurisdictional water / wetland is present or adjacent to the proposed construction work area then this finding will be recorded through a memorandum or letter report from a professional ecologist. This document will provide, where feasible, recommendations that present practical mitigation actions that could avoid or minimize potential adverse impacts to the aquatic feature. If the option is feasible, the applicant may be asked to move the program activity to another location that is confirmed to be outside all wetlands / waters of the US. If this option is not feasible, then the document and site recommendations will be submitted to the USACE for review and comment. If approved by the USACE, then the applicant will be informed of the mitigation requirements. As required by the USACE, on a case-by-case basis, the 8-Step process outlined at 24 CFR 55.20 with modifications necessary for compliance with Sections 2 and 5 of EO 11990, will be performed. Included in the ERR will be any compliance requirements to meet USACE permit needs. All relevant findings for each application will be documented on the Tier II Site-Specific Review Checklist and kept on file in the final ERR.

To expedite environmental review while complying with Part 58 and other applicable laws and regulations, we appreciate your feedback or concurrence with the proposed approach as outlined above. I am available at your convenience should you have any questions or require additional information at 803-822-9580 or eric.fosmire@admin.sc.gov.

Sincerely,

Eric Fosmire

Legal Director, South Carolina Disaster Recovery Office

The South Carolina Office of Resilience 632 Rosewood Drive, Columbia, SC 29201

CC: Benjamin I. Duncan II, SCDRO Karyn Desselle, HORNE LLP Lauren Poche, HORNE LLP Daniel Paul, HORNE LLP

Exhibit M-3. Letter to SC DHEC Bureau of Water, Division of Water Quality



South Carolina Disaster Recovery Office Office of Resilience

Benjamin I, Duncan II, Program Director 632 Rosewood Drive Columbia, South Carolina 29201 803.896.4068 803.771.2887 Fax

Date: January 26, 2021

To: Ms. Heather Preston, Director

Division of Water Quality Bureau of Water, DHEC 2600 Bull Street Columbia, SC 29201

Re: South Carolina Office of Resilience, Disaster Recovery Office (SCDRO) Hurricane Florence

Single-Family Housing Program

Dear Ms. Preston:

The State of South Carolina received a Community Development Block Grant Disaster Recovery (CDBG-DR) allocation from Housing and Urban Development (HUD), under the 2018 and 2019 Supplemental Appropriations for Disaster Relief Acts in response to Hurricane Florence. In September 2018, South Carolina was impacted by hurricane storm surge, high winds, tornados and flash flooding from Hurricane Florence as it made landfall near Wrightsville Beach, North Carolina Sept. 14, 2018 as a Category 1 hurricane. After landfall, Florence stalled briefly and then began a slow southwestward track over South Carolina as it weakened to a tropical storm, bringing tropical storm force wind gusts and heavy rains to eastern parts of the state. Nearly half of the state of South Carolina experienced prolonged power outages, flooding and other obstacles in the days and weeks that followed Hurricane Florence; however, the storm's impacts were most acutely felt east of Interstate 95 and north of Interstate 26, where significant flooding, hurricane force winds, tornadoes and coastal storm surges claimed four lives and caused extensive damage to infrastructure, homes, and businesses; resulting in eight (8) counties being eligible for Individual Assistance under the Presidential disaster declaration FEMA DR-4394 issued September 16, 2018. To assist the most vulnerable populations in their recovery efforts, the State has developed a housing program to meet the housing needs as identified through the unmet needs assessment and is proposing to use CDBG-DR funds to implement the Hurricane Florence Single-Family Housing Program.

The South Carolina Office of Resilience, Disaster Recovery Office (SCDRO) is the responsible entity for completing the federally required environmental review in accordance with 24 CFR Part 58. To that end, SCDRO is preparing a Tiered Environmental Review in accordance with the National Environmental Policy Act (NEPA) requirements, and as a means of establishing and documenting the process that will be utilized to conduct site-specific environmental reviews, as individual project locations are identified. Pursuant to this process, we are notifying your agency of the intended purpose and proposed activities to be undertaken by the Hurricane Florence Single-Family Housing Program, so that you may review and provide feedback on the process SCDRO is proposing to meet Clean Air Act (particularly 176(c) & (d)) and CFR Parts 6, 51, and 93 standards/requirements.

The Housing Program's goal is to provide housing that is safe, sanitary and secure. SCDRO will accomplish this goal through the housing program, focusing on single family home repair / rehabilitation of stick-built and manufactured housing units, reconstruction of stick-built homes, replacement of manufactured homes, and strategic buyouts (further described below). SCDRO will prioritize assistance based on social vulnerability factors as outlined in the South Carolina Hurricane Florence Action Plan. The Program will assist owners of single-family properties in the eight (8) disaster declared counties: Chesterfield, Darlington, Dillon, Florence, Georgetown, Horry, Marlboro and Marion. While the program strives to fund as many eligible projects as funding will allow, current estimates indicate that the program will fund approximately 500 single-family repair / replacement / reconstruction projects, 15 rental repair projects and 50 homeowner buyouts across all eight (8) counties.

Housing Program Activities*

- 1. Repair/Rehabilitation of existing single-family housing (stick-built or manufactured)
- 2. Replacement of damaged Manufactured Housing Units (MHUs) deemed unrepairable
- 3. Reconstruction of stick-built single-family homes deemed unrepairable
- 4. Limited Relocation Assistance (to be considered on a case-by-case basis)
- 5. Repair of stick-built single-family (1-4 unit) rental properties
- 6. Acquisition/Buyout and conversion to green space

*During the execution of these activities, as needed and appropriate, there will be the identification of opportunities for mitigation enhancement measures, improvement of resilience, ancillary improvements such as elevation and access ramps, and assistance to applicants in completing program applications.

For the purposes of performing the required CDBG-DR environmental review, each single-family project (program activity) will be categorized as one of the following Proposed Actions:

Proposed Action 1: 'Rehabilitation' - Repair / rehabilitation of an existing stick-built, single-family structure (rental or owner-occupied) on a previously disturbed parcel. All activities will be limited to the existing footprint of the extant structure and associated utilities.

Proposed Action 2: 'Rehabilitation and Elevation' – Repair / rehabilitation and elevation of an existing stick-built, single-family structure on a previously disturbed parcel, as required by NFIP and program guidelines.

Proposed Action 3: 'MHU Replacement' – Replacement of an existing manufactured home on a previously disturbed parcel. MHU will be demolished/removed and a new MHU installed in the same location, within the disturbed area associated with the damaged structure.

Proposed Action 4: 'MHU Replacement and Elevation' - Replacement and elevation/structural reinforcement of an existing manufactured home on a previously disturbed parcel. MHU will be demolished/removed and a new MHU installed in the same location, within the disturbed area associated with the damaged structure. The new MHU will be elevated and/or installed with appropriate structural reinforcement, as required by NFIP and program guidelines.

Proposed Action 5: 'Stick-Built Reconstruction' – Reconstruction of an existing stick-built, single-family structure on a previously disturbed parcel. The damaged structure will be demolished, and a new structure will be constructed in the same location, within the disturbed area of the parcel associated with the damaged structure.

Proposed Action 6: 'Stick-Built Reconstruction and Elevation' — Reconstruction and elevation of an existing stick-built, single-family structure on a previously disturbed parcel. As required by NFIP or program guidelines, the new structure may be elevated. The damaged structure will be demolished, and a new elevated structure will be constructed in the same location, within the disturbed area of the parcel associated with the damaged structure. The structure will be elevated in accordance with NFIP and program guidelines.

Proposed Action 7: 'Acquisition/Buyout' – Acquisition/Buyout of damaged single-family properties within the 100-year floodplain. Once acquired and once all utilities have been secured, damaged structure(s) will be demolished, and the site will be cleared of all debris. Properties will then be converted to green space in perpetuity. This activity will be limited to properties located in the most impacted and distressed counties: Dillon, Horry, and Marion.

Review Process

The review for the Clean Air Act and Air Quality is concluded at the Tier I Broad Review level. There are no Clean Air Act compliance requirements or Air Quality issues in any of the eight (8) program counties which would require review at the site-specific level; therefore, the site-specific review checklist will document that the review was concluded at the Tier I level. There are no nonattainment or 'maintenance 'areas in the eight (8) county program area; therefore, conformance to the State Implementation Plan (SIP) is not required. The Bureau of Air Quality, Division of Air Assessment, Innovations, & Regulation was contacted on May 8, 2018 regarding project

compliance. In a response dated May 18, 2018, the Bureau indicated there were two criteria pollutants of concern in South Carolina (Ozone and Particulate Matter 2.5) and offered suggestions for reducing emissions from diesel equipment, as a way to help the state stay in compliance with NAAQS. These suggestions were incorporated into the Mitigation Measures section to be applied to all project activities. The General Conformity Rule requires that the direct and indirect air emissions from an action be below the de minimis levels. Proposed project activities include rehabilitation, reconstruction, and replacement of single family (1-4 unit) properties at scattered sites throughout the project area (Proposed Actions 1 through 6) and Acquisition / Buyout (Proposed Action 7). Emissions associated with the proposed actions are limited to the use of residential and small construction equipment and are estimated to be well below the threshold when compared to the federal General Conformity Rule de minimis thresholds, and therefore, in compliance with the Clean Air Act.

To expedite environmental review while complying with Part 58 and other applicable laws and regulations, we appreciate your feedback or concurrence with the proposed approach as outlined above. 1 am available at your convenience should you have any questions or require additional information at 803-822-9580 or eric.fosmire@admin.sc.gov.

Sincerely,

Eric Fosmire

Legal Director, South Carolina Disaster Recovery Office

The South Carolina Office of Resilience 632 Rosewood Drive, Columbia, SC 29201

CC: Benjamin I. Duncan II, SCDRO Karyn Desselle, HORNE LLP Lauren Poche, HORNE LLP Daniel Paul, HORNE LLP

Exhibit M-4. Email from SC DHEC Bureau of Water, Division of Water Quality

Karyn Desselle

From: Preston, Heather <PRESTOHS@dhec.sc.gov>
Sent: Wednesday, January 27, 2021 7:50 AM

To: Karyn Desselle

Cc: Eric.Fosmire@admin.sc.gov; Ben.Duncan@admin.sc.gov; Daniel Paul; Lauren Poche;

Ellenberg, Kristy E.; Clark, Ann

Subject: Re: SCDRO - Notice of Early Public Review (FP) Hurricane Florence Single-Family

Housing Program

Attachments: Agency Letter_Water Quality_Preston.pdf

Good Morning! I have forwarded you request to Kristy Ellenberg who is copied on this response. She currently handles these requests for the agency.

Thanks!

Heather Preston

Water Quality Division Director S.C. Dept. of Health & Environmental Control

Office (803) 898-3105 Mobile (803) 465-1422

Connect www.scdhec.gov [scdhec.gov] Facebook [facebook.com] Twitter [twitter.com]



From: Karyn Desselle < Karyn. Desselle@hornellp.com>

Sent: Tuesday, January 26, 2021 8:04 PM

To: Preston, Heather < PRESTOHS@dhec.sc.gov>

Cc: Eric.Fosmire@admin.sc.gov < Eric.Fosmire@admin.sc.gov >, Ben.Duncan@admin.sc.gov

<Ben.Duncan@admin.sc.gov>; Daniel Paul <Daniel.Paul@hornellp.com>; Lauren Poche <Lauren.Poche@hornellp.com>;

Karyn Desselle < Karyn. Desselle@hornellp.com>

Subject: SCDRO - Notice of Early Public Review (FP) Hurricane Florence Single-Family Housing Program

*** Caution. This is an EXTERNAL email. DO NOT open attachments or click links from unknown senders or unexpected email.

Good afternoon,

Attached please find a letter summarizing the enclosed Early Public Review Floodplain Notices, which will publish tomorrow, January 27, 2021. Please submit any responses or comments as per the process outlined within the notice(s) of interest.

Karyn Desselle on behalf of,

Eric G. Fosmire Legal Director | Disaster Recovery Office The South Carolina Office of Resilience

N. Wild and Scenic Rivers

Wild and Scenic Rivers Act of 1968, particularly section 7(b) and (c)

Regulatory Agencies Consulted

National Park Service, Interior Region 2 - South Atlantic Gulf

Regulatory Background and Broad Review Determination

The Wild and Scenic Rivers Act created the National Wild and Scenic Rivers System (NWSRS) in 1968 to protect selected rivers in a free-flowing condition and to recognize their importance to our cultural and natural heritage (16 USC 1271). The NWSRS includes, designated Wild and Scenic Rivers, Study Rivers and the National Rivers Inventory. The Act prohibits federal support for activities such as construction of dams or other onstream activities that could harm a designated river's free-flowing condition, water quality or outstanding resource values. Boundaries for protected rivers generally extend one-quarter mile from either bank in the lower 48 states.

South Carolina has approximately 29,898 miles of river, of which 41.9 miles are designated as wild & scenic. The Chattooga River is the only river is South Carolina that is designated as wild and scenic (see Map N-1). There are currently 3 study rivers, none of which are located in South Carolina (see Table N-1). The Nationwide Rivers Inventory (NRI) is a listing of more than 3,400 free-flowing rivers or river segments in the US that are believed to possess one or more "outstanding remarkable" natural or cultural value. Under a 1979 Presidential Directive, all federal agencies must seek to avoid or mitigate actions that would adversely affect one or more of the NRI segments. There are ten (10) NRI segments located within the program project area (see Map N-2).

A request for comment was submitted to the National Park Service on May 8, 2018 in regard to Hurricane Matthew housing activities (see Exhibit N-1). No response was received. A follow-up letter seeking additional comments regarding project compliance for activities related to Hurricane Florence were sent on January 26, 2021 (see Exhibit N-2). A response dated January 27, 2021 (see Exhibit N-3) was received concurring with the method of the review process detailed in the January 26, 2021 letter.

Based on the distance to the rivers, and the general location of the project sites within the project area, the Program will not impact a designated Wild and Scenic River or Study River. Project activities will not include any water resources projects that require Section 404 permits (dams, water diversion projects, bridges, roadway construction or reconstruction, boat ramps, etc.). Additionally, the proposed project activities are limited to reconstruction, rehabilitation, or replacement of existing housing, and any ground disturbance would be limited to the disturbed area of the previously developed lot and therefore, are not likely to have an adverse effect on the natural, cultural, and/or recreational values of an NRI segment.

The review for Wild and Scenic Rivers is concluded at the Tier I Broad Environmental Review level.

Site Specific Review Process

The Tier II Site-Specific Review Checklist will document that the review was concluded at the Tier I level. All projects will be conditioned to "take care to avoid or mitigate adverse effects on the rivers identified in the Nationwide Inventory."

Table N-1. Wild & Scenic and Study Rivers as well as National Rivers Inventory (NRI)

WILD & SCENIC RIVERS

SOUTH CAROLINA	Chattooga	May 10, 1974. The segment from 0.8 miles below Cashiers Lake in North Carolina to the Tugaloo Reservoir. The West Fork from its confluence with the main stem upstream 7.3 miles.			
		Wild — 41.6 miles; Scenic — 2.5 miles; Recreational — 14.6 miles; Total — 58.7 miles			

STUDY RIVERS

OREGON	Cave, Lake, No Name and Panther Creeks	December 19, 2014 (Public Law 113-291). Cave Creek from the River Styx to the boundary of the Rogue River-Siskiyou National Forest. Lake Creek from its headwaters at Bigelow Lakes to the confluence with Cave Creek. No Name Creek from its headwaters to the confluence with Cave Creek. Panther Creek from its headwaters to the confluence with Lake Creek. Upper Cave Creek from its headwaters to the confluence with the River Styx. 8.3 miles
CONNECTICUT	Housatonic River	November 11, 2016 (Section 2(a)(ii) Application by Governor Malloy). From the Massachusetts/Connecticut border downstream to Boardman Bridge in New Milford, Connecticut. 41.0 miles
MAINE	York River	December 19, 2014 (Public Law 113-291). From the headwaters of the York River at York Pond to the mouth of the river at York Harbor and any associated tributaries. 11.3 miles plus tributaries

NATIONAL RIVER INVENTORY (within Program Counties)

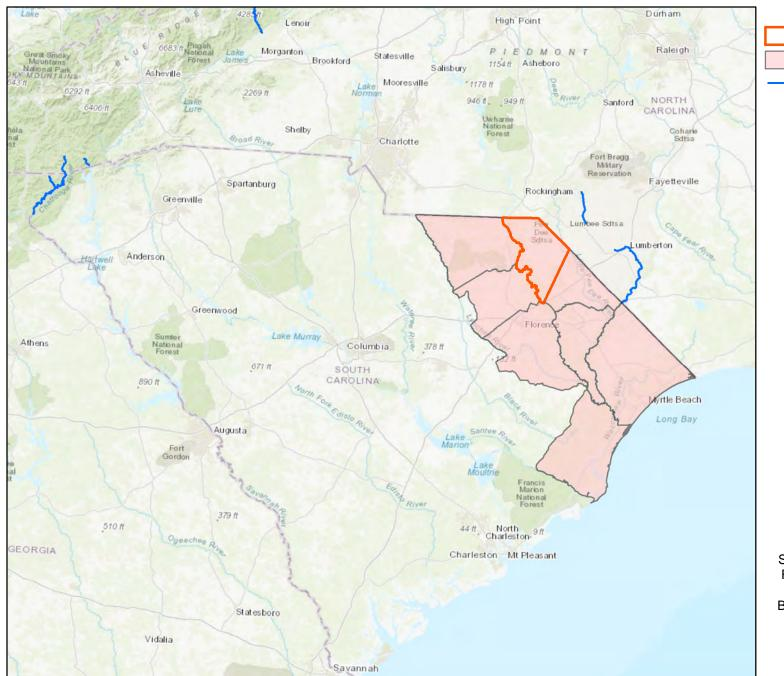
River	County	Reach	Length (miles)	Description	ORVs	Water- shed (HUC Code 8)	Year Listed / Updated
LITTLE PEE DEE RIVER	Marion, Horry, Dillon	SC 57 bridge to confluence with Pee Dee River	118	Low country blackwater river with many reaches of remote swampland and pristine cypress forests; sandy beaches; plentiful waterfowl.	Cultural, Fish, Historic, Recreationa I, Scenic, Wildlife	Little Pee Dee	1982
LUMBER RIVER	Marion, Horry, Dillon	NC State line to confluence with Little Pee Dee River	17	Forested, swampy floodplain rich in wildlife, including Swainsons Warbler and Red- Cockaded Woodpecker; excellent fishery; of Revolutionary War significance.	Cultural, Fish, Historic, Recreationa I, Scenic, Wildlife	Little PeeDee	1982
PEE DEE RIVER	Georgetown Horry, Marion, Florence, Dillon, Darlington, Marlboro, Chesterfield	NC State line to Atlantic Ocean	177	Flows through lowland swamps, scenic bluffs; numerous oxbow lakes and sandbars; abundance of wildlife.	Cultural, Fish, Geologic, Historic, Recreationa I, Scenic, Wildlife	Lower PeeDee	1982
LYNCHES RIVER	Florence, Sumter, Lee, Darlington, Kershaw, Chesterfield	SC 903 bridge to confluence with Pee Dee River	152	Scenic and secluded coastal plain stream with stretches of whitewater; lush vegetation and dense forests.	Fish, Geologic, Recreationa I, Scenic, Wildlife	Carolina Coastal- Sampit	1982
NORTH SANTEE RIVER	Georgetown	Confluence with Wadmacon Creek to mouth at Santee Bay	18	Slow moving shallow swamp stream with natural corridor and diversity of flora and fauna.	Cultural, Fish, Geologic, Historic, Recreationa I, Scenic, Wildlife	Santee	1982
SANTEE RIVER	Charleston, Georgetown, Berkeley, Williamsburg, Clarendon	Santee River to confluence with South Santee River	71	Slow moving shallow swamp stream with natural corridor exhibiting a diversity of flora and fauna; numerous historical and archaeological sites.	Cultural, Fish, Geologic, Historic, Recreationa I, Scenic, Wildlife	Santee	1982

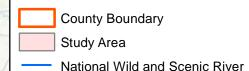
SAVANNAH RIVER	Charleston, Georgetown, Berkeley, Williamsburg, Clarendon	Hartwell Dam to confluence with Beer Garden Creek. Then from Augusta Regional Airport to Kings Island.	196	Popular year round for recreational activities; geological sites, including160 foot high Shell Bluffs; habitat for variety and abundance of wildlife.	Cultural, Fish, Geologic, Historic, Recreationa I, Scenic, Wildlife	Upper Savannah	1982
SOUTH SANTEE RIVER	Charleston, Georgetown, Berkeley, Williamsburg, Clarendon	Confluence with Santee River to Atlantic Ocean	16	Slow moving shallow swamp stream with natural corridor exhibiting a diversity of flora and fauna; numerous historical and archaeological sites	Cultural, Fish, Geologic, Historic, Recreationa I, Scenic, Wildlife	Santee	1982
WACCAMAW RIVER	Georgetown, Horry	NC State line to confluence with Pee Dee River	98	Deep blackwater swamp stream characterized by numerous buttressed tree species, predominately cypress draped with Spanish moss; abundance of wildlife	Cultural, Fish, Historic, Recreationa I, Scenic, Wildlife	Waccama w	1982
BLACK RIVER	Georgetown, Williamsburg, Clarendon	Confluence with Pocotaligo River to Confluence with Pee Dee River	112	Southern blackwater stream with limestone bluffs and numerous buttressed tree species; oxbow lakes and white sand bars.	Cultural, Fish, Geologic, Historic, Recreationa I, Scenic, Wildlife	Black	1982

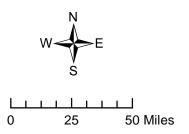
Map N-1. National Wild and Scenic Rivers - Marlboro County Hurricane Florence Single-Family Housing Program









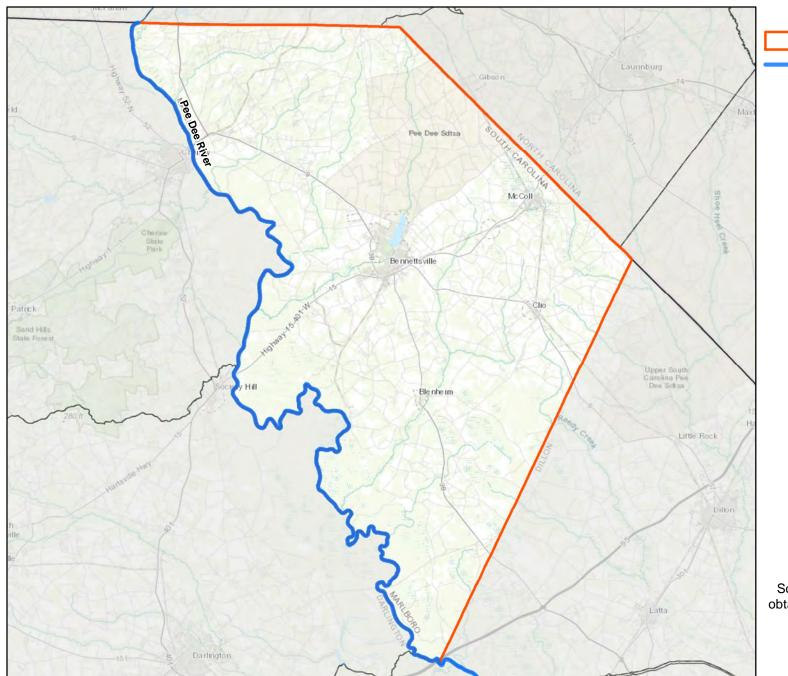


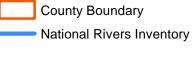
Sources: National Wild and Scenic Rivers compiled by the US Forest Service, National Park Service, Bureau of Land Management, and US Fish and Wildlife Service; ESRI Imagery Basemap service.

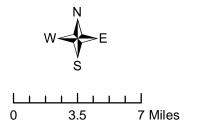
Map N-2. National Rivers Inventory - Marlboro County Hurricane Florence Single-Family Housing Program











Sources: Nationwide Rivers Inventory obtained from the National Park Service; ESRI Imagery Basemap service.

Exhibit N-1. Letter to the National Park Service in Regard to Hurricane Matthew Housing Activities



May 8, 2018

Dr. Jeffery R. Duncan, Ph.D.
Southeast Regional Fishery Ecologist & Wild and Scenic Rivers Coordinator
National Park Service
535 Chestnut Street, Suite 207
Chattanooga, TN 3 7402

RE: South Carolina Department of Commerce, Disaster Recovery Office (SCDRO) - Rehabilitation & Reconstruction of Single-Family Homes and Replacement of Manufactured Housing Units – **Hurricane Matthew** - **B-16-DL-45-0001. Wild and Scenic Rivers Act Consultation**.

Dear Mr. Duncan:

Hurricane Matthew rayaged the coastal communities of South Carolina. Hurricane Matthew made landfall near McClellanville, a small fishing community in Charleston County, as a category one hurricane on October 8, 2016. Neighborhoods were left in ruins as the storm cut a path of destruction through South Carolina. A large portion of South Carolina was under a State of Emergency for the second time in as many years. Wind damage from the storm demolished homes across the coastal counties of the state. Entire heighborhoods were underwater over forty miles inland. 833,000 homes were without electricity. 400,000 people evacuated from their homes in advance of the storm. Despite this, four South Carolina residents lost their lives. Hundreds more lost their homes.

South Carolina is proposing to use CDBG-DR funds to assist homeowners in the following disaster declared counties: Dillon, Marlboro, Chesterfield, Beaufort, Jasper, Barnwell, Allendale, and Hampton, In achieving safe and code compliant housing that meets minimum property standards through rehabilitation, reconstruction and replacement of manufactured homes. The remaining Hurricane Matthew disaster declared counties were covered in the Broad Reviews completed for the 2015 Flood Declaration.

The South Carolina Department of Commerce, Disaster Recovery Office (SCDRO) is the responsible entity for completing the federally required environmental review in accordance with 24 CFR Part 58. SCDRO has retained the Ardurra Group to assist with the environmental review. For the NEPA review of the rehabilitation, reconstruction, and replacement of manufactured homes, SCDRO intends to perform a tiered review to obtain programmatic clearances on those NEPA elements for which no impact is anticipated to occur and establish programmatic guidelines and standards for site specific reviews in areas of potential impact. To expedite environmental review while complying with Part 58 and other applicable laws and regulations, your determination of no affect or input on the need for individual consultation concerning compliance is sought for the following types of projects:

· Rehabilitation & Reconstruction of Single-Family Homes

Andurra Group, LLC

632 Rosewood Drive Columbia, SC 29201



- \circ The reconstruction work will not expand the original footprint of the structure if possible. If lot restrictions apply and the footprint must be expanded, the footprint will not be increased in a floodplain or a wetland.
- Replacement of Damaged Manufactured Housing Units (MHU) Deemed Unrepairable
 Through a Feasibility Review o The replacement of damaged MHUs will be replaced
 on the original site.

If you have any questions or need additional information please contact Kristine Sinkez, Program Manager, at 347-366-1397 or ksinkez@ardurragroup.com or Robert Krause, Historic Preservation Specialist, at 347-352-7807 or RKrause@ardurragroup.com.

Sincerely,

Robert Krause, PhD

Historic Preservation Specialist

Polent E. Krause

Exhibit N-2. Letter to the National Park Service Regarding Activities Related to Hurricane Florene



South Carolina Disaster Recovery Office Office of Resilience

Benjamin I. Duncan II, Program Director 632 Rosewood Drive Columbia, South Carolina 29201 803,896,4068 803,771,2887 Fax

Date: January 26, 2021

To: Dr. Jeffery R. Duncan, Ph.D., Southeast Regional Fishery Ecologist

Wild and Scenic Rivers Coordinator

National Park Service 535 Chestnut Street, Suite 207 Chattanooga, TN 37402

Re: South Carolina Office of Resilience, Disaster Recovery Office (SCDRO) Hurricane Florence

Single-Family Housing Program

Dear Dr. Duncan:

The State of South Carolina received a Community Development Block Grant Disaster Recovery (CDBG-DR) allocation from Housing and Urban Development (HUD), under the 2018 and 2019 Supplemental Appropriations for Disaster Relief Acts in response to Hurricane Florence. In September 2018, South Carolina was impacted by hurricane storm surge, high winds, tornados and flash flooding from Hurricane Florence as it made landfall near Wrightsville Beach, North Carolina Sept. 14, 2018 as a Category 1 hurricane. After landfall, Florence stalled briefly and then began a slow southwestward track over South Carolina as it weakened to a tropical storm, bringing tropical storm force wind gusts and heavy rains to eastern parts of the state. Nearly half of the state of South Carolina experienced prolonged power outages, flooding and other obstacles in the days and weeks that followed Hurricane Florence; however, the storm's impacts were most acutely felt east of Interstate 95 and north of Interstate 26, where significant flooding, hurricane force winds, tornadoes and coastal storm surges claimed four lives and caused extensive damage to infrastructure, homes, and businesses; resulting in eight (8) counties being eligible for Individual Assistance under the Presidential disaster declaration FEMA DR-4394 issued September 16, 2018. To assist the most vulnerable populations in their recovery efforts, the State has developed a housing program to meet the housing needs as identified through the unmet needs assessment and is proposing to use CDBG-DR funds to implement the Hurricane Florence Single-Family Housing Program.

The South Carolina Office of Resilience, Disaster Recovery Office (SCDRO) is the responsible entity for completing the federally required environmental review in accordance with 24 CFR Part 58. To that end, SCDRO is preparing a Tiered Environmental Review in accordance with the National Environmental Policy Act (NEPA) requirements, and as a means of establishing and documenting the process that will be utilized to conduct site-specific environmental reviews, as individual project locations are identified. Pursuant to this process, we are notifying your agency of the intended purpose and proposed activities to be undertaken by the Hurricane Florence Single-Family Housing Program, so that you may review and provide feedback on the process SCDRO is proposing to meet Wild and Seenie Rivers Act of 1968 (sections 7(b) and (c)) standards/requirements.

The Housing Program's goal is to provide housing that is safe, sanitary and secure. SCDRO will accomplish this goal through the housing program, focusing on single family home repair / rehabilitation of stick-built and manufactured housing units, reconstruction of stick-built homes, replacement of manufactured homes, and strategic buyouts (further described below). SCDRO will prioritize assistance based on social vulnerability factors as outlined in the South Carolina Hurricane Florence Action Plan. The Program will assist owners of single-family properties in the eight (8) disaster declared counties: Chesterfield, Darlington, Dillon, Florence, Georgetown, Horry, Marlboro and Marion. While the program strives to fund as many eligible projects as funding will allow, current estimates indicate that the program will fund approximately 500 single-family repair / replacement / reconstruction projects, 15 rental repair projects and 50 homeowner buyouts across all eight (8) counties.

Housing Program Activities*

- 1. Repair/Rehabilitation of existing single-family housing (stick-built or manufactured)
- 2. Replacement of damaged Manufactured Housing Units (MHUs) deemed unrepairable
- 3. Reconstruction of stick-built single-family homes deemed unrepairable
- 4. Limited Relocation Assistance (to be considered on a case-by-case basis)
- 5. Repair of stick-built single-family (1-4 unit) rental properties
- 6. Acquisition/Buyout and conversion to green space

*During the execution of these activities, as needed and appropriate, there will be the identification of opportunities for mitigation enhancement measures, improvement of resilience, ancillary improvements such as elevation and access ramps, and assistance to applicants in completing program applications.

For the purposes of performing the required CDBG-DR environmental review, each single-family project (program activity) will be categorized as one of the following Proposed Actions:

Proposed Action 1: 'Rehabilitation' - Repair / rehabilitation of an existing stick-built, single-family structure (rental or owner-occupied) on a previously disturbed parcel. All activities will be limited to the existing footprint of the extant structure and associated utilities.

Proposed Action 2: 'Rehabilitation and Elevation' – Repair / rehabilitation and elevation of an existing stick-built, single-family structure on a previously disturbed parcel, as required by NFIP and program guidelines.

Proposed Action 3: 'MHU Replacement' – Replacement of an existing manufactured home on a previously disturbed parcel. MHU will be demolished/removed and a new MHU installed in the same location, within the disturbed area associated with the damaged structure.

Proposed Action 4: 'MHU Replacement and Elevation' – Replacement and elevation/structural reinforcement of an existing manufactured home on a previously disturbed parcel. MHU will be demolished/removed and a new MHU installed in the same location, within the disturbed area associated with the damaged structure. The new MHU will be elevated and/or installed with appropriate structural reinforcement, as required by NFIP and program guidelines.

Proposed Action 5: 'Stick-Built Reconstruction' – Reconstruction of an existing stick-built, single-family structure on a previously disturbed parcel. The damaged structure will be demolished, and a new structure will be constructed in the same location, within the disturbed area of the parcel associated with the damaged structure.

Proposed Action 6: 'Stick-Built Reconstruction and Elevation' – Reconstruction and elevation of an existing stick-built, single-family structure on a previously disturbed parcel. As required by NFIP or program guidelines, the new structure may be elevated. The damaged structure will be demolished, and a new elevated structure will be constructed in the same location, within the disturbed area of the parcel associated with the damaged structure. The structure will be elevated in accordance with NFIP and program guidelines.

Proposed Action 7: 'Acquisition/Buyout' – Acquisition/Buyout of damaged single-family properties within the 100-year floodplain. Once acquired and once all utilities have been secured, damaged structure(s) will be demolished, and the site will be cleared of all debris. Properties will then be converted to green space in perpetuity. This activity will be limited to properties located in the most impacted and distressed counties: Dillon, Horry, and Marion.

Review Process

The Wild and Scenic Rivers Act created the National Wild and Scenic Rivers System (NWSRS) in 1968 to protect selected rivers in a free-flowing condition and to recognize their importance to our cultural and natural heritage (16 USC 1271). The NWSRS includes, designated Wild and Scenic Rivers, Study Rivers and the National Rivers Inventory. The Act prohibits federal support for activities such as construction of dams or other on-stream activities that could harm a designated river's free-flowing condition, water quality or outstanding resource values. Boundaries for protected rivers generally extend one-quarter mile from either bank in the lower 48 states. South

Carolina has approximately 29,898 miles of river, of which 41.9 miles are designated as wild & scenic. The Chattooga River is the only river is South Carolina that is designated as wild and scenic. There are currently 3 study rivers, none of which are located in South Carolina. Additionally, the Nationwide Rivers Inventory (NRI) is a listing of more than 3,400 free-flowing rivers or river segments in the US that are believed to possess one or more "outstanding remarkable" natural or cultural value. Under a 1979 Presidential Directive, all federal agencies must seek to avoid or mitigate actions that would adversely affect one or more of the NRI segments.

Based on the distance to the rivers, and the general location of the project sites within the project area, the Program will not impact a designated Wild and Scenic River or Study River. Project activities will not include any water resources projects that require Section 404 permits (dams, water diversion projects, bridges, roadway construction or reconstruction, boat ramps, etc.). Additionally, the proposed project activities are limited to reconstruction, rehabilitation, or replacement of existing housing, and any ground disturbance would be limited to the disturbed area of the previously developed lot and therefore, are not likely to have an adverse effect on the natural, cultural, and/or recreational values of an NRI segment. A request for comment was submitted to the National Park Service on May 8, 2018 in regard to Hurricane Matthew housing activities. No response was received. The review for Wild and Scenic Rivers is concluded at the Tier I Broad Environmental Review level.

To expedite environmental review while complying with Part 58 and other applicable laws and regulations, we appreciate your feedback or concurrence with the proposed approach as outlined above. I am available at your convenience should you have any questions or require additional information at 803-822-9580 or eric.fosmire@admin.sc.gov.

Sincerely,

Eric Fosmire

Legal Director, South Carolina Disaster Recovery Office

The South Carolina Office of Resilience 632 Rosewood Drive, Columbia, SC 29201

CC: Benjamin I. Duncan II, SCDRO Karyn Desselle, HORNE LLP Lauren Poche, HORNE LLP Daniel Paul, HORNE LLP

Exhibit N-3. Response from the National Park Service

 From:
 Karyn Desselle

 To:
 Duncan, Jeffrey R

 Cc:
 Fosmire, Eric

Subject: RE: [EXTERNAL] SCDRO - Notice of Early Public Review (FP) Hurricane Florence Single-Family Housing Program

Date: Wednesday, January 27, 2021 9:33:00 AM

Thank you Mr. Duncan! We appreciate your prompt response!

Karyn Desselle

Manager, Government Services | HORNE

0: 225.755.9798 D: 225.341.6169 M: 225.931.7052

10000 Perkins Rowe, Suite 610 Bldg G, Baton Rouge, LA 70810

hornellp.com [gcc02.safelinks.protection.outlook.com] LinkedIn

[gcc02.safelinks.protection.outlook.com] Twitter [gcc02.safelinks.protection.outlook.com] Blog [gcc02.safelinks.protection.outlook.com]

From: Duncan, Jeffrey R <Jeff_Duncan@nps.gov> Sent: Wednesday, January 27, 2021 7:34 AM To: Karyn Desselle <Karyn.Desselle@hornellp.com>

Subject: Re: [EXTERNAL] SCDRO - Notice of Early Public Review (FP) Hurricane Florence Single-Family

Housing Program

I concur with the statements of your attached letter. Please feel free to contact me if you need additional assistance. Thank you for consulting with the National Park Service.

Jeffrey R. Duncan, PhD.

Regional Aquatic Ecologist

Science and Natural Resources Management [doimspp.sharepoint.com] [gcc02.safelinks.protection.outlook.com]

Fisheries and Aquatic Resources [doimspp.sharepoint.com] [gcc02.safelinks.protection.outlook.com]

National Park Service, Interior Region 2 - South Atlantic Gulf

100 West Martin Luther King, Jr. Blvd. Suite 215

Chattanooga, TN 37402

Ph: (423) 987-6127

I am a current participant of the NPS GOAL Leadership Academy. Ask me about the program!

Confidentiality Notice:

This e-mail is intended for the use of the individual(s) or entity to which it is addressed. It may contain information that is privileged, confidential, or otherwise protected by applicable law. If you are not the intended recipient for delivery of this e-mail, you are hereby notified that any dissemination, distribution, copying, or use of this e-mail or its contents is strictly prohibited. If you received this e-mail in error, please notify the sender immediately and destroy all copies.

From: Karyn Desselle < Karyn. Desselle@hornellp.com >

Sent: Tuesday, January 26, 2021 8:00 PM
To: Duncan, Jeffrey R < Jeff Duncan@nps.gov>

Cc: Eric.Fosmire@admin.sc.gov <Eric.Fosmire@admin.sc.gov>; Ben.Duncan@admin.sc.gov <Ben.Duncan@admin.sc.gov>; Daniel Paul <Daniel.Paul@hornellp.com>; Lauren Poche <Lauren.Poche@hornellp.com>; Karyn Desselle <Karyn.Desselle@hornellp.com>

Subject: [EXTERNAL] SCDRO - Notice of Early Public Review (FP) Hurricane Florence Single-Family Housing Program

This email has been received from outside of DOI - Use caution before clicking on links, opening attachments, or responding.

Good afternoon,

Attached please find a letter summarizing the enclosed Early Public Review Floodplain Notices, which will publish tomorrow, January 27, 2021. Please submit any responses or comments as per the process outlined within the notice(s) of interest.

Karyn Desselle on behalf of,

Eric G. Fosmire
Legal Director | Disaster Recovery Office
The South Carolina Office of Resilience

O. Environmental Justice

Executive Order 12898

Regulatory Agencies Consulted

US Environmental Protection Agency, Region IV

Regulatory Background and Broad Review Determination

Executive Order 12898, "Federal Actions to Address Environmental Justice in Minority Populations and Low-income Populations" (2/94) requires certain federal agencies, including HUD, to consider how federally assisted projects may have disproportionately high and adverse human health or environmental effects on minority and low-income populations.

As required by HUD per the federal register notice, low- to moderate-income households will receive at least 70% of the proposed Program funding. The proposed activities will assist these low- to moderate-income residents in the areas most affected by Hurricanes Matthew and Florence, many of whom are designated as minority populations. The program is designed to allow residents to return to, or continue living in, their current communities, with the primary goal of improving the condition of the housing, making it more durable, energy-efficient, safe from mold, asbestos, lead based paint, and other health and safety impacts. The program will also enhance health and safety by making many homes less vulnerable to flooding and future storm damage by repairing or replacing/reconstructing to current code and Housing Quality Standards and elevating the structures above the flood level. A letter requesting comment regarding project compliance for activities related to Hurricane Florence was sent to U.S. Environmental Protection Agency, Region IV on January 26, 2021 (see Exhibit O-2). No response was received.

While the program's intent is to beneficially impact these target populations (see Exhibit O-1), it is understood that any adverse environmental impacts that may be identified during the site-specific environmental review, could result in an unintended disproportionate, adverse impact.

Site Specific Review Process

Environmental Justice will be analyzed at the site-specific level once all sections of the Tier II Site-Specific Environmental Checklist are completed to determine if the project may adversely impact a low-income or minority population. If adverse impacts are identified, the impacts must be mitigated and documented in the Tier II Site-Specific Checklist.

Exhibit O-1. EJScreen ACS Summary Report for Marlboro County



EJSCREEN ACS Summary Report



Location: Marlboro County Ring (buffer): 0-mile radius

Description:

Summary of ACS Estimates	2013 - 2017
Population	27,505
Population Density (per sq. mile)	57
Minority Population	16,721
% Minority	61 %
Households	9,703
Housing Units	12,021
Housing Units Built Before 1950	1,756
Per Capita Income	16,561
Land Area (sq. miles) (Source: SF1)	479.87
% Land Area	99%
Water Area (sq. miles) (Source: SF1)	5.59
% Water Area	1%

	2013 - 2017 ACS Estimates	Percent	MOE (±)
Population by Race			
Total	27,505	100%	D
Population Reporting One Race	26,461	96%	619
White	11,296	41%	122
Black	13,852	50%	194
American Indian	914	3%	154
Asian	95	0%	29
Pacific Islander	0	0%	23
Some Other Race	304	1%	97
Population Reporting Two or More Races	1,044	4%	265
Total Hispanic Population	909	3%	0
Total Non-Hispanic Population	26,596		
White Alone	10,784	39%	22
Black Alone	13,805	50%	195
American Indian Alone	899	3%	152
Non-Hispanic Asian Alone	95	0%	29
Pacific Islander Alone	D	0%	-23
Other Race Alone	18	0%	22
Two or More Races Alone	995	4%	262
Population by Sex			
Male	14,565	53%	117
Female	12,940	47%	117
Population by Age			
Age 0-4	1,460	5%	57
Age 0-17	5,571	20%	289
Age 18+	21,934	80%	631
Age 65+	4,536	16%	352

Data Note: Detail may not sum to totals due to rounding. Hispanic population can be of any race. N/A means not available. Source: U.S. Census Bureau, American Community Survey (ACS) 2013 - 2017

January 20, 2021 1/3



EJSCREEN ACS Summary Report



Location: Marlboro County
Ring (buffer): 0-mile radius
Description:

	2013 - 2017 ACS Estimates	Percent	MOE (±)
Population 25+ by Educational Attainment			
Total	19,603	100%	102
Less than 9th Grade	1,695	9%	276
9th - 12th Grade, No Diploma	3,368	17%	396
High School Graduate	8,105	41%	475
Some College, No Degree	4,695	24%	440
Associate Degree	1,460	7%	243
Bachelor's Degree or more	1,740	9%	252
Population Age 5+ Years by Ability to Speak English			
Total	26,045	100%	48
Speak only English	24,990	96%	140
Non-English at Home ¹⁺²⁺³⁺⁴	1,055	4%	172
¹ Speak English "very well"	584	2%	159
² Speak English "well"	255	1%	89
³ Speak English "not well"	154	1%	73
⁴ Speak English "not at all"	62	0%	52
344Speak English "less than well"	216	1%	87
243+4Speak English "less than very well"	471	2%	122
Linguistically Isolated Households			
Total	15	100%	35
Speak Spanish	15	100%	26
Speak Other Indo-European Languages	0	0%	23
Speak Asian-Pacific Island Languages	Ö	0%	23
Speak Other Languages	0	0%	23
Households by Household Income			20
Household Income Base	9,703	100%	335
< \$15,000	2,353	24%	313
\$15,000 - \$25,000	1,411	15%	228
\$25,000 - \$50,000	2,863	30%	379
\$50,000 - \$75,000	1,652	17%	238
\$75,000 +	1,424	15%	223
Occupied Housing Units by Tenure	1,424	1370	223
Total	0.700	40000	335
Owner Occupied	9,703	100% 66%	2000
- ATT (2011 ATT CO.)	6,429	V 2011	303
Renter Occupied Employed Population Age 16+ Years	3,274	34%	328
Total	22,763	100%	99
In Labor Force		50%	
Civilian Unemployed in Labor Force	11,425		526
	1,669	7%	359
Not In Labor Force	11,338	50%	546

Data Note: Datail may not sum to itotals due to rounding. Hispanic population can be of any race.

N/A means not available. Source: U.S. Census Bureau, American Community Survey (ACS)

*Households in which no one 14 and over speaks English "very well" or speaks English only.

January 20, 2021 2/3

Exhibit O-2. Letter to US Environmental Protection Agency, Region IV



South Carolina Disaster Recovery Office Office of Resilience

Benjamin I. Duncan II, Program Director 632 Rosewood Drive Columbia, South Carolina 29201 803,896,4068 803,771,2887 Fax

Date: January 26, 2021

To: Ms. Tami Thomas-Burton

U.S. Environmental Protection Agency, Region IV

61 Forsyth Street Atlanta, GA 30303

Re: South Carolina Office of Resilience, Disaster Recovery Office (SCDRO) Hurricane Florence

Single-Family Housing Program

Dear Ms. Thomas-Burton:

The State of South Carolina received a Community Development Block Grant Disaster Recovery (CDBG-DR) allocation from Housing and Urban Development (HUD), under the 2018 and 2019 Supplemental Appropriations for Disaster Relief Acts in response to Hurricane Florence. In September 2018, South Carolina was impacted by hurricane storm surge, high winds, tornados and flash flooding from Hurricane Florence as it made landfall near Wrightsville Beach, North Carolina Sept. 14, 2018 as a Category 1 hurricane. After landfall, Florence stalled briefly and then began a slow southwestward track over South Carolina as it weakened to a tropical storm, bringing tropical storm force wind gusts and heavy rains to eastern parts of the state. Nearly half of the state of South Carolina experienced prolonged power outages, flooding and other obstacles in the days and weeks that followed Hurricane Florence; however, the storm's impacts were most acutely felt east of Interstate 95 and north of Interstate 26, where significant flooding, hurricane force winds, tornadoes and coastal storm surges claimed four lives and caused extensive damage to infrastructure, homes, and businesses; resulting in eight (8) counties being eligible for Individual Assistance under the Presidential disaster declaration FEMA DR-4394 issued September 16, 2018. To assist the most vulnerable populations in their recovery efforts, the State has developed a housing program to meet the housing needs as identified through the unmet needs assessment and is proposing to use CDBG-DR funds to implement the Hurricane Florence Single-Family Housing Program.

The South Carolina Office of Resilience, Disaster Recovery Office (SCDRO) is the responsible entity for completing the federally required environmental review in accordance with 24 CFR Part 58. To that end, SCDRO is preparing a Tiered Environmental Review in accordance with the National Environmental Policy Act (NEPA) requirements, and as a means of establishing and documenting the process that will be utilized to conduct site-specific environmental reviews, as individual project locations are identified. Pursuant to this process, we are notifying your agency of the intended purpose and proposed activities to be undertaken by the Hurricane Florence Single-Family Housing Program, so that you may review and provide feedback on the process SCDRO is proposing to meet Executive Order 12898 (Environmental Justice in Minority Populations and Low-Income Populations) standards/requirements.

The Housing Program's goal is to provide housing that is safe, sanitary and secure. SCDRO will accomplish this goal through the housing program, focusing on single family home repair / rehabilitation of stick-built and manufactured housing units, reconstruction of stick-built homes, replacement of manufactured homes, and strategic buyouts (further described below). SCDRO will prioritize assistance based on social vulnerability factors as outlined in the South Carolina Hurricane Florence Action Plan. The Program will assist owners of single-family properties in the eight (8) disaster declared counties: Chesterfield, Darlington, Dillon, Florence, Georgetown, Horry, Marlboro and Marion. While the program strives to fund as many eligible projects as funding will allow, current estimates indicate that the program will fund approximately 500 single-family repair / replacement / reconstruction projects, 15 rental repair projects and 50 homeowner buyouts across all eight (8) counties.

Housing Program Activities'8

- 1. Repair/Rehabilitation of existing single-family housing (stick-built or manufactured)
- 2. Replacement of damaged Manufactured Housing Units (MHUs) deemed unrepairable
- 3. Reconstruction of stick-built single-family homes deemed unrepairable
- 4. Limited Relocation Assistance (to be considered on a case-by-case basis)
- 5. Repair of stick-built single-family (1-4 unit) rental properties
- 6. Acquisition/Buyout and conversion to green space

*During the execution of these activities, as needed and appropriate, there will be the identification of opportunities for mitigation enhancement measures, improvement of resilience, ancillary improvements such as elevation and access ramps, and assistance to applicants in completing program applications.

For the purposes of performing the required CDBG-DR environmental review, each single-family project (program activity) will be categorized as one of the following Proposed Actions:

Proposed Action 1: 'Rehabilitation' - Repair / rehabilitation of an existing stick-built, single-family structure (rental or owner-occupied) on a previously disturbed parcel. All activities will be limited to the existing footprint of the extant structure and associated utilities.

Proposed Action 2: 'Rehabilitation and Elevation' – Repair / rehabilitation and elevation of an existing stick-built, single-family structure on a previously disturbed parcel, as required by NFIP and program guidelines.

Proposed Action 3: 'MHU Replacement' – Replacement of an existing manufactured home on a previously disturbed parcel. MHU will be demolished/removed and a new MHU installed in the same location, within the disturbed area associated with the damaged structure.

Proposed Action 4: 'MHU Replacement and Elevation' – Replacement and elevation/structural reinforcement of an existing manufactured home on a previously disturbed parcel. MHU will be demolished/removed and a new MHU installed in the same location, within the disturbed area associated with the damaged structure. The new MHU will be elevated and/or installed with appropriate structural reinforcement, as required by NFIP and program guidelines.

Proposed Action 5: 'Stick-Built Reconstruction' – Reconstruction of an existing stick-built, single-family structure on a previously disturbed parcel. The damaged structure will be demolished, and a new structure will be constructed in the same location, within the disturbed area of the parcel associated with the damaged structure.

Proposed Action 6: 'Stick-Built Reconstruction and Elevation' – Reconstruction and elevation of an existing stick-built, single-family structure on a previously disturbed parcel. As required by NFIP or program guidelines, the new structure may be elevated. The damaged structure will be demolished, and a new elevated structure will be constructed in the same location, within the disturbed area of the parcel associated with the damaged structure. The structure will be elevated in accordance with NFIP and program guidelines.

Proposed Action 7: 'Acquisition/Buyout' – Acquisition/Buyout of damaged single-family properties within the 100-year floodplain. Once acquired and once all utilities have been secured, damaged structure(s) will be demolished, and the site will be cleared of all debris. Properties will then be converted to green space in perpetuity. This activity will be limited to properties located in the most impacted and distressed counties: Dillon, Horry, and Marion.

Review Process

Executive Order 12898, "Federal Actions to Address Environmental Justice in Minority Populations and Low-income Populations" (2/94) requires certain federal agencies, including HUD, to consider how federally assisted projects may have disproportionately high and adverse human health or environmental effects on minority and low-income populations. As required by HUD per the federal register notice, low- to moderate-income households will receive at least 70% of the proposed Program funding. The proposed activities will assist these low- to moderate-income residents in the areas most affected by Hurricanes Matthew and Florence, many of whom are designated as minority populations. The program is designed to allow residents to return to, or continue living in,

their current communities, with the primary goal of improving the condition of the housing, making it more durable, energy-efficient, safe from mold, asbestos, lead based paint, and other health and safety impacts. The program will also enhance health and safety by making many homes less vulnerable to flooding and future storm damage by repairing or replacing/reconstructing to current code and Housing Quality Standards and elevating the structures above the flood level. While the program's intent is to beneficially impact these target populations, it is understood that any adverse environmental impacts that may be identified during the site-specific environmental review, could result in an unintended disproportionate, adverse impact.

Environmental Justice will be analyzed at the site-specific level once all sections of the Tier II Site-Specific Environmental Checklist are completed to determine if the project may adversely impact a low-income or minority population. If adverse impacts are identified, the impacts must be mitigated and documented in the Tier II Site-Specific Checklist.

To expedite environmental review while complying with Part 58 and other applicable laws and regulations, we appreciate your feedback or concurrence with the proposed approach as outlined above. I am available at your convenience should you have any questions or require additional information at 803-822-9580 or eric.fosmire@admin.sc.gov.

Sincerely,

Fric Fosmire

Legal Director, South Carolina Disaster Recovery Office

The South Carolina Office of Resilience 632 Rosewood Drive, Columbia, SC 29201

CC: Benjamin I. Duncan II, SCDRO Karyn Desselle, HORNE LLP Lauren Poche, HORNE LLP Daniel Paul, HORNE LLP

Tier II Site Specific Environmental Review Checklist

-

Hurricane Florence Single-Family Housing Program Tier II Site-Specific Environmental Review

Version 1.0 February 2021

(For reviewing individual projects involving rehabilitation, reconstruction, replacement, elevation, and relocation of owner-occupied single-family residential structures in accordance with the Tiered Environmental Broad Review.)

Project Information

HUD Grant Numbers:	B-16-DL-45-0001 (Hurric B-19-DV-45-0001 / B-19-	ane Matthew 2016) DV-45-0002 (Hurricane Florence 2018)	
Program Name:	Hurricane Florence Singl	e-Family Housing Program	
Florence Case ID:		Matthew Case ID:	
Applicant Name:	1 -		
Property Address:			
County:		Year Built:	
Parcel ID:		Coordinates (Lat/Long):	
Inspector Name:	2.7	Date Inspected:	
Preparer Name:		Date Prepared:	
Reviewer Name:		Date Reviewed:	
Proposed Action:			
	기가 가지 어린 살이 되었다면 하는 것이 되었다.	cumentation) & Site Inspection w/Photos, B-Ma	

Project Description:

A Tiered Environmental Broad Review (Tier I EA) for proposed activities to be funded through South Carolina's Hurricane Florence Single-Family Housing Program (CDBG-DR), was completed for each program-eligible county in accordance with state, federal and local environmental laws, regulations, and executive orders. This Tier II Site-Specific Environmental Review is being completed in anticipation of proposed activities at an individual project site where the residential structure sustained damage from Hurricanes Matthew and/or Hurricane Florence. Funds were released at the Tier 1 level for each county.

Proposed Action 1: Rehabilitation – Proposed activities involve the repair / rehabilitation of an existing stick-built, single-family structure (rental or owner-occupied) on a previously disturbed parcel. The home was constructed (insert year built and source). Repairs would consist of addressing storm-related damage to the residence including general demolition, drywall, electrical, HVAC, insulation, light fixtures, painting, roofing, etc. as needed to meet current minimum residential property standards. Repair activities will be limited to the existing footprint of the extant structure and associated utilities. The property record and site inspection report with photos are included in Attachment A, and a map of the project location is included in Attachment B.

Proposed Action 2: Rehabilitation and Elevation – Proposed activities involve the repair / rehabilitation and elevation of an existing stick-built, single-family structure on a previously disturbed parcel. The home was constructed (insert year built and source). Repairs would consist of addressing storm-related damage to the residence including general demolition, drywall, electrical, HVAC, insulation, light fixtures, painting, roofing, etc. as needed to meet current minimum residential property

SCDRO Florence Single-Family Housing Program



standards. The structure is located in the FEMA-designated 100-year floodplain, as known as the Special Flood Hazard Area (SFHA), and is substantially damaged; therefore, in accordance with NFIP and program guidelines, the home will be elevated to a minimum of 2ft above the base flood elevation (BFE) based on the Preliminary or Effective FIRM, or best available data. Repair activities will be limited to the existing footprint of the extant structure with minimal ground surface disturbance to install an elevated foundation and restore/connect to existing utilities. All activities, including the staging of equipment and materials will be limited to the disturbed area of the previously developed lot or residential site. The property record and site inspection report with photos are included in Attachment A, and a map of the project location is included in Attachment B.

Proposed Action 3: MHU Replacement – Proposed activities involve the replacement of an existing manufactured home on a previously disturbed parcel. The home was constructed (insert year built and source). The MHU will be demolished/removed and a new MHU installed in the same location, within the disturbed area associated with the damaged structure with minimal ground surface disturbance to accommodate required utilities. All activities, including staging of equipment and materials, will be limited to the disturbed area of the previously developed lot or residential site with minimal ground surface disturbance to restore/connect to existing utilities. The property record and site inspection report with photos are included in Attachment A, and a map of the project location is included in Attachment B.

Proposed Action 4: MHU Replacement and Elevation – Proposed activities involve the replacement and elevation/structural reinforcement of an existing manufactured home on a previously disturbed parcel. The home was constructed (insert year built and source). The MHU will be demolished/removed and a new MHU installed in the same location, within the disturbed area associated with the damaged structure. The new MHU will be elevated and/or installed with appropriate structural reinforcement, as required by NFIP and program guidelines. All activities, including staging of equipment and materials, will be limited to the disturbed area of the previously developed lot or residential site with minimal ground surface disturbance to install an elevated foundation and restore/connect to existing utilities. The property record and site inspection report with photos are included in Attachment A, and a map of the project location is included in Attachment B.

Proposed Action 5: Stick-Built Reconstruction – Proposed activities involve the reconstruction of an existing stick-built, single-family structure on a previously disturbed parcel. The home was constructed (insert year built and source). The damaged structure will be demolished, and a new structure will be constructed in the same location, within the disturbed area of the parcel associated with the damaged structure. All activities, including staging of equipment and materials, will be limited to the disturbed area of the previously developed lot or residential site with minimal ground surface disturbance to restore/connect to existing utilities. The property record and site inspection report with photos are included in Attachment A, and a map of the project location is included in Attachment B.

Proposed Action 6: Stick-Built Reconstruction and Elevation — Proposed activities involve the reconstruction and elevation of an existing stick-built, single-family structure on a previously disturbed parcel. The home was constructed (insert year built and source). The damaged structure will be demolished, and a new elevated structure will be constructed in the same location, within the disturbed area of the parcel associated with the damaged structure. The structure will be elevated during reconstruction in accordance with NFIP and program guidelines. All activities, including staging of equipment and materials, will be limited to the disturbed area of the previously developed lot or residential site with minimal ground surface disturbance to install an elevated foundation and restore/connect to existing utilities. The property record and site inspection report with photos are included in Attachment A, and a map of the project location is included in Attachment B.

Proposed Action 7: Acquisition/Buyout – Proposed activities involve the acquisition/buyout of a damaged single-family property within the 100-year floodplain. The home was constructed (insert year built and source). Once acquired and once all utilities have been secured, the damaged structure(s) will be demolished, and the site will be cleared of all debris. A restrictive covenant preventing future redevelopment, will be placed on the property, converting it to green space in perpetuity. All activities, including staging of equipment, will be limited to the disturbed area of the previously developed lot or residential site with minimal ground surface disturbance to remove the existing foundation and utilities. The property record and site inspection report with photos are included in Attachment A, and a map of the project location is included in Attachment B.



SITE-SPECIFIC ENVIRONMENTAL CERTIFICATION

Environmental Finding:	
☐ The proposed activity conditionally complies with environmental	requirements for funding.
The proposed activity does not comply with environmental requi (state topic(s) that makes it ineligible).	rements for funding due to
*If the scope of the project changes, a re-evaluation of environmental find	dings is required per 24 CFR 58.47.
Environmental Review Preparer:	
Signature:	Date:
First Last, Environmental Specialist, HORNE LLP	
Environmental Review QC:	
Signature:	Date:
Erich Ortlieb, Environmental Specialist, HORNE LLP	
SOI-Qualified Reviewer:	
Signature:	Date:
Lauren Poche, Architectural Historian/Archaeologist, HORNE LLP	
Responsible Entity's Certifying Officer:	
Certifying Officer Signature:	Date:
Eric Fosmire, Legal Director, South Carolina Disaster Recovery Office	

A

SITE-SPECIFIC MITIGATION MEASURES

The following Site-Specific Project Conditions and General Environmental Mitigation Measures shall be incorporated into the project scope and complied with for the project:

PROJECT CONDITIONS

- 1. None. See general mitigation measures below.
- 2. The field inspector noted that the septic system onsite is faulty. Any potential concerns or issues associated with the faulty septic system must be addressed as part of the project scope, in bringing the property up to current minimum property standards in accordance with HUD's HQS guidelines. Additionally, the inspector noted environmental housekeeping concerns (used appliances, non-leaking 55-gallon drums/containers, portable propane tank), that do not appear to pose a threat to the health and safety of the residents. Any handling or disposal of these items, if necessary to complete construction activities, must be performed in accordance with state and local requirements and in a manner that prevents potential site contamination.
- In addition to implementing the best management practices below to avoid potential wetland impacts, the
 reconstructed structure must be reconstructed in the same location on the property and should not be shifted
 closer to the wetland areas of the property.
- 4. The project site is located in the XYZ National Historic District; therefore, all reconstruction activities must adhere to the building plans, in design and materials, as shown in the approved plans to maintain compliance with the Certificate of Appropriateness.
- The project site is in a Coastal Zone and involves major rehabilitation (cost of repair exceeds 66.6% of the structure's value), replacement or reconstruction. A permit or formal written approval must be obtained from SCDHEC OCRM prior to the start of project activities.
- 6. The structure is positive for lead-based paint or lead hazards and must comply with regulatory requirements outlined below. Additionally, post-renovation lead-specific cleaning and a Clearance Report documenting that the hazard has been appropriately mitigated, are required.

GENERAL MITIGATION MEASURES

- All changes to the scope of work of a proposed activity, must be revised and resubmitted for reevaluation under NEPA (24 CFR 58.47).
- 2. Acquire all required federal, state and local permits prior to commencement of construction and comply with all permit conditions.
- Use of energy-efficient doors, water heaters and HVAC units, as well as the incorporation of weatherization measures to the extent practicable.

HISTORIC PRESERVATION

- 4. Ensure that the work does not diminish the historic integrity of any local historic district or historic property.
- 5. If archaeological materials are encountered during execution of the project activity, the procedures codified at 36 CFR 800.13(b) will apply. Archaeological materials consist of any items, fifty years old or older, which were made or used by man. These items include, but are not limited to, stone projectile points (arrow heads), ceramic shards, bricks, worked wood, bone and stone, metal and glass objects, and human skeletal materials. The contractor or applicant receiving federal assistance should contact SHPO immediately if any are uncovered.

FLOODPLAIN MANAGEMENT AND FLOOD INSURANCE

6. All proposed reconstruction, manufactured housing replacement, substantial improvements, and elevation activities in the 100-year floodplain must adhere to the minimum standard of Base Flood Elevation plus 2 feet or the local floodplain requirements, whichever is more restrictive.

A

All residences in, or partially in, the 100-year floodplain shown on the current effective FEMA Flood Insurance
Rate Map must be covered by flood insurance and the flood insurance must be maintained per program
guidelines.

8. Applications approved to build within the "Coastal High Hazard" areas ("V" or "VE" Zones shown on the current effective FEMA Flood Insurance Rate Map) must adhere to construction standards, methods, and techniques requiring a registered professional engineer to either develop, review, or approve, per the associated location, specific Applicant elevation plans that demonstrate the design meets the current standards for V zones in FEMA regulation 44 CFR 60.3(e) as required by HUD Regulation 24 CFR 55.1(c)(3).

WETLANDS / WATER QUALITY

- Implement and maintain erosion and sedimentation control measures sufficient to prevent deposition of sediment and eroded soil in onsite and offsite wetlands and waters. This includes buffering and filtering runoff water and using BMPs to control nonpoint source runoff.
- 10. Soil compaction will be minimized by controlling project activities in vegetated areas, including lawns.
- 11. Protect existing drain inlets from debris, soil and sedimentation.
- Protect stream, wetlands, woods and other natural areas from any unnecessary construction activities or disturbance.

NOISE

- 13. Outfit all heavy equipment with operating mufflers.
- 14. Comply with the applicable local noise ordinance.

AIR QUALITY

- 15. Utilize alternatively fueled equipment when possible.
- 16. Utilize emission controls applicable to the equipment.
- 17. Reduce idling time on construction equipment.
- 18. Minimize dust emissions through good operating practices.
- 19. Retrofit, repower, or replace older and more polluting diesel construction equipment in order to satisfy clean air construction requirements, as necessary.
- 20. Require an asbestos survey and project license as may be required prior to any demolition activities such as deconstruction of a building or removal of structures in the right-of-way of a road project.

HAZARDOUS MATERIALS

- 21. Except where exempted, all activities must comply with applicable federal, state, and local laws and regulations regarding asbestos, including but not limited to the following:
 - Regulation 61-86.1, Standards of Performance for Asbestos Projects,
 - Occupational Safety and Health Administration (OSHA) Asbestos Standard,
 - 1926.1101 and National Emissions Standards for Hazardous Air Pollutants (NESHAPs) Asbestos.
 - Applicant must comply with all laws and regulations concerning the proper handling, removal and
 disposal of hazardous materials (e.g. asbestos, lead-based paint) or household waste (e.g., construction
 and demolition debris, pesticides/herbicides, white goods).
- 22. All activities must comply with applicable federal, state, and local laws and regulations regarding lead-based paint, including but not limited to:
 - EPA's Repair, Renovation, and Painting (RRP) Rule (40 CFR 745.80(e));
 - HUD's lead-based paint regulations in 24 CFR 35(a)(b)(h)(j)(r);
 - HUD's "Guidelines for the Evaluation and Control of Lead-Based Paint Hazards in Housing".



 Project rehabilitation and new construction shall apply appropriate materials and construction techniques to prevent radon gas contamination (https://www.epa.gov/radon/radon-resources-builders-and-contractors).

- Upon completion all rehabilitated residential dwellings must be free of mold attributable to the disaster event.
- 25. Comply with all laws, regulations, and industry standards applicable to aboveground and underground storage tanks.
- 26. Storage tanks installed below the base flood elevation must be watertight and must be anchored to resist floatation and lateral movement during a storm surge or other flood.

COASTAL ZONE

27. Septic tank repair or replacement in a coastal zone will be situated as safe distance from the shoreline to ensure proper drainage and filtering of tank effluents before they reach the water's edge with special attention given in identified erosion areas.

NATIONAL WILD AND SCENIC RIVERS

28. Contractors are required to "take care to avoid or mitigate adverse effects on the rivers identified in the Nationwide Inventory" when present in the vicinity of construction activities.



Site-Specific Review Checklist

1. Airport Hazards (24 CFR Part 51 Subpart D)
Is the proposed project site located in one of the counties where airport hazards were eliminated at the Tier I level (Chesterfield, Darlington, Dillon, Georgetown, Marlboro, Marion)?
Yes. Airport Hazards Analysis Complete.
No. The proposed project site located in a county where airport hazards exist (Florence, Horry). See Airport Map in Attachment B. Is the proposed project site located within 2,500' of a civil airport of 15,000' of a military airfield?
No. Airport Hazards Analysis Complete.
Yes. Is the proposed project site located in a Runway Protection Zone/Clear Zone (RPZ/CZ) or Accident Potential Zone (APZ)?
No. Airport Hazards Analysis Complete.
Yes. Does the project involve new construction, substantial rehabilitation, acquisition of undeveloped land, or activities that would significantly prolong the physical or economic life of the existing structure?
Yes. THE PROPOSED PROJECT CANNOT PROCEED.
No. Project activities are limited to minor rehabilitation or buyout for conversion to greenspace. Complete Sections I and II below.
I. Runway Protection Zone/Clear Zone (RPZ/CZ)
Proposed project site is NOT in an RPZ/CZ. RPZ/CZ Review Complete. Proceed to Section II.
Project site is located in an RPZ/CZ. Is the project part of clear zone acquisition program?
Yes. THE PROPOSED PROJECT CANNOT PROCEED.
No. Applicant has been informed of the potential hazards from airplane accidents as well as the potential for the property to be purchased as part of a future airport expansion project. See Airport Hazards Notification Letter (Attachment C). Airport Hazards Analysis Complete upon completion of RPZ/CZ & APZ review.
II. Accident Potential Zone (APZ)
Proposed project site is NOT in an APZ. APZ Review Complete.
Project site is located in an APZ. Is the proposed project consistent with Department of Defense (DOD) Land Use Compatibility Guidelines?
No. THE PROPOSED PROJECT CANNOT PROCEED.
Yes. See documentation of consistency with DOD guidelines in Attachment C. Airport Hazards Analysis Complete upon completion of RPZ/CZ & APZ review.
OTHER: (explain finding)



2. Coastal Barrier Resources (Coastal Barrier Resources Act, as amended	by the Coastal Barrier Improvement Act of 1990 [16 USC 3501])
[[on-coastal county where potential coastal barrier impacts were , Darlington, Dillon, Florence, Marlboro, Marion)?
Yes. Coastal Barriers Analysis Comple	ete.
No. The proposed project site located See Coastal Barriers Map in Attachment B	in a county where coastal barrier resources exist (Georgetown, Horry). b. Is the project located in a CBRS Unit?
Yes. Project is not allowed within No. Coastal Barriers Analysis Co	n a CBRS Unit. THE PROPOSED PROJECT CANNOT PROCEED. mplete.
OTHER: (explain finding)	
3. Floodplain Management and Floo (EO 11988, 24 CFR 55, 24 CFR 58.6, Flood Di 1994 [42 USC 4001-4128 and 42 USC 5154a]	saster Protection Act of 1973 and National Flood Insurance Reform Act of
FIRM Panel:	Effective Date:
Preliminary FIRM Panel:	Issue Date:
or Preliminary FIRM (if applicable)? See FI	4A designated 100-year floodplain (Zones "A" or "V") on the FEMA FIRM oodplain Map(s) in Attachment B.
No. Floodplain Analysis Complete.	a a FEMA decignated FLOODWAY?
Yes. Is the proposed project located in Yes. Is the project acquisition / b	
No. PROPOSED PROJECT CA	
Yes. Project site will be clea placed on the property converti	red of all structures/development, and a restrictive covenant will be ing it to greenspace in perpetuity in accordance with 24 CFR §55.12(c)(3) Part 55. Floodplain Analysis Complete.
No. Is the project site located in Flood Program?	a community that is participating and in good standing with the National
■ No. PROPOSED PROJECT CA	ANNOT PROCEED.
and is included within the Tier I defined at 24 CFR 55.2(b)(10), a minimum of two feet above the the 100-year floodplain shown	Decision Making Process for Floodplains was completed for the county ERR. As outlined in the 8-Step, all substantially damaged structures, as and reconstructed structures in the floodplain will be elevated to a base flood elevation. All participants in the program whose property is in on the effective Flood Insurance Rate Map (FIRM) or Preliminary FIRM as fired to carry flood insurance on the subject structure in perpetuity.
Additional requirements apply t Zones). Is the project site locate	to projects located in a Coastal High Hazard / Wave Action Zone ("V" ed in a "V" zone?
No. Project must comp Measures. Floodplain Ana	oly with requirements outlined above. See Site-Specific Mitigation lysis Complete.
construction standards, me	requirements outlined above, the project must adhere to the ethods and techniques outlined in 24 CFR Part 55.1(c)(3)(i) and (ii). See easures. Floodplain Analysis Complete.
OTHER: (state finding)	



Case ID

 4. Clean Air (Clean Air Act, as amended, Section 176(c) & (d); 40 CFR Parts 6, 51, 93) ✓ Compliance achieved at the Tier I Broad Review level.
5. Coastal Zone Management (Coastal Zone Management Act, Sections 307 (c), (d))
Is the proposed project site located in a county that is <u>not</u> part of South Carolina's Coastal Zone Management Program (SCCZMP) for which potential impacts were eliminated at the Tier I level (Chesterfield, Darlington, Dillor Florence, Marlboro, Marion)? See Coastal Zone Map in Attachment B.
Yes. Coastal Zone Analysis Complete.
No. The project is located in South Carolina's Coastal Zone Management Area. Is the project located in the vicinity of any one of the critical areas as defined in Section 3(J) of the South Carolina Coastal Management Act of 1977 which consist of: coastal waters, tide-lands, beaches and primary ocean-front sand dunes?
No. Coastal Zone Analysis Complete.
Yes. Does this project include expansion or addition to an existing structure, major rebuilding (rehabilitation of a habitable structure determined to be damaged 66.66% or more, pursuant to R.30-14(D)(3)(a) and (b)), replacement, or reconstruction activities?
No. Proposed project is minor rehabilitation (less than 66.66% damaged). Coastal Zone Analysis Complete.
Yes. Project includes expansion or addition to an existing structure, major rebuilding, replacement reconstruction, MHU replacement and/or elevation within previously disturbed parcel; or proper acquisition / buyout; and is therefore, subject to review by South Carolina Department of Health and Environmental Control, Office of Ocean and Coastal Resource Management (SCDHEC OCRM). Project must receive approval or permits as required and must comply with all permit requirements. See Site-Specific Mitigation Measures. Coastal Zone Analysis Complete.
OTHER: (state finding)
6. Contamination and Toxic Substances (24 CFR Part 50.3(i) & 58.5(i)(2))
COMPLETE SUBSECTIONS I-V.
I. Site Inspection Findings
Are there any recognized environmental conditions (REC), such as obvious signs of hazardous, toxic, or radioactive materials or substances as observed on the site from the public right of way during the site visit that could
adversely impact the proposed site where the specified REC could potentially affect the health and safety of occupants or conflict with the intended utilization of the property?
adversely impact the proposed site where the specified REC could potentially affect the health and safety of
adversely impact the proposed site where the specified REC could potentially affect the health and safety of occupants or conflict with the intended utilization of the property?
adversely impact the proposed site where the specified REC could potentially affect the health and safety of occupants or conflict with the intended utilization of the property? No. On-Site Analysis Complete. Proceed to Section II. Yes. Site inspection observations are included in the Environmental Questionnaire. Can the potentially
adversely impact the proposed site where the specified REC could potentially affect the health and safety of occupants or conflict with the intended utilization of the property? No. On-Site Analysis Complete. Proceed to Section II. Yes. Site inspection observations are included in the Environmental Questionnaire. Can the potentially hazardous conditions be resolved through mitigation?

II. Regulatory Agency Records Review Findings
Is the subject property within the specified search radius of any facilities or sites of concern where toxic, hazardous, or radioactive substances, are known or suspected to be present? See Hazardous Facilities Map in Attachment B.
No. Regulatory Records Analysis Complete. Proceed to Section III.
Yes. There are facilities or sites of concern within their respective search radii. See Hazardous Facilities review table and supporting documentation in Attachment C. Do any of these sites/facilities pose a threat to the health and safety of project occupants or conflict with the intended use of the property?
No. As described in the Hazardous Facilities review table, based upon further investigation (including additional records reviews, correspondence with the regulatory oversight agency), proximity, topography, mechanisms for exposure, regulatory status ("No Further Action" (NFA), closed, inactive), or other documentation of the status and extent of hazardous conditions, the hazardous sites and facilities of concern are not suspected of adversely impacting the proposed project site. As such, the toxic substances or contaminants associated with these facilities are not likely to be present on the subject property at harmful levels that would pose a threat to the health or safety of the site occupants or conflict with the intended use of the property. Regulatory Records Analysis Complete. Proceed to Section III.
Yes. Can the hazardous environmental conditions be mitigated to prevent the hazard from affecting the health and safety of project occupants?
No. PROPOSED PROJECT CANNOT PROCEED.
Yes. Project must comply with the requirements outlined in the Site-Specific Mitigation Measures. Regulatory Records Analysis Complete. Proceed to Section III.
OTHER: (explain finding)
III. Lead Based Paint
Structure Date of Construction:
Was the structure built after January 1, 1978?
Yes. Lead-Based Paint Analysis Complete. Proceed to Section IV.
No. Is the proposed project rehabilitation?
No. Reconstruction, replacement, or acquisition / buyout are exempt from lead-based paint testing and mitigation requirements. Lead-Based Paint Analysis Complete. Proceed to Section IV.
Yes. See Lead-Based Paint Risk Assessment in Attachment C. Was the structure positive for lead-based paint or lead hazards?
No. Lead-Based Paint Analysis Complete. Proceed to Section IV.
Yes. Project must comply with the requirements outlined in the Site-Specific Mitigation Measures. Lead-Based Paint Analysis Complete. Proceed to Section IV.
IV. Asbestos
Was the structure built after January 1, 1982?
Yes. Asbestos Analysis Complete. Proceed to Section V.
No. Asbestos Report to be included in Attachment C, if performed. Did the structure test positive for asbestos or is asbestos presumed to be present?
No. Asbestos Analysis Complete. Proceed to Section V.
Yes. Project must comply with the requirements outlined in the Site-Specific Mitigation Measures. Asbestos Analysis Complete. Proceed to Section V.

Case ID	Address, City, State, Zi
V. Mold	
Is the proposed project rehabilitation?	
$\ \ \ \ \ \ \ \ \ \ \ \ \ \ \ \ \ \ \ $	n, or replacement. Mold Analysis Complete.
Yes. Project must comply with the requirements outlined in the Analysis Complete.	e Site-Specific Mitigation Measures. Mold
Contamination and Toxic Substances Analysis is complete only completed.	when ALL subsections (I-V), have been
7. Endangered Species	
(Endangered Species Act of 1973, particularly section 7; 50 CFR Part 4	02)
Compliance achieved at the Tier Broad Review level.	
8. Explosive and Flammable Hazards (24 CFR Part 51 Subpart C)	
Does the proposed project involve reconstruction, rehabilitation, disaster, where the number of dwelling units is not increased and the pre-existing footprint, or acquisition / buyout?	
Yes. The acceptable separation distance (ASD) standards in 24 Complete.	CFR Part 51C do not apply. AST Analysis
No. The project involves relocation of an MHU on the same pr property. See AST Map in Attachment B. Are there above ground s combustible substances within one (1) mile of the project activity?	torage tanks (ASTs) that contain explosive or
No. There are no ASTs within one (1) mile of the propose	d project site. AST Analysis Complete.
Yes. Is the structure less than the acceptable separation of qualifies as a "hazard" as defined in 24 CFR 51.201?	distance (ASD) from a stationary AST that
No. AST Analysis Complete.	
Yes. Will the hazard be sufficiently mitigated throug made), as determined by a licensed engineer?	h a planned or existing barrier (natural or man-
No. PROPOSED PROJECT CANNOT PROCEED.	
Yes. See mitigation documentation and corresp C. AST Analysis Complete .	oondence from a licensed engineer in Attachment
OTHER: (explain finding)	
9. Farmland Protection (Farmland Protection Policy Act of 1981, particularly sections 1504(b)	and 1541 · 7 CER Part 658)
Compliance achieved at the Tier I Broad Review level.	and to tay / or it ture door



10. Historic Preservation (National Historic Preservation Act of 1966, particularly sections 106 and 110; 36 CFR Part 800)
COMPLETE SUBSECTIONS I-II.
I. Above Ground Resources
Programmatic Agreement Review - Does the project consist solely of activities listed in the Programmatic Agreement (PA), Appendix B Allowances?
Yes. The proposed scope of work conforms to the following allowances for above ground resources.
Appendix B, Tier 1 Allowance(s):
Appendix B, Tier 2 Allowance(s):
Applied by:
Does the Undertaking involve a National Historic Landmark?
No. Review for Above Ground Resources is complete. Proceed to Section II.
Yes. Documentation of notification and information provided to the Southeast Region's National Park Service National Historic Landmark Manager, SHPO and the participating tribes, is included in Attachment D. Review for Above Ground Resources is complete. Proceed to Section II.
No. The proposed scope of work for above ground resources does not meet the allowances listed in Appendix B of the PA. Consultation is necessary, proceed below.
Standard Project Review – SHPO/Tribal Consultation
No above ground Section 106-defined historic properties or NRHP-listed, NRHP-eligible or local historic districts are in the Area of Potential Effects.
☐ No Historic Properties Affected Determination. See SHPO concurrence in Attachment D. Above Ground Review Concluded. Proceed to Section II.
Individual historic properties or historic districts are located within the Area of Potential Effect.
☐ No Adverse Effect Determination (See SHPO concurrence in Attachment D)
Are project conditions required?
No. Above Ground Review Concluded. Proceed to Section II.
Yes. See Site Specific Mitigation Measures. Above Ground Review Concluded. Proceed to Section II.
Adverse Effect Determination (SHPO concurrence on file)
Mitigation not possible. PROPOSED PROJECT CANNOT PROCEED
Adverse effect resolved. Resolution Method:
☐ Using measure(s) listed in PA (See SHPO concurrence in Attachment D).
Separate MOA on file (See Attachment D).
Are project conditions required?
No. Above Ground Review Concluded. Proceed to Section II.
Yes. See Site Specific Mitigation Measures. Above Ground Review Concluded. Proceed to Section II.
OTHER: (explain finding)



Case	

Address, City, State, Zip

450,10	riddiess, city, state, zi
II. Archaeological Resources	
Programmatic Agreement Review - Does the project consist solely of activities listed Agreement (PA), Appendix B Allowances?	in the Programmatic
Yes. The proposed scope of work conforms to the following allowances for Below Ground Review Concluded.	below ground resources.
Appendix B, Tier 1 Allowance(s):	
Appendix B, Tier 2 Allowance(s):	
Applied by:	
No. The proposed scope of work for below ground resources does not mee Appendix B of the PA. Consultation is necessary, proceed below.	t the allowances listed in
Standard Project Review – SHPO/Tribal Consultation Performed	
No known below ground resources are in the Area of Potential Effects.	
□ No Historic Properties Affected Determination (SHPO concurrence in A Review Concluded.	Attachment D) Below Ground
Potential below ground resources are located within the Area of Potential I	Effect.
No Adverse Effect Determination (SHPO concurrence in Attachment D)
Are project conditions required?	
No, Below Ground Review Concluded.	
Yes. See Site Specific Mitigation Measures. Below Ground Review	v Concluded.
Adverse Effect Determination (SHPO concurrence in Attachment D)	
☐ Mitigation not possible. PROPOSED PROJECT CANNOT PROCEED	
Adverse effect resolved. Resolution method:	
Using measure(s) listed in PA (SHPO concurrence in Attachm	nent D).
Separate MOA on file (See Attachment D).	
Are project conditions required?	
No. Below Ground Review Concluded.	
Yes. See Site Specific Mitigation Measures. Below Grou	and Review Concluded.
OTHER: (explain finding)	
Historic Preservation Analysis is complete only when BOTH Subsections (I-II), have	e been completed.



Case ID Address, City, State, Zip 11. Noise Abatement and Control (Noise Control Act of 1972, as amended by the Quiet Communities Act of 1978; 24 CFR Part 51 Subpart B) Compliance achieved at the Tier I Broad Review level. 12. Sole Source Aquifers (Safe Drinking Water Act of 1974, as amended, particularly section 1424(e); 40 CFR Part 149) Compliance achieved at the Tier I Broad Review level. 13. Wetland Protection (Executive Order 11990 (particularly sections 2 and 5), and Clean Water Act Compliance (33 CFR 320-330)) Does the proposed project involve new construction (as defined in Executive Order 11990), expansion of a building's footprint, or ground disturbance? No. Wetland Analysis Complete. Yes. Are there protected wetlands (per NWI, and verified by site reconnaissance or the presence of wetland indicators, or through an Approved Jurisdictional Determination (AJD) from the Corps) or waterbodies present on or adjacent to the proposed project site? See Wetland Map in Attachment B and AJD in Attachment D, if applicable. No. Wetland Analysis Complete. Yes. Will project activities adversely impact wetlands/water bodies? No. Mitigation measures will be incorporated into project activities to ensure that wetlands/water bodies are not adversely impacted by construction activities. See Site Specific Mitigation Measures. Wetland Analysis Complete. Yes. Is the proposed project acquisition/buyout (property to be demolished and cleared, and converted to greenspace in perpetuity through a restrictive covenant preventing future redevelopment) and therefore, exempt from 8-Step Decision Making Process per 24 CFR §55.12? Yes. Wetland Analysis Complete. No. Is the 8-Step Decision Making Process for Wetlands complete? No. PROPOSED PROJECT CANNOT PROCEED.

Yes. Activity complies with EO 11990 and the Clean Water Act. See attached 8-Step Process documentation. Project must obtain required permits and incorporate mitigation measures to minimize adverse impacts from construction activities. See Site Specific Mitigation Measures.

	OTHER: (explain finding	
11	Wild and Coopie Divore	

(Wild and Scenic Rivers Act of 1968, particularly section 7(b) and (c))

Wetland Analysis Complete.

Compliance achieved at the Tier I Broad Review level.



15. Environmental Justice (Executive Order 12898)	
Were any adverse environmental impacts identified during the proposed project's envir	ronmental review?
No. Environmental Justice Analysis Complete.	
Yes. Based on program criteria, any adverse impacts are presumed to be disproport income and/or minority populations. Can the impact(s) be mitigated to the extent that adverse?	
No. PROPOSED PROJECT CANNOT PROCEED.	
Yes. See Site Specific Mitigation Measures. Environmental Justice Analysis Co.	mplete.
OTHER: (explain finding)	

